
1H 52.07 82 967

ANNUAL REPORT... Town of Ashland

New Hampshire



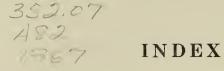
Dates To Remember

January 1 Fiscal Year Begins March 5 Meeting - Supervisors of Checklist 7:00 - 9:00 P.M. At Town Office March 9 Meeting - Supervisors of Checklist 7:00 - 9:00 P.M. At Town Office March 11 Meeting - Supervisors of Checklist 7:00 - 9:00 P.M. At Town Office March 12 ANNUAL TOWN MEETING & PRESIDENTIAL PRIMARY March 31 Motor Vehicle Registration expires April 1 All property both real and personal, assessed to owner this date. April 15 Last day to file inventory to be eligible to make claim to abatement. RSA 77:14 Last day for veterans to file for tax exemptions. Last day for veterans to pay in full real and personal taxes to be eligible for exemptions. May 1 Dog tax due. Licenses available from Town Clerk. Bicycle plates due. Licenses available at Town Office from Chief of Police. July 21 - 27 Centennial 1868 - 1968 September 3 Meeting - Supervisors of Checklist 7:00 - 9:00 P.M. At Town Office September 7 Meeting - Supervisors of Checklist 7:00 - 9:00 P.M. At Town Office September 9 Meeting - Supervisors of Checklist 7:00 - 9:00 P.M. At Town Office September 10 PRIMARY ELECTION October 29 Meeting - Supervisors of Checklist 7:00 - 9:00 P.M. At Town Office November 4 Meeting - Supervisors of Checklist 7:00 - 9:00 P.M. At Town Office November 5 **BIENNIAL ELECTION** December 1 Unpaid real and personal taxes commence drawing interest at 6% after this date. December 31 Fiscal Year Closes SELECTMEN'S MEETING: Tuesday evenings at 7:00 P.M. at Town Office.

Annual Report of the Officers of the TOWN OF ASHLAND

Bring This Report to Town Meeting With You!

For the Fiscal Year Ending December 31



	0
Selectmen's Letter	3
Highlights 1967	5
Town Officials and Boards	6
Minutes of 1967 Town Meeting	8
Town Warrant	12
Budget for 1968	$\overline{15}$
Where Your Tax Dollar Goes	19
Statement of Appropriations & Taxes Assessed	$\frac{10}{20}$
Summery of Inventory	$\frac{20}{22}$
Summary of Inventory Welcome from Ashland Centennial Committee	23
Demonte of Contemnial Committee	
Report of Centennial Committee	24
"Ashland's First Hundred"	26
State Tax Audit	27
Payroll Record 1967	40
Detailed Statement of Appropriations	
& Expenditures	50
Electric Department	58
Water Department	60
Town Deeds List	61
Tax Collector's Report	62
Town Boundary Lines	76
Down Doundary Lines	
Permits & Licenses	78
Library Report	79
Report of District Nurses	82
Overseer of Public Welfare	83
Municipal Court	84
Police Department Report	86
Auxiliary Police Report	88
Civil Defense	89
Planning Board	90
Recreation	92
Report of Tree Planting Committee	93
Report of Forest Fire Warden	95
Detailed Inventory	97
Detailed Inventory	
Vital Statistics	137
SCHOOL REPORT	143
School District Officers	144
Minutes of School Meeting, 1967	145
School District Warrant	149
School Budget	151
State Audit of School District	154
Report of Superintendent	171
Union #2 Budget	176
Report of Principal	178
Report of Principal Supervisory Union #2 Calendar	180
Enrollment	181
Congue Roport	
Census Report	182
Teaching Staff High School Graduates, 1967	183
High School Graduates, 1967	184

Selectmen's Letter

1967

Dear Citizens of Ashland:

As this is our Centennial Year, we shall call this our "Centennial Report".

In 1868 Ashland, through an act of Legislature, was incorporated as a township. It was and is the smallest township in Grafton County, consisting of 3853 acres. It was named "Ashland" in honor of the home of Henry Clay. The separation from Holderness included a portion of Little Squam Lake, the Squam River and bordered on the westerly by the Pemigewasset River. A prominent ridge extends north and south across the town and is known as Church Hill.

The town is celebrating the hundredth year of the incorporation of Ashland as a township, but it is interesting to note the earliest settlement was in 1763 by a William Piper.

The dreams and hopes our forefathers had in the progress and growth of the town were fulfilled until disaster struck in 1934 and the "big fire" took its toll on the prosperous little town. The loss of the "Etna" hotel was a sorry blow to the economic structure of Ashland and, dealt a death knell that has rung for thirty-odd years. But, where there exists one trend, there must be another and so it is that Ashland, we believe, is on the reverse cycle. With Interstate 93, comes a rising influence. Growth is already evident in the northwest and soon it will extend and reach to all points of the township. For better or for worse, Ashland is being promoted by businesses and private individuals in search of expansion areas and country living with accessible city connections. Progress and growth are on the march in Ashland once again.

Homage is paid: To the first Board of Selectmen and all succeeding Boards in the last hundred years.....

To ... the men who recognized the need of owning the water works and labored to that successful end.

To . . . the men who endeavored and succeeded in procuring the electric light system for the town.

To...the men who started the playground area, now known as the "Beach Booster Association".

To...our volunteer fire department, who through the years have faithfully discharged their duty with unstinting devotion.

To...our police department for maintaining peace and order to our existence.

AND to the citizens, the unsung patriots, for their staunch support of their town!

Ashland is a very small town

But breeds men of strong wills

It has a rugged terrain

And lies nestled in the hills.

Your Board of Selectmen:

Norman C. Weden Carl E. Crowley Edward N. Doggett

1967 Highlights

New sidewalk 'Bombardier' tractor purchased \$5,091.10

- New Graphotype machine (makes the plates for the addressograph machine)
- Ashland War Memorials cleaned and polished a gift from Mrs. L. W. Glidden
- Main Street parking areas outlined and painted
- Dead tree removal program continued
- Tree planting appropriation in conjunction with local tree committee \$300.00
- Fire Station and Town Office/Garage buildings painted
- All town boundary posts located, marked and permanent record made for office use
- New street lights replacing old models program continued
- 1966 Town Report received FIRST PLACE honors in Class 111 reports contest
- N. H. Public Utilities control over the electric and water departments revoked by act of Legislature 1967
- 1967 tax rate increased \$4.00 per M over previous years
- Squam Lake frontage and Squam River frontage re-assessed
- Final sewerage plans completed and approved by State and Federal Agencies
- A town emblem was designed by James Rollins (appears on cover of 1967 report)
- Centennial commemorative plate placed on sale in December (appears on back cover)

Town Officials and Boards

Selectmen	Term Expires
Carl E. Crowley Norman C. Weden Edward N. Doggett	1968 1969 1970
Moderator	
Thomas Pryor (deceased) William Deachman (appointed)	1968
Town Clerk	
Marion K. Merrill	1968
Town Treasurer	
Homer N. Young	1968
Tax Collector	
Marie D. Young	1968
Town Trustees	
Hiram Gingra s James C. Hinds Lawson W. Glidden, Sr.	1968 1969 1970
Library Trustees	
Phyllis W. Small Margaret P. Whitcomb Pauline L. Packard	1968 1969 1970
Budget Committee	
George A. Ober, Jr. Thomas Heinz James E. Sargent Margaret P. Whitcomb Donald Knowlton Raymond Knowlton Ruth Morrison Daniel Preece Kenneth Forbes John C. Hughes Willard Hiltz (appointed)	1968 1968 1968 1969 1969 1969 1969 1969
Fire Wards	
Donald Knowlton Raymond May, Jr. James E. Sargent	1968 1968 1968

Supervisors of the Checklist	
Hiram Gingras Florence Ackerman Marie D. Young	$1968 \\ 1970 \\ 1972$
Overseer of the Poor	
Nancy B. Straw	1968
Chief of Police	
Deane C. Bavis	1968
Highway Foreman	
Walter J. Boynton	1968
APPOINTED OFFICIALS	
Municipal Court Judge	
Hiram Gingras May 1968	
Fire Chief	
Homer N. Young	

Superintendent of the Electric Department Elmer L. Marsh

Superintendent of the Water Department

Charlie M. Flanders

Planning Board

Seven-member board appointed for 5-year term

John R. Smith	April 1969
James Rollins	April 1971
Jesse Bartlett	April 1971
Raymond May, Sr.	April 1971
Ronald Abear	April 1971
Raymond Greene	April 1971
Norman C. Weden, Selectman	ex-officio

Recreation Committee

Five-member board appointed for	3-year	term
Laurent Ruell	April	
James Sargent	April	1969
Neale Bavis	April	1969
Harold Baker	April	1969
Florence Sanborn	April	

Minutes of Town Meeting

March 14, 1967

The meeting was called to order and the warrant read by the moderator, Thomas Pryor, at 9:00 A.M. The motion was made and seconded that the polls remain open from 9:00 A.M. to 6:00 P.M. and that the articles of the warrant be taken up at 1:30 P.M. So voted. The total number of ballots counted and approved for this meeting was 832. Total ballots cast 426.

Article I

To choose all necessary officers for the ensuing year. Elected by ballot were: Selectman for Three Years - Edward N. Doggett; Town Treasurer - Homer N. Young; Town Clerk - Marion K. Merrill; Budget Committee for Three Years -Kenneth Forbes and John C. Hughes; Budget Committee for One Year, George A. Ober, Jr., Library Trustee for Three Years - Pauline L. Packard; Town Trustee for Three Years -Lawson E. Glidden; Fire Wards for One Year - Donald Knowlton, Raymond May, Jr., James Sargent; Tax Collector - Marie D. Young; Overseer of the Poor - Nancy B. Straw; Road Agent - Walter Boynton; Chief of Police - Deane C. Bavis.

Article II

To see if the Town will approve and adopt the special recommendations of the Budget Committee and vote to raise and appropriate the various sums contained in the report and located in the budget.

1.	Town Officers Salaries	\$ 3,800.00	\$
2.	Town Officers Expenses	5,475.00	
3.	Election & Registration Expenses	382.00	
4.	Municipal & Dist. Court Expenses	500.00	
5.	Expenses Town Hall & Other Town Bldgs.	3,535.00	
6.	Employees Retirement & Social Security	1,425.00	
7.	Police Department	7,925.00	
8.	Fire Department	8,376.00	
9.	Moth Exterm., Blister Rust, Care of Trees	600.00	
10.	Insurance	4,220.00	
11.	Planning & Zoning	400.00	
12.	Forest Fires	300.00	
13.	Damages & Legal Expenses	400.00	
14.	Civil Defense	400.00	
15.	Health Dept., Incl. Hospitals	3,727.00	

16.	Vital Statistics	100.00	
17.	Town Dump and Garbage Removal	880.00	
18.	Highway Maintenance - Winter	$16,\!275.00$	1,000.00
19.	Street Lighting	4,126.00	
20.		3,000.00	
21.	Libraries	2,300.00	
22.	Town Poor	500.00	
23.	Old Age Assistance	13,000.00	
24.	Memorial Day & Vets. Associations	250.00	
25.	Centennial	400.00	
26.	Parks & Playgrounds Incl. Band Concerts	3,100.00	
27.		103,690.00	
28.		200.00	
29.	Tree Planting	300.00	
30.	Interest on Temporary Loans	, 850.00	
31.	Interest on Long Term Notes	300.60	
32.	Highways and Bridges		
	State Aid Const Town Share	362.86	
33.	New Equipment	5,200.00	
34.	Long Term Notes	8,010.00	
35.	Payment to Capital Reserve Funds	3,000.00	
	Total Budget	\$207,309.46	

Article III

To see if the Town will vote to raise and appropriate the sum of \$362.86 for Town Road Aid. (State to contribute \$2419.07.)

Moved, seconded and so voted. (Included in the budget.)

Article IV

To see if the Town will raise and appropriate the sum of \$300.00 for the purpose of instituting and executing a participation program for the purchase and planting of trees and shrubs, in conjuction with interested property owners, on the Ashland streets, highways, or park grounds; said funds to be made available to the Chamber of Commerce Tree Committee who initiated a tree beautification program by the planting of 26 trees in the spring of 1966. (Petition by ten or more legal voters.)

(Recommended by Budget Committee.)

Moved, seconded and so voted. (Included in the budget)

Article V

To see if the Town will vote to authorize the Selectmen to apply, negotiate, and do all things necessary to obtain such Federal, State or other assistance as may be available to aid in cost of preliminary reports, surveys, and plan preparation of existing conditions and future water facilities in all its various phases, and that the Town authorize the Treasurer, with the approval of the Board of Selectmen, to accept a planning advance from the United States Government un-der the terms of Public Law 560 for the purpose of making said survey for the Town of Ashland, and pass any vote relating thereto. (Petitioned by ten or more legal voters.) Moved, seconded and so voted.

Article VI

To see if the Town will vote to establish a Centennial committee, said committee members to be appointed by the Moderator, and further, that the committee be authorized to prepare for the 100th anniversary celebration of the Town in 1968. (Petitioned by ten or more legal voters) (Recommended by Budget Committee)

Moved, seconded and so voted.

Article VII

To see if the Town will vote to raise and appropriate the sum of \$400.00 for the purpose of initial preparation in connection with the proposed Centennial celebration referred to in Article 6. (Petitioned by ten or more legal voters.) (Recommended by Budget Committee.)

Moved, seconded and so voted. (Included in the budget)

Article VIII

To see if the Town will raise and appropriate the sum of \$603.00 in order that the Town may participate in the Pemi-Baker Home Health Agency. (Petitioned by ten or more legal voters.)

It moved, seconded and so voted to table this article.

Article IX

To see if the Town will vote to appropriate a sum not to exceed \$5200.00 for the purpose of purchasing a new Bombardier sidewalk tractor and plow, said sum to be withdrawn from the highway Capital Reserve Fund. (Recommended by Budget Committee)

Moved, seconded and so voted. (Included in the budget.)

Article X

To see if the Town will vote to accept the sum of \$200.00 to be used for the perpetual care of the Frank St. Arnauld lot in Green Grove Cemetery, (Requested by Lucien St. Arnauld.)

Moved, seconded and so voted.

Article XI

To see if the Town will vote to authorize the Selectmen

to appoint the highway agent. (This article to appear on the printed ballot.)

The article was rejected by the following vote. Yes-172 No-176

Article XII

To see if the Town will vote to exempt from taxation for the year 1967 the air navigation facility known as Riverside Flying Service owned by Norman P. Smith, Senior provided such facility is available for public use without charge and the owner holds a certificate from the New Hampshire aeronautics commission that it is necessary for an effective airways system. The property to be exempt shall include the surfaces maintained and available for take-off, landing taxiing, open air parking of an aircraft and any navigation or communications facility and any passenger terminal building available for public use without charge pursuant to RSA 72:38 as inserted by 1963, 79:2.

Moved, seconded and so voted.

Article XIII

To see if the Town will authorize the Selectmen and Town Treasurer to borrow a sum or sums not exceeding in the aggregate \$100,000.00 and to issue in the name of and on the credit of the Town, negotiable notes therefor, said notes to be repaid during the current municipal year, from taxes collected during the current municipal year.

Moved, seconded and so voted.

Article XIV

To see if the Town will authorize the Selectmen to sell tax acquired property.

Moved, seconded and so voted.

Article XV

To transact any other business which may legally come before the meeting.

There followed a question and answer period concerning the plans for the proposed sewer.

Meeting adjourned.

Respectfully submitted,

Marion K. Merrill Town Clerk

Town Warrant — 1968

The State of New Hampshire

To the Inhabitants of the Town of Ashland, in the County of Grafton in said State, qualified to vote in Town Affairs:

You are hereby notified to meet at the Ashland Gymnasium in said Town on Tuesday, the twelfth day of March, nineteen hundred sixty-eight, next at nine of the clock in the forenoon, to act upon the following subjects: Polls will be open between the hours of nine in the forenoon until six in the afternoon.

- 1. To choose all necessary Town Officers for the ensuing year.
- 2. To see if the Town will approve and adopt the special recommendations of the Budget Committee and vote to raise and appropriate the various sums contained in the report and located in the Budget.
- 3. To see if the Town will vote to raise and appropriate the sum of \$416.18 for Town Road Aid. (State to contribute \$2,774.50)
- 4. To see if the Town will vote to appropriate a sum not to exceed \$5,500.00 for the purpose of purchasing a new highway truck, said sum to be withdrawn from the highway Capital Reserve Fund. (Recommended by Budget Committee)
- 5. To see if the Town will vote to exempt from taxation for the year 1968 the air navigation facility known as Riverside Flying Service owned by Norman P. Smith, Sr. provided such facility is available for public use without charge and the owner holds a certificate from the New Hampshire aeronautics commission that it is necessary for an effective airways maintained and and available for take off, landing, taxiing, open air parking of an aircraft and any navigation or communications facility and any passenger terminal building available for public use without charge pursuant to RSA 72:38 as inserted by 1963, 79:2.

- 6. To see if the Town will vote to raise and appropriate the sum of \$2,300.00 to extend the water main off No. Main Street up Hillside Avenue to Lot #7. (Petitioned by ten or more legal voters.)
- 7. To see if the Town will vote to raise and appropriate the sum not to exceed \$9,000.00 to extend the water main from the corner of Thompson Street and River Street following River Street up to and including the Candle Light Court Cabins, such line to be 6" in diameter. (Petitioned by ten or more legal voters.)
- 8. In the event that Articles 6 and 7 are passed, to see if the Town will authorize the Selectmen and Town Treasurer to borrow the sum not exceeding \$11,300.00, interest free on a four year term note on the credit of the Town, from the Ashland Electric Department. (Recommended by Budget Committee.)
- 9. To see if the Town will vote to raise and appropriate the sum of \$15,000.00 for an extension of the water main on Highland Street up to and including the cottage known as Crestholm. (Not recommended by Budget Committee.)
- 10. To see if the Town will vote to raise and appropriate the sum of \$300.00 for the purpose of continuing the Chamber of Commerce Tree planting program started in 1967, on a participation basis with property owners of Ashland. (Petitioned by ten or more legal voters.)
- 11. To see if the Town will vote to raise and appropriate the sum of One Million One Hundred Thirteen Thousand Two Hundred Dollars (\$1,113,200.00) for the purpose of financing and constructing a municipal sewage and industrial waste disposal and/or treatment system, including sewerage, interceptors, pumping stations, treatment works, and such other related facilities inclusive of land acquisition, easements and rights of way as are required, such sum to be raised by the issuance of serial bonds or notes not exceeding the sum of One Million, One Hundred Thirteen Thousand, Two Hundred Dollars (\$1,113,200.00) under and in compliance with the provisions of New Hampshire Statutes Annotated Chapter 33, and all amendments thereto, (Municipal Finance Act) and to authorize the Selectmen to issue or negotiate such bonds or notes and determine the rate of interest thereon and to make such other acts as may be necessary to effect the issuance, negotiations, sale and delivery of such bonds

or notes as shall be in the best interests of the Town of Ashland and pass any vote relating thereto.

- 12. To see if the Town will vote to adopt the provisions of RSA Chapter 252 relative to the operation, construction, and maintenance of sidewalks and sewers.
- 13. To see if the Town will authorize the Selectmen and Town Treasurer to borrow a sum or sums not exceeding in the aggregate \$100,000.00 and to issue in the name of and on the credit of the Town, negotiable notes therefor, said notes to be repaid during the current municipal year, from taxes collected during the current municipal year.
- 14. To see if the Town will authorize the Selectmen to sell tax acquired property.

Given under our hands and seal this 14th day of February, in the year of our Lord nineteen hundred and sixty-eight.

> NORMAN C. WEDEN C. E. CROWLEY E. N. DOGGETT Selectmen of Ashland, N. H.

A true copy of Warrant—Attest:

NORMAN C. WEDEN

C. E. CROWLEY

E. N. DOGGETT

Selectmen of Ashland, N.H.

Budget for 1968

Estimates of Revenue and Expenditures for the Ensuing Year January 1, 1968 to December 31, 1968

Compared with

Estimated and Actual Revenue, Appropriations and Expenditures of the Previous Year Jan. 1, 1967 to Dec. 31, 1967

	Estimated Revenue Previous Year 1967	Actual Revenue Previous Year 1967	Estimated Revenue Ensuing Year 1968
SOURCES OF REVENUE			
From State:			
Interest and Dividends Tax	\$ 3,137.62	\$ 3,137.62	\$ 3,000.00
Railroad Tax	29.00	28.45	29.00
Savings Bank Tax	1,239.28	1,239.28	1,200.00
Reimbursement a/c State and		,	,
Federal forest lands	20.00	23.42	20.00
Reimbursements a/c Bounties		2.25	
Town Road Aid		225,00	
Reimbursement a/c			
Old Age Assistance	510.15	510.15	
From Local Sources Except Tax	es :		
Dog Licenses	400.00	341.88	350.00
Business Licenses,			
Permits and Filing Fees	25.00	46.00	50.00
Fines and Forfeits,			
Municipal Court	1,200.00	1,991.03	600.00
Interest Received on			
Taxes and Deposits	1,500.00	1,920.38	1,500.00
Income of Departments:			
Highway, including rental			
of equipment	400.00		200.00
Income from Municipally			
owned Utilities:			
(a) Water Departments	10,145.00	10,145.00	10,805.00
(b) Electric Light Depts.	93,545.00	93,545.00	105,220.00
Electric Dept in lieu of tax	6,000.00	6,000.00	6,000.00
Motor Vehicle Permit Fees	11,000.00	11,273.68	11,000.00
Sale of Town Property	100.00	100.00	
Withdrawals from			
Capital Reserve Funds	5,200.00	5,091.10	5,500.00
	15		

Amount Raised by Issue of Bonds or Notes:

Construction Municipal Sewerage and Indus- trial Disposal Treat- ment System Water Main Extensions - Hillside Ave. (2,300.00) River St. (9,000.00)			1,113,200.00 11,300.00
Cash Surplus	6,700.00	6,700.00	7,000.00
From Local Taxes Other Than Property Taxes:			
 (a) Poll Taxes — Regular @ \$2 (b) National Bank Stock Taxes (c) Yield Taxes Head Tax Revenue 	1,136.00 23.00 370.26		20.00
Total Revenues From All Sources Except Property Taxes	\$142,680.31	\$143,523.83	\$1,278,434.00
Amount To Be Raised By Property Taxes	64 ,629.1 5		69 ,539.98
Total Revenues			\$1,347,973.98

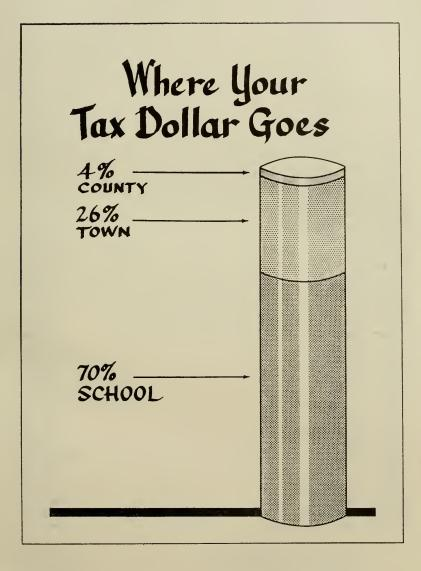
Appro.	Actual	Rec'md.
priations	Exp'tures	by Budget
Previous	Previous	Committee
Year 1967	Year 1967	Year 1968

PURPOSE OF EXPENDITURES

General Government:

Expenses 382.00 373.85 924.50 Municipal and District Court Expenses 500.00 500.00 500.00 Expenses Town Hall and Other Town Buildings 3,535.00 3,347.65 3,085.00 Employee's Retirement and Social Security 1,425.00 1,318.42 1,500.00 Protection of Persons and Property: Police Department 7,925.00 7,539.64 8,485.00 Fire Department 8,676.00 8,387.79 8,676.00 Moth Exterm. —Blister Rust & & 4,220.00 3,821.09 4,220.00 Mouncipal and Zoning 400.00 209.32 300.00 Town Clerk 200.00 300.00 Town Clerk 200.00 3,727.00 3,727.00 3,727.00 3,727.00 Health: . . Health: . . Health Dept, Incl. Hospitals 3,727.00 3,727.00 3,727.00 880.00 Yital Statistics 100.00 73.52 100.00 880.00 880.00 880.00 880.00	Town Officers' Salaries Town Officers' Expenses Election and Registration	\$ 3,800.00 5,475.00	\$ 3,765.20 5,027.03	\$ 3,925.00 5,705.00
Court Expenses 500.00 500.00 Expenses Town Hall and Other Town Buildings 3,535.00 3,347.65 3,085.00 Employee's Retirement and Social Security 1,425.00 1,318.42 1,500.00 Protection of Persons and Property: 1,425.00 1,318.42 1,500.00 Police Department 7,925.00 7,539.64 8,485.00 Fire Department 8,676.00 8,387.79 8,676.00 Moth ExtermBlister Rust & Care of Trees 900.00 771.00 900.00 Insurance 4,220.00 3,821.09 4,220.00 132.74 50.00 Damages & Legal Expenses 400.00 209.32 300.00 civil Defense 400.00 300.00 Health: Health Dept., Incl. Hospitals 3,727.00 3,727.00 . . . Vital Statistics 100.00 73.52 100.00 . . . Town Maintenance Summer 19,275.00 17,307.96 23,975.00	Expenses	382.00	373.85	924.50
Other Town Buildings 3,535.00 3,347.65 3,085.00 Employee's Retirement and Social Security 1,425.00 1,318.42 1,500.00 Protection of Persons and Property: 1,425.00 1,318.42 1,500.00 Police Department 7,925.00 7,539.64 8,485.00 Fire Department 7,925.00 7,539.64 8,485.00 Moth ExtermBlister Rust & 8,676.00 8,387.79 8,676.00 Moth ExtermBlister Rust & 200.00 711.00 900.00 Insurance 4,220.00 3,821.09 4,220.00 Planning and Zoning 400.00 209.32 300.00 Town Clerk 200.00 132.74 50.00 Damages & Legal Expenses 400.00 200.00 300.00 Civil Defense 100.00 73.52 100.00 Vital Statistics 100.00 73.52 100.00 Town Dump & Garbage Removal 880.00 870.00 880.00 Highways and Bridges: 1 1,26.00 4,126.00 4,126.00 <td>Court Expenses</td> <td>500.00</td> <td>500.00</td> <td>500.00</td>	Court Expenses	500.00	500.00	500.00
Social Security 1,425.00 1,318.42 1,500.00 Protection of Persons and Property: Police Department 7,925.00 7,539.64 8,485.00 Fire Department 8,676.00 8,387.79 8,676.00 Moth ExtermBlister Rust 000.00 771.00 900.00 Insurance 4,220.00 3,821.09 4,220.00 Planning and Zoning 400.00 209.32 300.00 Town Clerk 200.00 132.74 50.00 Damages & Legal Expenses 400.00 200.00 300.00 Civil Defense 400.00 200.00 300.00 Vital Statistics 100.00 73.52 100.00 Town Dump & Garbage Removal 880.00 870.00 880.00 Highways and Bridges: Town Maintenance Summer 19,275.00 17,307.96 23,975.00 Street Lighting 4,126.00 4,126.00 4,126.00 4,126.00 Town Road Aid 362.86 411.61 416.18 Libraries 2,300.00 2,300.00 2,500.00	Other Town Buildings	3,535.00	3,347.65	3,085.00
Property: Police Department 7,925.00 7,539.64 8,485.00 Fire Department 8,676.00 8,387.79 8,676.00 Moth Exterm. —Blister Rust & Care of Trees 900.00 771.00 900.00 Insurance 4,220.00 3,821.09 4,220.00 Planning and Zoning 400.00 209.32 300.00 Town Clerk 200.00 132.74 50.00 Damages & Legal Expenses 400.00 200.00 300.00 Civil Defense 400.00 401.05 594.00 Health . Health: . . Health: . . Health Dept., Incl. Hospitals 3,727.00 3,727.00 Nown Dump & Garbage Removal 880.00 870.00 880.00 Highways and Bridges: . . . Town Maintenance — Summer 19,275.00 17,307.96 23,975.00 Street Lighting 4,126.00 4,126.00 4,126.00 Town Road Aid 362.86 411.61 416.18 Libraries 2,300.00 2,300		1,425.00	1,318.42	1,500.00
Fire Department 8,676.00 8,387.79 8,676.00 Moth ExtermBlister Rust & Care of Trees 900.00 771.00 900.00 Insurance 4,220.00 3,821.09 4,220.00 Planning and Zoning 400.00 209.32 300.00 Town Clerk 200.00 132.74 50.00 Damages & Legal Expenses 400.00 200.00 300.00 Civil Defense 400.00 401.05 594.00 Health: . . . Health Dept., Incl. Hospitals 3,727.00 3,727.00 3,727.00 Yital Statistics 100.00 73.52 100.00 Town Dump & Garbage Removal 880.00 870.00 880.00 Highways and Bridges: . . . Town Maintenance Summer 19,275.00 17,307.96 23,975.00 Street Lighting 4,126.00 4,126.00 4,126.00 Town Road Aid 362.86 411.61 416.18 Libraries 2,300.00 2,300.00 2,500.00 Public Welfare: . . .	· · · · · · · · · · · · · · · · · · ·			
Fire Department 8,676.00 8,387.79 8,676.00 Moth ExtermBlister Rust & Care of Trees 900.00 771.00 900.00 Insurance 4,220.00 3,821.09 4,220.00 Planning and Zoning 400.00 209.32 300.00 Town Clerk 200.00 132.74 50.00 Damages & Legal Expenses 400.00 200.00 300.00 Civil Defense 400.00 200.00 300.00 Civil Defense 400.00 401.05 594.00 Health: . . . Health Dept., Incl. Hospitals 3,727.00 3,727.00 3,727.00 Yital Statistics 100.00 73.52 100.00 Town Dump & Garbage Removal 880.00 870.00 880.00 Highways and Bridges: . . . Town Maintenance Summer 19,275.00 17,307.96 23,975.00 Street Lighting 4,126.00 4,126.00 4,126.00 Town Road Aid 362.86 411.61 416.18 Libraries 2,300.00 2,300.00 2,500.00 </td <td>Police Department</td> <td>7.925.00</td> <td>7.539.64</td> <td>8,485.00</td>	Police Department	7.925.00	7.539.64	8,485.00
Moth Exterm. —Blister Rust 900.00 771.00 900.00 Insurance 4,220.00 3,821.09 4,220.00 Planning and Zoning 400.00 209.32 300.00 Town Clerk 200.00 132.74 50.00 Damages & Legal Expenses 400.00 200.00 300.00 Civil Defense 400.00 401.05 594.00 Health . . Health I: . . . Yital Statistics 100.00 73.52 100.00 Town Dump & Garbage Removal 880.00 870.00 880.00 Highways and Bridges: . . . Town Maintenance — Summer 19,275.00 17,307.96 23,975.00 Street Lighting 4,126.00 4,126.00 4,126.00 Town Road Aid 362.86 411.61 416.18 Libraries 2,300.00 2,300.00 2,500.00 Public Welfare: . . .				
Insurance 4,220.00 3,821.09 4,220.00 Planning and Zoning 400.00 209.32 300.00 Town Clerk 200.00 132.74 50.00 Damages & Legal Expenses 400.00 200.00 300.00 Civil Defense 400.00 401.05 594.00 Health: . . Health Dept., Incl. Hospitals 3,727.00 3,727.00 3,727.00 Vital Statistics 100.00 73.52 100.00 Town Dump & Garbage Removal 880.00 870.00 880.00 Highways and Bridges: 19,275.00 17,307.96 23,975.00 Street Lighting 4,126.00 4,126.00 4,126.00 Town Road Aid 362.86 411.61 416.18 Libraries 2,300.00 2,300.00 2,500.00 Public Welfare: . . . Town Poor 500.00 623.41 1,000.00		í.	·	,
Planning and Zoning 400.00 209.32 300.00 Town Clerk 200.00 132.74 50.00 Damages & Legal Expenses 400.00 200.00 300.00 Civil Defense 400.00 401.05 594.00 Health : . Health Dept., Incl. Hospitals 3,727.00 3,727.00 Vital Statistics 100.00 73.52 100.00 Town Dump & Garbage Removal 880.00 870.00 880.00 Highways and Bridges: 19,275.00 17,307.96 23,975.00 Street Lighting 4,126.00 4,126.00 4,126.00 Town Road Aid 362.86 411.61 416.18 Libraries 2,300.00 2,300.00 2,500.00 Public Welfare: 500.00 623.41 1,000.00	& Care of Trees	900.00	771.00	900.00
Town Clerk 200.00 132.74 50.00 Damages & Legal Expenses 400.00 200.00 300.00 Civil Defense 400.00 401.05 594.00 Health: . . . Health Dept., Incl. Hospitals 3,727.00 3,727.00 3,727.00 Vital Statistics 100.00 73.52 100.00 Town Dump & Garbage Removal 880.00 870.00 880.00 Highways and Bridges: . . . Town Maintenance — Summer 19,275.00 17,307.96 23,975.00 Street Lighting 4,126.00 4,126.00 4,126.00 Town Road Aid 362.86 411.61 416.18 Libraries 2,300.00 2,300.00 2,500.00 Public Welfare: . . . Town Poor 500.00 623.41 1,000.00	Insurance	4,220.00	3,821.09	4,220.00
Damages & Legal Expenses 400.00 200.00 300.00 Civil Defense 400.00 401.05 594.00 Health: . . Health Dept., Incl. Hospitals 3,727.00 3,727.00 3,727.00 Vital Statistics 100.00 73.52 100.00 Town Dump & Garbage Removal 880.00 870.00 880.00 Highways and Bridges: 7000 17,307.96 23,975.00 Street Lighting 4,126.00 4,126.00 4,126.00 Town Road Aid 362.86 411.61 416.18 Libraries 2,300.00 2,300.00 2,500.00 Public Welfare: 7000 500.00 623.41 1,000.00	Planning and Zoning	400.00	209.32	300.00
Civil Defense 400.00 401.05 594.00 Health: . Health Dept., Incl. Hospitals 3,727.00 3,727.00 3,727.00 Vital Statistics 100.00 73.52 100.00 Town Dump & Garbage Removal 880.00 870.00 880.00 Highways and Bridges: Town Maintenance — Summer 19,275.00 17,307.96 23,975.00 Street Lighting 4,126.00 4,126.00 4,126.00 4,126.00 Town Road Aid 362.86 411.61 416.18 Libraries 2,300.00 2,300.00 2,500.00 Public Welfare: Town Poor 500.00 623.41 1,000.00	Town Clerk	200.00	132.74	50.00
Health: . Health Dept., Incl. Hospitals 3,727.00 3,727.00 Vital Statistics 100.00 73.52 100.00 Town Dump & Garbage Removal 880.00 870.00 880.00 Highways and Bridges: 500.00 17,307.96 23,975.00 Street Lighting 4,126.00 4,126.00 4,126.00 Town Road Aid 362.86 411.61 416.18 Libraries 2,300.00 2,300.00 2,500.00 Public Welfare: 500.00 623.41 1,000.00	Damages & Legal Expenses	400.00	200.00	300.00
Health Dept., Incl. Hospitals 3,727.00 3,727.00 3,727.00 Vital Statistics 100.00 73.52 100.00 Town Dump & Garbage Removal 880.00 870.00 880.00 Highways and Bridges: 19,275.00 17,307.96 23,975.00 Street Lighting 4,126.00 4,126.00 4,126.00 Town Road Aid 362.86 411.61 416.18 Libraries 2,300.00 2,300.00 2,500.00 Public Welfare: 500.00 623.41 1,000.00	Civil Defense	400.00	401.05	594.00
Vital Statistics 100.00 73.52 100.00 Town Dump & Garbage Removal 880.00 870.00 880.00 Highways and Bridges: 19,275.00 17,307.96 23,975.00 Street Lighting 4,126.00 4,126.00 4,126.00 Town Road Aid 362.86 411.61 416.18 Libraries 2,300.00 2,300.00 2,500.00 Public Welfare: 500.00 623.41 1,000.00	Health:	•		
Town Dump & Garbage Removal 880.00 870.00 880.00 Highways and Bridges: Town Maintenance — Summer 19,275.00 17,307.96 23,975.00 Street Lighting 4,126.00 4,126.00 4,126.00 4,126.00 Town Road Aid 362.86 411.61 416.18 Libraries 2,300.00 2,300.00 2,500.00 Public Welfare: Town Poor 500.00 623.41 1,000.00	Health Dept., Incl. Hospitals	3,727.00	3,727.00	3,727.00
Highways and Bridges: Town Maintenance — Summer 19,275.00 17,307.96 23,975.00 Street Lighting 4,126.00 4,126.00 4,126.00 Town Road Aid 362.86 411.61 416.18 Libraries 2,300.00 2,300.00 2,500.00 Public Welfare: 500.00 623.41 1,000.00	Vital Statistics	100.00	73.52	100.00
Town Maintenance – Summer 19,275.00 17,307.96 23,975.00 Street Lighting 4,126.00 4,126.00 4,126.00 Town Road Aid 362.86 411.61 416.18 Libraries 2,300.00 2,300.00 2,500.00 Public Welfare: 500.00 623.41 1,000.00	Town Dump & Garbage Removal	880.00	870.00	880.00
Street Lighting Town Road Aid 4,126.00 362.86 4,126.00 411.61 4,126.00 416.18 Libraries 2,300.00 2,300.00 2,500.00 Public Welfare: 7000 623.41 1,000.00	Highways and Bridges:			
Street Lighting Town Road Aid 4,126.00 362.86 4,126.00 411.61 4,126.00 416.18 Libraries 2,300.00 2,300.00 2,500.00 Public Welfare: 7000 623.41 1,000.00	Town Maintenance — Summer	19,275.00	17,307.96	23,975.00
Libraries 2,300.00 2,300.00 2,500.00 Public Welfare: Town Poor 500.00 623.41 1,000.00	Street Lighting		4,126.00	4,126.00
Public Welfare: Town Poor 500.00 623.41 1,000.00	Town Road Aid	362.86	411.61	416.18
Town Poor 500.00 623.41 1,000.00	Libraries	2,300.00	2,300.00	2,500.00
	Public Welfare:			
	Town Poor	500.00	623,41	1.000.00

Patriotic Purposes:			
Memorial Day and Veterans' Associations	650.00	650.00	250.00
Recreation:			
Parks and Playgrounds Incl. Band Concerts	3,100.00	3,100.00	- 2,800.00
Public Service Enterprises:			
Municipally Owned Water and Electric Utilities	103,690.00	103,690.00	116,025.00
Interest:			
On Temporary Loans	1,150.60	992.27	1,000.30
Highways and Bridges:			
Water Works Construction Sewer Construction New Equipment	5,091.10	5,091.10	11,300.00 1,113,200.00 5,500.00
Payment on Principal of Debt:			
Long Term Notes	8,010.00	8,010.00	8,010.00
Payment to Capital Reserve Funds	3,000.00	3,000.00	3,000.00
Total Expenditures	\$207,200.56	\$197,640.39	\$1,347,973.98
	NORMAN	C. WEDE	N
	DANIEL	P. PREECH	E
	RUTH E.	MORRISO	N
	KENNET	H FORBES	5
	RAYMON	D E. GREE	ENE
	PATRICI.	A W. HEIN	νZ
	MARGAR	ET P. WHI	TCOMB
		A. OBER,	
		W. HEIN	
		D G. HILTZ	
		E. SARGEN	
		ID L. KNOV	
		R. KNOW	LTON
		HUGHES	
	18		



Statement of Appropriations and

Taxes Assessed

Appropriations:

Amounts:

Town Officers Adm. expense5,475.00Election & Registration expense382.00Municipal Court expense500.00Town Buildings Maintenance3,535.00Social Security & Police Retirement1,425.00Police Department7,925.00Fire Department & Forest Fires8,676.00Care of Trees900.00Insurance4,220.00Planning Board expense400.00Legal expense400.00Legal expense400.00Civilian Defense400.00Health Department & Hospital contribution3,727.00Vital Statistics100.00Dump care880.00Town Maintenance18,275.00Street Lighting4,126.00Old Age Assistance13,000.00Playground3,100.00Vater and Electric Utilities103,690.00Clock200.00Sidewalk expense1,000.00New equipment5,200.00Payment on debt9,160.60Capital reserve fund3,000.00Total Town Appropriation:178,649.50School Appropriation:178,649.50School Appropriation:9,118.46			
Town Officers Adm. expense5,475.00Election & Registration expense382.00Municipal Court expense500.00Town Buildings Maintenance3,535.00Social Security & Police Retirement1,425.00Police Department7,925.00Fire Department & Forest Fires8,676.00Care of Trees900.00Insurance4,220.00Planning Board expense400.00Legal expense400.00Legal expense400.00Health Department & Hospital contribution3,727.00Vital Statistics100.00Dump care880.00Town Maintenance18,275.00Street Lighting4,126.00Old Age Assistance13,000.00Playground3,100.00Vater and Electric Utilities103,690.00Clock200.00Sidewalk expense1,000.00New equipment5,200.00Payment on debt9,160.60Capital reserve fund3,000.00Total Town Appropriation:178,649.50School Appropriation:178,649.50School Appropriation:178,649.50School Appropriation:9,118.46	Town Officers Salaries	\$	3,800.00
Election & Registration expense382.00Municipal Court expense500.00Town Buildings Maintenance3,535.00Social Security & Police Retirement1,425.00Police Department7,925.00Fire Department & Forest Fires8,676.00Care of Trees900.00Insurance4,220.00Planning Board expense400.00Legal expense400.00Civilian Defense400.00Health Department & Hospital contribution3,727.00Vital Statistics100.00Dump care880.00Town Road Aid362.86Library2,300.00Old Age Assistance13,000.00Playground3,100.00Vater and Electric Utilities103,669.00Clock200.00Sidewalk expense1,000.00New equipment5,200.00Payment on debt9,160.60Capital reserve fund3,000.00Total Town Appropriation:207,309.46School Appropriation:178,649.50Ounty Tax9,118.46	Town Officers Adm. expense		
Municipal Court expense500.00Town Buildings Maintenance3,535.00Social Security & Police Retirement1,425.00Police Department7,925.00Fire Department & Forest Fires8,676.00Care of Trees900.00Insurance4,220.00Planning Board expense400.00Legal expense400.00Civilian Defense400.00Health Department & Hospital contribution3,727.00Vital Statistics100.00Dump care880.00Town Maintenance18,275.00Street Lighting4,126.00Odd Age Assistance13,000.00Pulariotic purposes650.00Playground3,100.00Water and Electric Utilities103,690.00Clock200.00Sidewalk expense1,000.00New equipment5,220.00Payment on debt9,160.60Capital reserve fund3,000.00Total Town Appropriation:207,309.46School Appropriation:178,649.50Ounty Tax9,118.46	Election & Registration expense		382.00
Town Buildings Maintenance3,535.00Social Security & Police Retirement1,425.00Police Department7,925.00Fire Department & Forest Fires8,676.00Care of Trees900.00Insurance4,220.00Planning Board expense400.00Legal expense400.00Civilian Defense400.00Health Department & Hospital contribution3,727.00Vital Statistics100.00Dump care880.00Town Maintenance18,275.00Street Lighting4,126.00Town Road Aid362.86Library2,300.00Old Age Assistance13,000.00Playground3,100.00Vater and Electric Utilities103,690.00Clock200.00Sidewalk expense1,000.00New equipment5,220.00Payment on debt9,160.60Capital reserve fund3,000.00Total Town Appropriation:207,309.46School Appropriation:178,649.50Ounty Tax9,118.46	Municipal Court expense		
Social Security & Police Retirement1,425.00Police Department7,925.00Fire Department & Forest Fires8,676.00Care of Trees900.00Insurance4,220.00Planning Board expense400.00Legal expense400.00Civilian Defense400.00Health Department & Hospital contribution3,727.00Vital Statistics100.00Dump care880.00Town Maintenance18,275.00Street Lighting4,126.00Town Road Aid362.86Library2,300.00Old Age Assistance103,690.00Playground3,100.00Water and Electric Utilities103,690.00Clock200.00Sidewalk expense1,000.00New equipment5,200.00Payment on debt9,160.60Capital reserve fund3,000.00Total Town Appropriation:207,309.46School Appropriation:9,118.46			
Police Department7,925.00Fire Department & Forest Fires8,676.00Care of Trees900.00Insurance $4,220.00$ Planning Board expense 400.00 Legal expense 400.00 Health Department & Hospital contribution $3,727.00$ Vital Statistics 100.00 Dump care 880.00 Town Maintenance $18,275.00$ Street Lighting $4,126.00$ Town Road Aid 362.86 Library $2,300.00$ Old Age Assistance $103,690.00$ Playground $3,100.00$ Water and Electric Utilities $103,690.00$ Clock 200.00 Sidewalk expense $1,000.00$ New equipment $5,200.00$ Payment on debt $9,160.60$ Capital reserve fund $3,000.00$ Total Town Appropriation: $207,309.46$ School Appropriation: $9,118.46$			
Fire Department & Forest Fires8,676.00Care of Trees900.00Insurance4,220.00Planning Board expense400.00Legal expense400.00Civilian Defense400.00Health Department & Hospital contribution3,727.00Vital Statistics100.00Dump care880.00Town Maintenance18,275.00Street Lighting4,126.00Town Road Aid362.86Library2,300.00Old Age Assistance13,000.00Playground3,100.00Water and Electric Utilities103,690.00Clock200.00Sidewalk expense1,000.00Payment on debt9,160.60Capital reserve fund3,000.00Total Town Appropriation:207,309.46School Appropriation:178,649.50Ounty Tax9,118.46	Police Department		
Care of Trees900.00Insurance4,220.00Planning Board expense400.00Legal expense400.00Civilian Defense400.00Health Department & Hospital contribution3,727.00Vital Statistics100.00Dump care880.00Town Maintenance18,275.00Street Lighting4,126.00Town Road Aid362.86Library2,300.00Old Age Assistance13,000.00Playground3,100.00Vater and Electric Utilities103,690.00Clock200.00Sidewalk expense1,000.00Payment on debt9,160.60Capital reserve fund3,000.00Total Town Appropriation:207,309.46School Appropriation:178,649.50Ounty Tax9,118.46			
Insurance4,220.00Planning Board expense400.00Legal expense400.00Civilian Defense400.00Health Department & Hospital contribution3,727.00Vital Statistics100.00Dump care880.00Town Maintenance18,275.00Street Lighting4,126.00Town Road Aid362.86Library2,300.00Old Age Assistance13,000.00Public Relief500.00Payground3,100.00Water and Electric Utilities103,699.00Clock2,000.00Sidewalk expense1,000.00Payment on debt9,160.60Capital reserve fund3,000.00Total Town Appropriation:207,309.46School Appropriation:178,649.50County Tax9,118.46	Care of Trees		
Planning Board expense400.00Legal expense400.00Civilian Defense400.00Health Department & Hospital contribution3,727.00Vital Statistics100.00Dump care880.00Town Maintenance18,275.00Street Lighting4,126.00Town Road Aid362.86Library2,300.00Old Age Assistance13,000.00Public Relief500.00Patriotic purposes650.00Playground3,100.00Water and Electric Utilities103,690.00Clock200.00Sidewalk expense1,000.00New equipment5,200.00Payment on debt9,160.60Capital reserve fund3,000.00Total Town Appropriation:207,309.46School Appropriation:178,649.50Ounty Tax9,118.46			
Legal expense400.00Civilian Defense400.00Health Department & Hospital contribution3,727.00Vital Statistics100.00Dump care880.00Town Maintenance18,275.00Street Lighting4,126.00Town Road Aid362.86Library2,300.00Old Age Assistance13,000.00Public Relief500.00Patriotic purposes650.00Playground3,100.00Water and Electric Utilities103,690.00Clock200.00Sidewalk expense1,000.00New equipment5,200.00Payment on debt9,160.60Capital reserve fund3,000.00Total Town Appropriation:207,309.46School Appropriation:178,649.50Ounty Tax9,118.46			
Civilian Defense400.00Health Department & Hospital contribution3,727.00Vital Statistics100.00Dump care880.00Town Maintenance18,275.00Street Lighting4,126.00Town Road Aid362.86Library2,300.00Old Age Assistance13,000.00Public Relief500.00Patriotic purposes650.00Playground3,100.00Water and Electric Utilities103,690.00Clock200.00Sidewalk expense1,000.00New equipment5,200.00Payment on debt9,160.60Capital reserve fund3,000.00Total Town Appropriation:207,309.46School Appropriation:178,649.50Ounty Tax9,118.46	Legal expense		
Health Department & Hospital contribution3,727.00Vital Statistics100.00Dump care880.00Town Maintenance18,275.00Street Lighting4,126.00Town Road Aid362.86Library2,300.00Old Age Assistance13,000.00Public Relief500.00Patriotic purposes650.00Playground3,100.00Water and Electric Utilities103,690.00Clock200.00Sidewalk expense1,000.00New equipment5,200.00Payment on debt9,160.60Capital reserve fund3,000.00Total Town Appropriation:207,309.46School Appropriation:178,649.50Ounty Tax9,118.46			
Vital Statistics100.00Dump care880.00Town Maintenance18,275.00Street Lighting4,126.00Town Road Aid362.86Library2,300.00Old Age Assistance13,000.00Public Relief500.00Patriotic purposes650.00Playground3,100.00Water and Electric Utilities103,690.00Clock200.00Sidewalk expense1,000.00New equipment5,200.00Payment on debt9,160.60Capital reserve fund3,000.00Total Town Appropriation:178,649.50County Tax9,118.46			
Dump care880.00Town Maintenance18,275.00Street Lighting4,126.00Town Road Aid362.86Library2,300.00Old Age Assistance13,000.00Public Relief500.00Patriotic purposes650.00Playground3,100.00Water and Electric Utilities103,690.00Clock200.00Sidewalk expense1,000.00New equipment5,200.00Payment on debt9,160.60Capital reserve fund3,000.00Total Town Appropriation:178,649.50County Tax9,118.46	Vital Statistics		
Town Maintenance18,275.00Street Lighting4,126.00Town Road Aid362.86Library2,300.00Old Age Assistance13,000.00Public Relief500.00Patriotic purposes650.00Playground3,100.00Water and Electric Utilities103,690.00Clock200.00Sidewalk expense1,000.00New equipment5,200.00Payment on debt9,160.60Capital reserve fund3,000.00Total Town Appropriation:178,649.50County Tax9,118.46	Dump care		
Street Lighting4,126.00Town Road Aid362.86Library2,300.00Old Age Assistance13,000.00Public Relief500.00Patriotic purposes650.00Playground3,100.00Water and Electric Utilities103,690.00Clock200.00Sidewalk expense1,000.00New equipment5,200.00Payment on debt9,160.60Capital reserve fund3,000.00Total Town Appropriation:178,649.50County Tax9,118.46	Town Maintenance		
Town Road Aid362.86Library2,300.00Old Age Assistance13,000.00Public Relief500.00Patriotic purposes650.00Playground3,100.00Water and Electric Utilities103,690.00Clock200.00Sidewalk expense1,000.00New equipment5,200.00Payment on debt9,160.60Capital reserve fund3,000.00Total Town Appropriation:207,309.46School Appropriation:178,649.50County Tax9,118.46	Street Lighting		
Library2,300.00Old Age Assistance13,000.00Public Relief500.00Patriotic purposes650.00Playground3,100.00Water and Electric Utilities103,690.00Clock200.00Sidewalk expense1,000.00New equipment5,200.00Payment on debt9,160.60Capital reserve fund3,000.00Total Town Appropriation:207,309.46School Appropriation:178,649.50County Tax9,118.46	Town Road Aid		
Old Age Assistance13,000.00Public Relief500.00Patriotic purposes650.00Playground3,100.00Water and Electric Utilities103,690.00Clock200.00Sidewalk expense1,000.00New equipment5,200.00Payment on debt9,160.60Capital reserve fund3,000.00Total Town Appropriation:207,309.46School Appropriation:178,649.50County Tax9,118.46	Library		
Public Relief500.00Patriotic purposes650.00Playground3,100.00Water and Electric Utilities103,690.00Clock200.00Sidewalk expense1,000.00New equipment5,200.00Payment on debt9,160.60Capital reserve fund3,000.00Total Town Appropriation:207,309.46School Appropriation:178,649.50County Tax9,118.46			
Patriotic purposes650.00Playground3,100.00Water and Electric Utilities103,690.00Clock200.00Sidewalk expense1,000.00New equipment5,200.00Payment on debt9,160.60Capital reserve fund3,000.00Total Town Appropriation:207,309.46School Appropriation:178,649.50County Tax9,118.46	Public Relief		
Playground3,100.00Water and Electric Utilities103,690.00Clock200.00Sidewalk expense1,000.00New equipment5,200.00Payment on debt9,160.60Capital reserve fund3,000.00Total Town Appropriation:207,309.46School Appropriation:178,649.50County Tax9,118.46	Patriotic purposes		
Water and Electric Utilities103,690.00Clock200.00Sidewalk expense1,000.00New equipment5,200.00Payment on debt9,160.60Capital reserve fund3,000.00Total Town Appropriation:207,309.46School Appropriation:178,649.50County Tax9,118.46	Playground		
Clock200.00Sidewalk expense1,000.00New equipment5,200.00Payment on debt9,160.60Capital reserve fund3,000.00Total Town Appropriation:207,309.46School Appropriation:178,649.50County Tax9,118.46	Water and Electric Utilities	1	
New equipment5,200.00Payment on debt9,160.60Capital reserve fund3,000.00Total Town Appropriation:207,309.46School Appropriation:178,649.50County Tax9,118.46	Clock		
New equipment5,200.00Payment on debt9,160.60Capital reserve fund3,000.00Total Town Appropriation:207,309.46School Appropriation:178,649.50County Tax9,118.46	Sidewalk expense		1,000.00
Payment on debt9,160.60Capital reserve fund3,000.00Total Town Appropriation:207,309.46School Appropriation:178,649.50County Tax9,118.46	New equipment		
Capital reserve fund3,000.00Total Town Appropriation:207,309.46School Appropriation:178,649.50County Tax9,118.46	Payment on debt		
School Appropriation: 178,649.50 County Tax 9,118.46	Capital reserve fund		
School Appropriation: 178,649.50 County Tax 9,118.46	Total Town Appropriation:	2	07,309.46
County Tax 9,118.46	School Appropriation:		
Total Town, County, School Approp. \$395,077.42	County Tax		
	Total Town, County, School Approp.	\$3	95,077.42

Less Estimated Revenues:

Interest and Dividend Tax Railroad Tax Saving Bank Tax Reimb. Acc't/State & Forest Lands Yield tax sources Interest rec'd on taxes Business licenses, permits & fees Dog licenses Motor Vehicle permits Rent of Town equipment Fines and Forfeits - Municipal Court Water & Electric Depts. Nat'l Bank Stock tax Poll Taxes @ 2.00 (#562) Cash surplus Other revenues: OAA Capital res. withdrwl Elec.) in lieu of tax) Sale of town equip.	3,137.62 29.00 1,239.28 20.00 370.26 1,500.00 25.00 400.00 11,000.00 103,690.00 23.00 1,136.00 6,700.00 510.15 5,200.00 6,000.00 100.00	
Total revenues: ADD: overlay		\$142,680.31 2,522.97
Net Town, School, County Approp.		\$254,920.08

Tax Rate — \$48.00 per M.

Town	\$1.26
School	3.37
County	.17

Summary of Inventory

Description of Property	Gross Valuation
Land and buildings	\$3,592,800.00
Factory land and buildings	442,958.00
Factory machinery	274,418.00
Public Utilities (electric)	219,214.00
House trailers, mobile homes	47,240.00
Stock in trade - Merchants	171,667.00
Stock in trade - Manufacturers	573,503.00
Boats and lauches	25,735.00
Neat stock and poultry	5,253.00
Gasoline pumps and tanks	2,200.00
Total Gross Valuation	\$5,426,988.00
Less Veterans; Blind; Neatstock and Poultry Exemptions.	116,153.00
Net Valuation on which tax is computed:	\$5,310,835.00
\$5,310,835.00 x 4.80 - \$254,92	20.08

A Heartiest Welcome to All to the

Ashland, New Hampshire Centennial

One hundred years ago Ashland separated from Holderness. From 1868 to the present time, many exciting and humorous events have occurred which are still told by our older generation to the new generation. Ashland is proud of their men who have gone to defend our Country's liberties. Without people like our forefathers who believed in enterprise, reared their families, governed themselves, sawed the lumber, tilled the soil, raised the stock, rejoiced at the happinesses, mourned at the sorrows, and prayed to God, we would not be celebrating our ONE HUNDREDTH ANNIVERSARY. Now at the turn of the century, we would ask our old friends and our new friends to join with us in a celebration dedicated to the people and events that have gone before.

We are fortunate to live among people who feel that their town is a great town and are willing to contribute time, effort and money to make this celebration possible, proclaiming to the world that they are proud and grateful for their heritage. To these people we say, thank you.

> Mary E. Hughes Chairman

Report of the Ashland Centennial Committee

The Ashland Centennial Committee was established by vote of the citizens at the 1967 town meeting. Moderator Thomas Pryor was authorized to appoint a committee of citizens to plan and coordinate Ashland's centennial celebration. He named Mary E. Hughes, chairman; Margaret Whitcomb, secretary; John R. Smith, treasurer; Mary Louis Hughes, James H. Rollins, John C. Hughes, George A. Ober, Jr., and Robert G. Proulx, members. On January 26, 1968, Mrs. Whitcomb's resignation was accepted with regret by the committee. Acting-moderator William Deachman appointed four new members: Rhenda B. Paquette, secretary; Joy Bricker, Marion K. Merrill, and Thomas W. Heinz.

The committee has been meeting each week since last fall in an effort to plan and organize the finest celebration in the history of the community. Over thirty sub-committees have been established and are at work on the many phases of the observance of Ashland's one hundredth anniversary.

An outstanding commemorative plate was placed on sale in December and is pictured on the back cover of this town report. The nine scenes highlight Ashland's Century of Progress. The plates may be purchased for two dollars at many places of business in town.

Centennial coins will be issued about the first of June. Three hundred numbered silver coins and five hundred bronze coins have been ordered with the option of an additional purchase of two hundred silver and five hundred bronze coins. The silver coins will be priced at ten dollars and the bronze at two dollars and fifty cents. The coin will depict the Kusumpe, one of the many steamboats operated on the Squam Lakes years ago. The Ashland town seal will appear on the reverse side.

An historical booklet and centennial program will be published. Scores of Ashland citizens have been researching and writing the history of Ashland's schools, churches, businesses, organizations, industries, and prominent families and citizens. The booklet will contain an interesting collection of photographs portraying the changing scene in the community over the past ten decades. An extensive campaign has been initiated to solicit advertisements from businesses in Ashland and throughout the area. Individuals or families who desire to support this centennial publication may become sponsors for five dollars or patrons for twenty-five dollars. A comprehensive historical exhibit of photographs, documents, historical mementoes, family heirlooms, and other memorabilia will be arranged to depict the story of Ashland's one hundred years.

Invitations to participate in the celebration will be mailed to hundreds of former residents, summer residents, and friends. Homes will be dated and historical points of interest in the community will be marked. An arts and crafts exhibit is being planned. Attractive centennial stock certificates will be issued for one dollar each. Eighteen other communities throughout the United States are named Ashland. A descriptive letter and a centennial plate will be sent to each Ashland, with a request that they reciprocate with a memento of their communities. A special cancellation die is already being used at the local post office to commemorate the centennial and to publicize the dates of the celebration.

The week-long celebration will open on Saturday, July 20, highlighted by the Centennial Costume Ball when a Centennial Queen will be crowned and the results of a beardgrowing contest will be announced. At least one major event is being scheduled for each day of the following week. The program includes an ecumenical religious service, a children's field day, an all-pet show, a swimming meet at the Ashland beach, an outdoor dance for the teenagers, a horse show and gymkhana, and an old-fashioned square dance.

Saturday, July 27, marks the height of the week's activities. A gala parade of floats, bands, antique automobiles, horse-drawn vehicles, and many special entries will be staged in the morning. An old-home day observance and picnic will feature many distinguished speakers. The water regatta on Squam Lake is scheduled for that afternoon. A chicken barbeque in the early evening will be followed by a band concert. The day will close with a spectacular fireworks display.

On Labor Day weekend, a metal time capsule will be buried containing mementoes of the celebration. The hope is that it will be unearthed and opened in 2068 on the occasion of Ashland's Bicentennial.

A celebration of this magnitude will require the cooperation and participation of the entire community. Your enthusiastic support of these endeavors during the next five months will insure a successful and memorable observance of Ashland's Centennial in July.

"Ashland's First Hundred"

Nestled in the valley, on the bank of River Squam Lies the town of Ashland, picturesque in form. Emancipated from Holderness in 1868 A hundred years later, we pause to celebrate!

And as we pause our minds search the years For important dates and names of our peers, Who thought to dam the river and harness the power Then one industry after another began to flower.

At the turn of the century we were in full swing Our little town boasted just about everything, Lawyers, doctors, dentists and every kind of store But our progress was paralyzed by the fire of '34!

With the hotel holocaust a cruel blow was dealt, Not to rebuild was a mistake the whole town felt. For businesses closed, while others moved away, Regression was apparent and everything looked gray.

Now a younger generation has Ashland in its hands To progress is their aim and they are making plans. Our pledge is to the future, so come help us celebrate You'll find us at Exit 24 - 93 Interstate!

by Laetitia Y. Ash

Division of Municipal Accounting

State Tax Commission

Concord, New Hampshire

SUMMARY OF FINDINGS AND RECOMMENDATIONS

February 15, 1968

Board of Selectmen Ashland, New Hampshire

Gentlemen:

Submitted herewith is the report of the annual examination and audit of the accounts of the Town of Ashland for the fiscal year ended December 31, 1967, which was made by this Division in accordance with the vote of the Town. Exhibits as hereafter listed are included as part of the report.

SCOPE OF AUDIT

Included in the examination and audit were the accounts and records of the Board of Selectmen, Treasurer, Tax Collector, Town Clerk, Trustees of Trust Funds, Water and Electric Departments, District Court, Library, Scribner Memorial Fund, District Nursing Association and Beach-Booster Association.

FINANCIAL STATEMENTS

Comparative Balance Sheets:

December 31, 1966 - December 31, 1967:

(Exhibit A-1)

Comparative Balance Sheets as of December 31, 1966 and December 31, 1967, are presented in Exhibit A-1. As indicated therein, the Surplus increased by \$17,587.36 in 1967.

Analysis of Change in Financial Condition:

(Exhibit A-2)

An analysis of the change in financial condition of the Town during the year is made in Exhibit A-2, with the factors which caused the change indicated therein.

Comparative Statements of Appropriations & Expenditures - Estimated and Actual Revenues:

(Exhibits A-3 & A-4)

Comparative statements of appropriations and expenditures, estimated and actual revenues for the fiscal year ended December 31, 1967, are presented in Exhibits A-3 and A-4. As indicated by the budget summary (Exhibit A-4), a net unexpended balance of appropriations of \$10,814.82, plus a revenue surplus of \$2,758.45, resulted in a net budget surplus of \$13,573.27.

Summary Statement of Receipts and Expenditures:

(Exhibit B-1)

As summary statement of receipts and expenditures for the fiscal year ended December 31, 1967, made up in accordance with the uniform classification of accounts, is included in Exhibit B-1. Proof of the Treasurer's balance as of December 31, 1967, is indicated in Exhibit B-2.

Water & Electric Departments:

(Exhibits G-1, G-2, G-3 & G-4)

Statements showing the financial condition of the Water and Electric Departments as of December 31, 1967, and the financial activity in these Departments during the year, are presented in Exhibits G-1, G-2, G-3 and G-4.

Statement of Indebtedness:

(Exhibit H)

A statement of outstanding long term indebtedness as of December 31, 1967, showing annual debt service requirements, is contained in Exhibit H.

Other Departmental & Agency Accounts:

(Exhibits I-2, I-3, J & K)

Statements of the activities in the accounts of the Scribner Memorial Trust Fund Principal and Income Accounts, District Nursing Association and Ashland Beach -Booster Association, are presented in the above Exhibits.

AUDIT PROCEDURE

The accounts and records of all town officials charged with the custody, receipt and disbursement of public funds were examined and audited. Vouchers and cancelled checks were compared with supporting invoices and payrolls as well as entries in the books of record. Receipts were checked by source insofar as possible and totals of receipts and expenditures verified. Book balances were verified by comparison with reconciled bank balances made from statements submitted by depository banks. Verification of uncollected taxes was made by mailing notices to delinquent taxpayers as indicated by the Collector's records. The amounts of uncollected and unredeemed taxes as indicated in this report are therefore subject to any changes which may be necessitated by the return of verification notices.

GENERAL COMMENTS

Current Surplus:

The current surplus (excess of total assets over current liabilities) increased by 6,577.36, from 36,694.73 to 43,-272.09 in 1967, as shown herewith:

	December 31, 1966	December 31, 1967
Total Assets	\$313,588.33	\$352,515.19
Current Liabilities	276,893.60	309,243.10
Current Surplus	\$ 36,694.73	\$ 43,272.09

Conclusion:

The provisions of Chapter 184, of the Laws of 1955, require that this report or the summary of findings and recommendations (letter of transmittal) shall be published in the next annual report of the Town.

We extend our thanks to the officials of the Town of Ashland for their assistance during the course of the audit.

Yours very truly,

O. MAURICE OLESON, Director Division of Municipal Accounting State Tax Commission

Frederick E. Laplante, Auditor Laurence M. Bean, Accountant

EXHIBIT A-1 TOWN OF ASHLAND Comparative Balance Sheets As of December 31, 1966 and December 31, 1967

ASSETS	December	31,1966	Decemb	er 31, 1967
Cash:				
General Fund	\$109,546.65	\$1	112,117.46	
Payroll Account	500.42	4.	498.20	
Petty Cash Fund			25.74	
Electric Dept. (Contra)	111,996.81		139,725.23	
Water Dept. (Contra)	23,461.23		30,514.16	
In Hands of Town Clerk	302.78		6.87	
	ç	\$245,807.89	;	\$282,887.66
Accounts Due Town:				
Electric Dept Accounts				
Receivable (Contra)	\$ 948.81	\$	1,415.55	
Water Dept Accounts	1		,	
Receivable (Contra)	91.36		186.01	
Electric Dept Notes				
Receivable (Contra)	6,000.00		3,000.00	
Due from Employees			1.80	
From State of New Hamps	hive			
Reimbursement a/c State	δτ.		00.40	
Federal Lands			23.42	
		7,040.17		4,626.78
Capital Reserve Funds (Cor	itra)	15,244.14		14,050.95
· · ·	1012)	10,211.11		11,000.00
Unredeemed Taxes:				
Levy of 1966	\$	\$	5,422.45	
Levy of 1965	4,953.42		2,187.84	
Levy of 1964	1,079.53			
		6,032.95		7,610.29
Uncollected Taxes:				
Levy of 1967	\$	\$	41,120.54	
Levy of 1966	37,488.20		1,074.00	
Levy of 1965	834.98		9.97	
		·		
		38,323.18		42,204.51
Uncollected State Head Tax	xes:			
State Account (Contra)	\$ 1,130.00	\$	1,120.00	
Town Account	10.00		15.00	
		1,140.00		1,135.00
Total Assets		\$313,588.33		\$352,515.19
	30	, ,,,,,,,,,,,,,,,,,,,,,,,,,,,,,,,,,,,,,		

LIABILITIES	S December 31, 1966		December 31, 1967	
Appropriations Carried For	rward:			
Civil Defense Water Main Extension - Thompson St.	\$ 207.90 1,000.00			
Fire Department Damages & Legal Expens	es		150.00 200.00	
Accounts Owed by Town:		\$ 1,207.90	;	\$ 350.00
Payroll Deductions Payable Overpayment to be Refun	\$.42 ded	\$.30	
Special Funds		.42		.30
Electric Dept Cash (Contra) Electric Dept Accounts	\$ 111, 996.81	L \$	139,725.23	
Notes Receivable (Cont		L	4,415.55	
Water Dept Cash (Contra) Water Dept Accounts	23,461.23	3	30,514.16	
Receivable (Contra)	91.30	3	186.01	
Due State of New Hampsh	ire :	142,498.21		174,840.95
State Head Taxes:				
Uncollected (Contra) Collected - Not Remitte	\$ 1,130.00 ed 115.00		1,120.00 192.50	
		1,245.00		1,312.50
Yield Tax - Bond & Debt Re	tirement:			
Uncollected Collected - Not Remi	\$ 3.55 tted 3.85		38.90	
Capital Reserve Funds (Co School District Tax Long Term Notes Outstand Long Term Notes Outstand Electric Dept.	ing - Town	7.38 15,244.14 116,690.55 16,020.00 3,000.000		38.90 14,050.95 118,649.50 8,010.00
Total Liabilities				\$217 959 10
Surplus		\$295,913.60 17,674.73		\$317,253.10 35,262.09
Total Liabilities	-	\$313,588.33		\$352,515.19
	31			

	<
အဲ	j.
×.	
4	2
F	Ň
L	
IB	6
	5
H	-
	5
G	INVI

TOWN OF ASHLAND

Comparative Statement of Appropriations and Expenditures Fiscal Year Ended December 31, 1967

Appro- priations Forwarded To 1968	\$
ces O'drafts	\$
Balances Unexp. O'drafts	 \$ 34.80 448.72 8.15 8.15 8.23.53 67.26 385.04 138.21 129.00 190.68 398.91 26.48
Expend. 1967	3,765.20 5,210.85 5,210.85 500.00 3,679.31 132.74 7,589.46 8,820.54 771.00 209.32 5,647.21 608.95 5,647.21 608.95 73.52 3,727.00
	\$
Total Amount Available	 \$ 3,800.00 5,659.57 5,659.57 382.00 500.00 500.00 3,902.84 200.00 9,108.75 90,108.75 90,108.75 90,000 400.00 6,046.12 607.90 8,727.00 100.00
Receipts & Reim- bursements	\$ 184.57 367.84 49.50 432.75 1,826.12
Appro- priations 1967 l	\$ 3,800.00 5,475.00 382.00 500.00 3,535.00 200.00 7,925.00 8,676.00 900.00 400.00 4,220.00 4,00.00 3,727.00 100.00
Appro- priations From 1966	\$ hance 207.90
	Town Officers' Salaries \$ Town Officers' Expenses Election & Registration District Court Expenses Town Hall & Buildings Maintenance Town Clock Police Department Fire Dept., Incl. Forest Fires Blister Rust & Care of Tree Planning & Zoning Insurance Civil Defense Health Dept., Incl. Hospitals Vital Statistics

	200.00	118,649.50	\$118,999.50
48.75 386.86	123.47		\$560.13
10.00 2,245.46 5.127.32	106.58	108.90 1,567.58	\$11,374.95
$\begin{array}{c} 870.00\\ 636.61\\ 16,547.06\\ 1,614.14\\ 4,126.00\\ 2,300.00\\ 7.872.68\end{array}$	$\begin{array}{c} 643.47\\ 650.00\\ 3,100.00\\ 200.00\\ 1,380.06\\ 8,010.00\\ 992.27\\ 3,000.00\\ 1,000.00\\ 1,000.00\\ \end{array}$	$\begin{array}{c} 5, 0 9 1. 1 0 \\ 9, 1 1 8. 4 6 \\ 1 7 6, 6 9 0. 5 5 \\ 9 5 5. 3 9 \\ 9 5 5. 3 9 \end{array}$	\$286,906.74
$\begin{array}{c} 880.00\\ 587.86\\ 16,160.20\\ 3,859.60\\ 4,126.00\\ 2,300.00\\ 13,000.00\end{array}$	$\begin{array}{c} 520.00\\ 650.00\\ 3,100.00\\ 400.00\\ 1,486.64\\ 8,010.00\\ 1,150.69\\ 3,000.00\\ 1,000.00\\ 1,000.00\\ 1,000.00\end{array}$	$\begin{array}{c} 5,200.00\\ 9,118.46\\ 295,340.05\\ 2,522.97\\ \end{array}$	\$416,721.06
225.00 885.20 859.60	20.00 61.64		\$4,912.22
880.00 362.86 15,275.00 3,000.00 4,126.00 2,300.00 13,000.00	500.00 650.00 3,100.00 400.00 1,425.00 8,010.00 1,150.60 3,000.00	$\begin{array}{c} 5,200.00\\ 9,118.46\\ 178,649.50\\ 2,522.97\end{array}$	\$293,910.39
	1,000.00	116,690.55	\$117,898.45
Town Dump Town Road Aid Town Maintenance Resurfacing Street Lighting Libraries Old Age Assistance	Town Poor Memorial Day & Care of Flag Parks & Playgrounds Damages & Legal Social Security & Retirement Principal of Debt Interest on Debt Capital Reserve Fund Water Main Ext Thompson St. Sidewalk Construction	New Equipment - Highway County Tax School Tax Overlay	

. .

EXHIBIT B-2

TOWN OF ASHLAND

Summary of Treasurer's Account and Proof of Balance

Fiscal Year Ended December 31, 1967

Balance - January 1, 1967 Receipts During Year	•	09,546.65 50,525.14	\$460,071.79	
Expenditures During Year			347,954.33	
Balance - December 31, 1967				\$112,117.46
PROOF Balance in the Meredith Trust C Per Statement December 29,	omp		£ \$111,634.86	
Add: Deposits of:				
January 2, 1968	\$	106.74		
January 2, 1968		2,525.65		
January 4, 1968		323.92		
	-		2,956.31 \$114,591.17	
Less: Outstanding Checks			2,473.71	
Reconciled Balance - December	31,	1967		\$112,117.46

EXHIBIT D TOWN OF ASHLAND

Statement of Town Clerk's Accounts Fiscal Year Ended December 31, 1967

-DR.-Cash on Hand - January 1, 1967: Motor Vehicle Permits 288.65 \$ Dog Licenses & Penalties 14.13 \$ 302.78 Motor Vehicle Permits Issued: 1966 - Nos. 418363 - 418384 \$ 153.90 1967 - Nos. 417305 - 418383 10,739.13 1968 - Nos. 502601 - 502607 97.97 10.991.00 Dog Licenses Issued: 226.00 113 @ \$2.00 \$ 14 @ \$5.00 70.00 1 Kennel @ \$12.00 12.00 2 @ \$.25 .50 1 @ \$.32 .32 1 @ \$.33 .33 1 @ \$.50 .50 309.65 \$ Add: 19 Penalties @ \$1.00 19.00 328.65 Filing Fees 14.00 \$11,636.43 ____CR.___ Remittances to Treasurer: Motor Vehicle Permits \$11,273.68 341.88 Dog Licenses & Penalties Filing Fees 14.00 \$11,629.56 Cash on Hand - December 31, 1967: \$ 5.97 Motor Vehicle Permits .90 Dog Licenses & Penalties 6.87

\$11,636.43

EXHIBIT H TOWN OF ASHLAND

Statement of Long Term Indebtedness, Showing Annual Maturities of Principal and Interest As of December 31, 1967

> Hough Payloader Notes 3%

Amount of Original Issue Date of Issue Principal Payable Date Interest Payable Dates Payable At \$15,030.00

April 1. 1965 October 1st April 1st & October 1st Meredith Trust Company

Maturities - Fiscal Year Ending

December 31, 1968

Principal	Interest
\$5,010. 00	\$150.30
\$5,010.00	\$150.30

Tru	aary of Tru Fiscal	EXHIBIT I-1	TOWN OF ASHLAND	ry of Trust Fund Principal, Income and Investments	Fiscal Year Ended December 31, 1967
	nary of Fis		TOW	Trust Fun	scal Year

269 1,331.38
269
ŝ
Book #33269
3,289.24 224.05
48 58
Book #30348 Book #12058
ਸੁਲ
211.47 5,230.91
Book #26064 Book #26065

\$80,648.92

	\$25,974.50	13,562.58	12,115.86	13,739.76	7,775.57	3,700.13	249.30	3,531.22
INVESTMENTS	448 Shares - American Tel. & Tel. Co.	2787 Shares - Incorporated Investors	1813 Shares - Puritan Fund, Inc.	1322 Shares - Fidelity Fund, Inc.	735 Shares - Broad St. Investing Corp.	Meredith Village Savings Bank - Book #14394	Meredith Village Savings Bank - Book #14364	Meredith Trust Company - Checking Account (Exhibit I-3)

2	
	5
Added To FI	TATT COUNTRALING
Gains	
- Capital Gains	TAT
1	

Funds Principal	Balance or Balance Balance Barned Expended Balance & Income Jan. Addi- Dec. Jan. During Dec. Dec. Dec. 1, 1967 tions 31, 1967 1, 1967 1, 1967 31, 1967 31, 1967 31, 1967 \$\$T\$ \$\$T\$ \$\$306.41 \$\$15.06 \$\$2, 383.33 \$\$2, 100.64 \$\$1, 1967 \$	Capital Gains Added To Principal
-----------------	--	----------------------------------

--INCOME-

--PRINCIPAL--

EXHIBIT I-2 TOWN OF ASHLAND Scribner Memorial Trust Fund Summary of Trust Fund Principal, Income and Investments Fiscal Year Ended December 31, 1967

EXHIBIT I-3

TOWN OF ASHLAND

Scribner Memorial Fund Income Account Statement of Receipts, Expenditures and Proof of Balance Fiscal Year Ended December 31, 1967

Balance - January 1, 1967 (Revised)			\$2,944.02
Income During Year:			
American Tel. & Tel Dividends	\$985.60		
Puritan Fund - Dividends	794.25 608.12		
Fidelity - Dividends Incorporated Investors	439.68		
Broad St. Investing Corporation	335.65		
Meredith Village Savings Bank	319.03		
			\$3,482.33
			\$6,426.35
Expenditures During Year			2,100.64
Balance - December 31, 1967			\$4,325.71
PROOF OF BAL	ANCE		
Balance in the Meredith Trust Co			
Per Statement December 20, 1967		\$3,261.86	
Add: Deposit of January 3, 1968		340.23	
		\$3,602.09	
Less: Outstanding Checks		70.87	
On Demonit - Manualith Williams Station		\$3,531.22	
On Deposit - Meredith Village Savings			
Bank:			
Book #14364 Book #14394	\$249.30 545.19		
<i>"</i>		PO4 40	
		794.49	
Reconciled Balance - December 31, 1967			\$4,325.71

Payroll	Record		1967	
Walter J. Boynton Electric Dept. Highway Dept. Water Dept. Other		\$	$78.30 \\ 2,734.40 \\ 157.55 \\ 578.85$	
Total			\$	3,549.10
Malcolm C. Eastman Electric Dept. Highway Dept. Water Dept. Other		\$	$\begin{array}{r} 31.50 \\ 3,092.20 \\ 105.00 \\ 514.50 \end{array}$	
Total			\$	3,743.20
Frank H. Potter, Jr. Electric Dept. Highway Dept. Water Dept. Other		\$	$\begin{array}{r} 43.50 \\ 492.00 \\ 13.50 \\ 73.50 \end{array}$	
Total			\$	622.50
Elmer L. Marsh Electric Dept. Highway Dept. Water Dept. Other		\$	5,299.75 161.45 35.75 244.75	
Total		_	\$	5,741.70
Charlie M. Flanders Clock Electric Dept. Highway Dept. Water Dept. Other		\$	58.16 217.90 141.48 4,080.08 188.80	
Total		_	\$	4,686.42
Beverly Y. LaBrique Electric Dept. Water Dept. Town Office		\$	2,261.16 255.00 1,500.00	
Total			\$	4,016.16
Laetitia Y. Ash Electric Dept. Water Dept.		\$	$2,483.00\ 520.00$	
Total			\$	3,003.00

Deane C. Bavis Police Dept.	\$	5,400.00	
Total		\$	5,400.00
Marjorie Prescott Janitor	\$	79.10	
Total			79.10
Leroy S. Huckins Fire Dept. Highway Dept.	\$	192.00 189.00	
Total	_	\$	381.00
Dana Potter Fire Dept.	\$	25.50	
Total		\$	25.50
Florence A. Ackerman Election & Registration	\$	43.50	
Total		\$	43.50
Hiram F. Gingras Election & Registration Town Officers	\$	$\begin{array}{c} 43.50 \\ 525.00 \end{array}$	
Total		\$	568.50
Marie D. Young Election & Registration Town Officers	\$	$\begin{array}{c} 43.50\\ 500.00\end{array}$	
Total		\$	543.50
Donald Lott Highway Dept.	\$	15.00	
Total		\$	15.00
Gene Boynton Highway Dept.	\$	49.50	
Total		\$	49.50
Mark Ober Highway Dept.	\$	6.00	
Total		\$	6.00
James Brunt Fire Dept.	\$	16.50	
Total		\$	16.50
41			

William Wright Highway Dept.	\$ 6.00	
Total	 \$	6.00
Thomas E. Marsh Electric Dept. Fire Dept.	\$ $\begin{array}{c} 64.40 \\ 127.00 \end{array}$	
Total	 \$	191.40
Raymond C. Hinds Electric Dept.	\$ 30.00	
Total	 \$	30.00
Lawrence E. Downing	\$ 30.00	
Total	 \$	30.00
Donald Grace Electric Dept.	\$ 18.00	
Total	 \$	18.00
Raymond May, Jr. Fire Dept.	\$ 215.25	
Total	 \$	215.25
Richard Cross Fire Dept.	\$ 116.50	
Total	 \$	116.50
Wayne L. Hughes Fire Dept.	\$ 293.00	
Total	\$	293.00
Neale Bavis Fire Dept.	\$ 122.50	
Total	\$	122.50
Bernard Morse Fire Dept.	\$ 37.30	
Total	 \$	37.30
Richard Calley Police Dept.	\$ 90.50	
Total	 \$	90.50

Carlos Spaulding Town Bldgs.	\$	120.00	
Total	_	\$	120.00
Norman Marsh Fire Dept. Town Bldgs.	\$	$120.00\ 310.50$	
Total		\$	430.50
Richard Greene Fire Dept.	\$	94.00	
Total	_	\$	94.00
Frances M. Platt Library	\$	1,170.00	
Total		\$	1,170.00
Ida S. Brown Library	\$	259.50	
Total		\$	259.50
Ernest A. Paquette Police Dept.	\$	109.25	
Total		\$	109.25
Charlie Dinger Highway Dept.	\$	124.50	
Total		\$	124.50
Norman C. Weden Town Officers	\$	550.00	
Total		\$	550.00
Carl E. Crowley Town Officers	\$	525.00	
Total		\$	525.00
Edward N. Doggett Town Officers	\$	500.00	
Total		\$	500.00
James C. Hinds Town Officers	\$	25.00	
Total		\$	25.00

Lawson W. Glidden, Sr. Town Officers	\$ 25.00	
Total	 \$	25.00
Homer N. Young Electric Dept. Fire Dept. Water Dept. Town Officers	\$ 20.00 250.00 5.00 400.00	20.00
Total	 \$	675.00
Marion K. Merrill Town Officers	\$ ф 300.00	010.00
Total	 \$	300.00
George H. Brunt Election & Registration	\$ 100.00	
Total	 \$	100.00
Edward Dupuis Fire Dept. Health Officer	\$ 50.00 100.00	
Total	 \$	150.00
John Vallier Highway Dept. Town Bldgs.	\$ 87.50 100.00	
Total	 \$	187.50
Donald Knowlton Fire Dept.	\$ 104.50	101100
Total	\$ 104.50	
James Sargent Election & Registration Fire Dept.	\$ 20.25 75.00	
Total	 \$	95.25
Nancy B. Straw Town Officers	\$ 150.00	
Total	 \$	150.00
Robert L. Morse Fire Dept.	\$ 179.50	100.00
Total	 \$	179.50

J. Kenneth Forbes Fire Dept.		\$ 73.00	
Total		 \$	73.00
Roland Morrell Fire Dept.		\$ 87.50	
Total		 \$	87.50
Stephen Uhlman Fire Dept.		\$ 103.00	
Total		\$	103.00
Harold K. Avery Fire Dept.		\$ 131.00	
Total		 \$	131.00
Harold P. Baker Fire Dept.		123.75	
Total		 \$	123.75
Rene N. Latulippe, Fire Dept.	Jr.	\$ 77.50	
Total		 \$	77.50
Albane Vaillant Fire Dept.		\$ 121.00	
Total		 \$	121.00
Henry Bates Fire Dept.		\$ 293.00	
Total		 \$	293.00
Carlton Abear Electric Dept. Fire Dept. Town Bldgs.		\$ 4.50 79.50 18.75	
Total		 \$	102.75
Ray Poitras Fire Dept.		\$ 90.00	
Total		 \$	90.00
Clarence Jordan Fire Dept.		\$ 90.00	
Total		 \$	90.00
	45		

Albert P. Blake Fire Dept.	\$ 88.50	
Total	 \$	88.50
Joan Conway Town Office	\$ 4.50	
Total	 	4.50
Wayne Verrill Fire Dept.	\$ 44.38	
Total	 \$	44.38
Bernard F. Sanborn Janitor	\$ 33.75	
Total	 \$	33.75
Gregory D. Landroche Electric Dept.	\$ 181.50	
Total	 \$	181.50
Guy L. Leavitt Election & Registration	\$ 20.25	
Total	 \$	20.25
Clara M. Hinds Election & Registration	\$ 20.25	
Total	 	\$20.25
Walter Blake Dump	\$ 780.00	
Total	 \$	780.00
Bertha St. Arnauld Election & Registration	\$ 20.25	
Total	 \$	20.25
Thomas Pryor Election & Registration	\$ 22.75	
Total	 \$	22.75
John C. Hughes Electric Dept.	\$ 114.00	
Total	 \$	114.00

Gordon McCormack		
Police Dept.	\$ 13.50	
Total	\$	13.50
David Stoddard Fire Dept.	\$ 14.75	
Total	\$	14.75
Robert E. Roby Fire Dept.	\$ 73.50	
Total	\$	73.50
Gregory Hughes Fire Dept.	\$ 13.50	
Total		13.50
Joseph A. Tanguay Highway Dept. Town Bldgs.	\$ $\begin{array}{c} 238.00\\ 15.40 \end{array}$	
Total	 \$	253.40
Harold O. Landroche Highway Dept. Police Dept.	\$ $\begin{array}{c} 148.50\\ 49.50\end{array}$	
Total	 	198.00
Paul Proulx	မှ	190.00
Fire Dept.	\$ 13.80	
Total	 \$	13.80
Raymond Burke Fire Dept.	\$ 103.0 0	
Total	 \$	103.00
Stanley Lamond Fire Dept.	\$ 107.50	
Total	 \$	107.50
Robert Duclos Fire Dept.	\$ 98.5 0	
Total		98.50
Norman Lyford Fire Dept.	\$ 120.50	
Total	\$	120.50

Clayton Weisberg Fire Dept.	\$	122.0	0	
	φ 	122.0	_	
Total			\$	122.00
Ralph Lyford Fire Dept.	\$	89.00)	
Total			- \$	89.00
Robert Inkel, Sr. Fire Dept.	\$	71.00)	
Total			- \$	71.00
Kenneth Cilley Fire Dept.	\$	95.50		
Total	_		\$	95.50
Ziba Smith Fire Dept.	\$	61.50		
Total			\$	61.50
John Cilley Fire Dept.	\$	76.50		
Total			ው	
James T. Harriman			\$	76.50
Fire Dept. Highway Dept.	\$ \$	45.00 1,204.35		
Total			\$	1,249.35
Richard Avery Electric Dept.	\$	6.00	r	_,
Total			6	6.00
Edward Boynton Police Dept.	\$	25.00	r	0.00
Total			2	25.00
Wayne Skala Electric Dept.	\$	۹ 182.25	,	20.00
Total				100.05
A. Richard Mason		\$		182.25
Highway Dept.	\$	149.80		
Total		\$		149.80
Total Payroll		\$	4	5,275.61

Total Payroll by Departments

Clock	\$ 58.16
Dump	780.00
Electric Dept.	11,065.76
Election & Registration	334.25
Fire Dept.	4,526.23
Highway Dept.	8,839.68
Water Dept.	5,171.88
Janitor	112.85
Library	1,429.50
Police Dept.	5,687.75
Town Buildings	564.65
Town Office	1,504.50
Town Office	3,600.00
Other	1,600.40
Total	\$ 45,275.61

.

Detailed Statement of Appropriations & Expenditures

Town Officers' Salaries					
Receipts					
Appropriation	\$	3,800.00			
		\$	3,800.00		
Expenditures					
Selectmen's salaries Overseer of the Poor Town Trustees (3) Town Treasurer Town Clerk Town Clerk fees		$1,575.00\\150.00\\75.00\\400.00\\300.00\\565.20$			
Tax Collector Tax Collector fees Balance		500.00 200.00 34.80			
		\$	3,800.00		
Town Officers' Expenses					
Receipts					
	\$	5,475.00			
Expenditures		\$	5,475.00		
Clerical Supplies Expenses Printing & Stationery Telephone Postage Tax Collector's expenses		$1,504.50 \\ 194.59 \\ 321.32 \\ 1,445.23 \\ 145.04 \\ 197.14 \\ 330.85$			

\$ 5,475.00

Election & Registration

	Receipts				
		\$	382.00		
					382.00
	Ermanditunaa		ч	þ	002.00
Moderator	Expenditures		22.75		
Supervisors			130.50		
Ballot clerks			81.00		
Janitor			100.00		
Printing			15.20		
Labor Lunch			$\begin{array}{r} 14.40\\ 10.00\end{array}$		
Balance			8.15		
Durunoc					
Town Buildings			q	5	382.00
	Receipts				
	neccipits	\$	3,535.00		
		•	-		
			\$	5	3,535.00
	Expenditures				
Labor			1,014.15		
Fuel Material & Supplier			1,298.17 649.98		
Material & Supplies Rent of land			77.00		
Utilities			308.35		
Balance			187.35		
					3,535.00
			ţ	>	0,000.00
Police Department	Receipts				
	recorpts	\$	7,925.00		
					7 005 00
			Ş)	7,925.00
	Expenditures		F 400.00		
Chief's salary Special Officers			5,400.00 307.43		
Chief's car expense			1,100.00		
Telephone			197.30		
Supplies			54.50		
Expenses			120.97		
Uniform allowance School			$\begin{array}{r}180.00\\19.76\end{array}$		
Equipment			160.00		
Balance			385.36		
					7 005 00
			\$	>	7,925.00

Forest Fire

i oreșt i ne	Receipts			
	neccipts	\$	300.00	
				300.00
	Expenditures	5	1	
General Balance	-		$\frac{147.45}{152.55}$	
			\$	300.00
Fire Department	D			
	Receipts	\$	8,376.00	
			\$	8,376.00
	Expenditures			
Firemen's payroll Fireward payroll		\$	3,606.60	
Superintendent of fire	alarm		$\begin{array}{c} 225.00\\ 175.00 \end{array}$	
Janitor salary			175.00	
Fireward expenses			86.81	
Equipment Maintonance of against			1,801.16	
Maintenance of equipm Hydrant shovelling	ient		230.98	
Telephone			$\begin{array}{c}186.52\\526.18\end{array}$	
Books, fire school			26.50	
Mutual Aid			50.00	
Fire inspection fees Janitor supplies			31.50	
Fire alarm repairs Insurance			468.09	
Balance			$\begin{array}{c} 651.00\\ 135.66 \end{array}$	
			\$	8,376.00
Municipal Court			т	0,010100
	Receipts	•		
		\$	500.00	
	Exponditures		\$	500.00
Judge's salary	Expenditures	\$	500.00	
				X 00.00
Care of Trees			\$	500.00
	Receipts			
		\$	900.00	
			\$	900.00

	Expenditures				
Tree planting Spraying Maintenance Balance		\$	300.00 250.00 221.00 129.00		
				\$	900.00
Civil Defense	Receipts	\$	400.00	-	
				\$	400.00
General Overdraft	Expenditures	\$	401.05 1.05		
				\$	400.00
Insurance	Receipts	\$	4,220.00		
		Ψ 		0	1 2 2 2 2 2 2
Accident & Health; Life Fire, Liability, etc. Bonds Balance	Expenditures e	\$	1,000.00 2,494.09 327.00 398.91	\$	4,220.00
				\$	4,220.00
Health Department					
	Receipts	\$	3,727.00		
		Ψ		ſ.	0 505 00
	Expenditures			\$	3,727.00
Hospital Health officer District Nurse		\$	$250.00 \\ 100.00 \\ 3,377.00$		
				\$	3,727.00
Vital Statistics					
	Receipts	\$	100.00		
	Expenditures			\$	100.00
Fees Balance		\$	73.52 26.48	р	100.00
			ę	\$	100.00
	53				

Planning Board	Receipts	\$	400.00		
General Balance	Expenditures	- \$		\$	400.00
Dumm				\$	400.00
Dump	Receipts	\$	880.00		
Bobhouse for custodia Custodian salary Rodent control Balance	Expenditures n	\$	10.00 780.00 100.00 10.00	\$	880.00
Street Resurfacing				\$	880.00
Street Resurracing	Receipts	\$	3,000.00		
General Balance	Expenditures	\$	656.54 2,343.46		3,000.00
Town Maintenance	Receipts	\$	16,275.00	\$	3,000.00
Labor Parts & Maintenance Equipment hire Gasoline Diesel Oil Tires Supplies Signs & Paint Salt Lubrication supply	Expenditures	\$	8,614.03 1,922.20 396.00 769.37 269.77 316.61 353.53 287.25 1,764.38 71.90)) / / / / / / / / / / / / / / / / / /	16,275.00

Cold Patch Sidewalks Culverts Overdraft			$774.59 \\ 1,114.09 \\ 52.75 \\ 376.42$		
				\$	16,275.00
Library	Receipts	\$	2,300.00		
	Expenditures			\$	2,300.00
General	Dapenultures	\$	2,300.00		
				\$	2,300.00
Town Poor	Receipts				
	neccipto	\$	500.00		
	Expenditures			\$	500.00
General Overdraft	Expenditures	\$	$623.47 \\ 123.47$		
				\$	500.00
Patriotic Purposes	Dessinta				
	Receipts	\$	6 50.00		
	17	_	:	\$	650.00
Care of flag Memorial Day Centennial	Expenditures	\$	$100.00 \\ 150.00 \\ 400.00$		
Gentennar				\$	650.00
Old Age Assistance				φ	690.00
	Receipts	\$	13,000.00		
	Expenditures			\$	13,000.00
General Balance	Expenditures	\$	7,872.68 5,127.32		•
				\$	13,000.00

.

Parks & Playgrounds	Receipts	Ø	9 100 00		
		\$ 	3,100.00		
	Expenditures		:	\$	3,100.00
General	F	\$	3,100.00		
				\$	3,100.00
Legal Expense	Receipts				
		\$ 	400.00		
	Expenditures			\$	400.00
Lawyer fees Balance	Expenditures	\$	200.00 200.00		
				\$	400.00
Social Security	Receipts	\$	1,425.00		
				\$	1,425.00
General	Expenditures	\$	1,318.42		
Balance		т	106.58		
				\$	1,425.00
Street Lighting	Receipts				
		\$	4,126.00		
	Emenditung			\$	4,126.00
General N. Ashland	Expenditures	\$	4,000.00 126.00)	
				\$	4,126.00
Town Clock	Receipts				
	neccipis	\$	200.00)	
	T. 1.4			- \$	200.00
General Balance	Expenditures	\$	132.74 67.26		
				\$	200.00

Interest	Receipts	\$	1,150.60	
				\$ 1,150.60
Tax Anticipation note Hough note Balance	Expenditures	\$	$691.67\ 300.60\ 158.33$	
				\$ 1,150.60
Bonded Debt	Receipts	\$	8,010.00	
				\$ 8,010.00
Hough note Thompson St. extension	Expenditures note	\$	5,010.00 3,000.00	
		_		\$ 8,010.00
T. R. A.	Receipts	\$	362.86	
				\$ 362.86
General Overdraft	Expenditures	\$	$\begin{array}{r} 411.61\\ 48.75\end{array}$	
				\$ 362.86
Capital Reserve	Receipts	\$	3,000.00	
				\$ 3,000.00
Highway reserve	Expenditures	\$	3,000.00	
				\$ 3,000.00

T.

Ashland Electric Department

Receipts

Appropriation

\$ 93,545.00

\$ 93,545.00

Expenditures

Bonds and notes	3,000.00
Customers Deposits	1,559.00
Distributions poles etc.	534.51
Dist. Overhead Conductors	227.03
Services	519.36
Line Transformers	4,319.56
Customers Meters	731.15
St. Light Equipments on Dist. Poles	1,288.74
Office Equipments	345.00
General Tools and Equipment	361.19
Interest	105.00
Power Purchased	54,656.48
Superintendence	228.25
Substation Expense	2.75
Maintenance - Distribution	4,034.75
- Services	883.93
- Meters & Transformers	
- Street Lights	742.81
Customer Meters Reading & Collecting	1,828.52
Billing & Accounting	1,997.98
General Office Salary	2,538.25
Maintenance of Structures	329.83
Insurance	900.00
Stores	132.95
Truck Expense	631.70
Rental	301.40
Taxes & Social Security	6,470.36

Balance - December 31, 1967

89,917.66 3,627.34

\$ 93,545.00

Receipts

Customers Collections Interest Accrued - Passbooks Customers Deposits on Meters Miscellaneous Receipts Town Street Lights Notes Receivable - Town Loan	$104,115.24\\4,709.34\\1,350.00\\479.19\\4,000.00\\3,000.00$	
		117,653.77
Less: Expenditures 1967		89,917.66
Balance - December 31, 1967		27,736.11
ADD: Cash on Hand - Janua	ry 1, 1967.	
Checking Account		19,275.90
Savings Accounts		92,720.90
Total Cash in I	Banks:	\$139,732.91

Ashland Water Department

-				
R	00	011	pts	2
11	τu	C1	JUN	-

Appropriation

\$ 10,145.00

	\$	10,145.00
Expenditures		
New Services	588.98	
New Meters	505.05	
New Other Equipment	201.96	
Superintendence	255.14	
Source of Supply	381.77	
Purification	1,150.20	
Power Purchased	64.25	
Repairs - Water Structure		
- Purification Structure		
Other Distribution Supplies		
Repairs - Mains	463.97	
Services	2,385.30	
Hydrants	531.26	
Meters	96.67	
Salaries of Office Clerks	780.00	
Other General Expense	585.74	
Insurance	500.00	
Stationery & Printing		
Shop Expenses	4.28	
Truck Expense	280.84	
Taxes	240.36	
		9,015.57
Balance, December 31, 1967		1,129.43
	<u>-</u>	10,145.00
Receipts	φ	10,140.00
Collections	\$ 15,352.98	
Miscellaneous	81.05	
Interest on Passbooks	634.47	
	\$	16,068.50

Less: Expenditures 1967	9,015.57
Balance - December 31, 1967 Add: Cash on Hand Jan. 1, 1967 Add: Savings Account, Jan. 1, 1967	\$ 7,052.93 12,689.96 10,771.27

\$ 30,514.16

Total Cash in Banks

Town Deeds List

Description

Recorded at: Woodsville

Ashland Bathing Beach - Lea Easement - water main extens		Vol.	863;	Pg.	431
Thompson St. (Norman)		Book	815:	Pg.	279
Town Dump - New Hampton	Rd.	Vol.		~	
Playground deeds: N. Main C			,		
Sullivan		Lib.	562:	Fol.	119
Spaulding		Book			71
Kilpatrick		Lib.			
Brown		Book			
Firemen's Hall and land - S. I	Main		,	- 8.	
Hillside Avenue		Lib.	425:	Fol.	82
Road to Cross/Gray property -	Off River St.	Vol.			75
Land - between Beatrice Hill's			,	- 8	
Squam River - River St.		Lib.	471:	Fol.	126
Gravel pits: (Kenneth E. Kin	nball)	Lib.			
Cottage Place	,	Lib.			
0		Lib.			
Water Works deed		Book			
Sawmill property (see partial	sale to		,	0	
Squam Lakes Assoc. 8/66)		Book	480;	Pg.	1
Electric Company purchase		Lib.	541;	Pg.	484
Substation right-of-way - Huss	sey land	Lib. 1			
Cote-Goud land - Collins St.		Lib. 1			
Spaulding land - N. Main St.		Lib. 1	1032;	Fol.	378
		Belk	nap	Cou	ntv
Jackson Pond - Berry land		Vol.			
				&	322
Jackson Pond - Smith land		Book	89;	Pg.	4
Jackson Pond - Flowage & Dr	ainage rights	Book	92;	Pg.	339
				&	340
Reservoir - Plaisted land/right		Book	336;	Pg.	526
Reservoir Road and right-of-w	ay - Plaisted	Book	104;	Pg.	387
Reservoir Road and right-of-v		Book	104;	Pg.	388
Jackson Pond - Thompson land	d/flowage &				
drainage rights		Vol.		Pg.	
Jackson Pond - Smith land		Vol.	92;	Pg.	270
					271
Town Clock deed	Recorded Town Clerk	Book	- May	22, 1	1894

Summary of Warrants

State Head Tax

LEVY OF 1965

<i>DR. — DR. — Uncollected taxes as of January 1, 1967 Penalties Collected</i>	\$	10.00 1.00		
Total Debits — CR. —			\$	11.00
Remittance to treasurer during during 1967: Head Taxes Penalties Collected	\$	10.00 1.00		
Total Credits			\$	11.00
<i>LEVY OF 1966</i>				
DR				
Uncollected Taxes As of January 1, 1967 Added Taxes Penalties Collected	\$1	,130.00 140.00 117.00		
Total Debits — CR. —			\$ 1	,387.00
Remittance to Treasurer During 1967: Head Taxes Penalties Collected	\$1	,170.00 117.00		
Abatements Uncollected Head Taxes			\$ 1 _.	287.00 85.00 15.00
Muriel Prescott, Ashland *Gloria C. Vachon, RFD, Ashland *Francis L. Vachon, RFD, Ashland * Paid in 1968				
Total Credits			\$1	,387.00

— DR. —	-		
State Head Taxes Committed to Collect	or		
Original Warrant of May 23, 1967	\$ 3,675.00		
Added Taxes	55.00		
Total Commitment		\$ 3,730.00	
Penalties Collected		7.50	
Total Debits	-		\$ 3,737.50
— CR. —			
Remittance to Treasurer			
Head Taxes	\$2,575.00		
Penalties	7.50		
		\$ 2,582.50	
Abatements		35.00	
Uncollected Taxes per Collector's List		1,120.00	
Total Credits	-		\$ 3,737.50

Uncollected Head Tax List - as of December 31, 1967

Amsden, Evelyn	\$ 5.00	Dionne, Marcella	5.00
Amsden, Joyce	5.00	Dow, Marguerite E.	5.00
Amsden, Paul	5.00	Duclos, Adrienne	5.00
Amsden, Robert	5.00	Duclos, Doris *	5.00
Amsden, Roger	5.00	Duclos, Leo J.	5.00
Amsden, Roland	5.00	Duclos, Robert	5.00
Austin, Betty	5.00	Dupuis, Dorothy A.	5.00
Austin, James	5.00	Dupuis, Edward A.	5.00
Avery, Marion	5.00	Duncan, Earl	5.00
Avery, Raymond M.	5.00	Duncan, Hilda	5.00
Barney, David A.	5.00	Eastman, Malcolm C.	5.00
Bavis, Deane C.	5.00	Elliott, Melton	5.00
Beaman, Ralph Jr.	5.00	Evans, Richard	5.00
Beaman, Jacklyn	5.00	Ewens, Eric	5.00
Begin, Dorothy	5.00	Ewens, Winifred	5.00
Berry, Aura	5.00	Faulkner, Anne	5.00
Berry, Lawrence	5.00	Faulkner, James	5.00
Bickford, Maurice	5.00	Fisher, Helen H.	5.00
Blake, Nancy	5.00	Fisher, Leroy E.	5.00
Blake, Richard	5.00	Fogg, Janet L.	5.00
Boynton, Myrtle	5.00	Forbes, Phyllis	5.00
Boynton, Walter	5.00	Frye, Jeanette	5.00
Braley, Donald	5.00	Gilbert, Goldena F.	5.00
Braley, Joan H.	5.00	Gilbert, Wilkin A.	5.00
Brook, Annice	5.00	Golden, John	5.00
Brook, John	5.00	Goodwin, June	5.00
Brown, Robert J.	5.00	Goodwin, Lester D.	5.00
Bruce, Allen	5.00	Goodwin, Lorita	5.00
Brunt, Dorothy	5.00	Goodwin, Ronald	5.00
Brunt, Richard B.	5.00	Greene, Janice K.	5.00
Brunt, William Sr.	5.00	Greene, Lloyd	5.00
Bilheimer, Mary	5.00	Greene, Margaret	5.00
Bickford, Carolyn	5.00	Greene, Richard	5.00
Bonyea, Edwin	5.00	Goodwin, Carole	5.00
Bragg, Robert	5.00	Harris, Richard E.	5.00
Bragg, Shirley	5.00	Harris, Vera M.	5.00
Calley, Virginia	5.00	Hately, Jean Marie	5.00
Chateauneuf, Sandra	5.00	Hately, Reginald P.	5.00
Cloe, Edward	5.00	Hawkins, Ramona M.	5.00
Cloe, Mrs. Edward	5.00	Hawkins, Rudell O.	5.00
Currier, David	5.00	Heath, Elizabeth B.	5.00
Danforth, Floyd	5.00	Heath, Edna M.	5.00
Danforth, Virginia	5.00	Heath, Gary	5.00
Defosses, Philip	5.00	Heath, Haven R.	5.00
Defosses, Rita	5.00	Heath, Joreen I.	5.00
Derosia, John R.	5.00	Heath, Lillian	5.00
Derosia, Patricia M.	5.00	Heath, Stanley	5.00
Dinger, Charles	5.00	Hinds, Priscilla	5.00
Dinger, Gilbert	5.00	Hinds, Raymond	5.00
Dinger, Sandra	5.00	Hinds, Roland	5.00

	F 00		F 00
Holt, Alma	5.00	Morton, Dorothy	5.00
Holt, Ernest	5.00	Morton, Philip I.	5.00
Huckins, Carole M.	5.00	Morse, Bernard	5.00
Huckins, Robert H.	5.00	Morse, Mrs. Bernard	5.00
Jackman, Madonna	5.00	O'Mara, Marion	5.00
Jones, Arthur	5.00	O'Mara Walter	5.00
Kelly, Blanche	5.00	Page, Russell	5.00
Kelly, Lawrence M.	5.00	Paquette, Ernest A.	5.00
Keniston, Harold	5.00	Paquette, Lorraine	5.00
Keniston, Shirley B.	5.00	Paquette, Roger	5.00
Knowlton, Darrell	5.00	Paul, James	5.00
Knowlton, Helen	5.00	Paul, Sheila L.	5.00
Knowlton, Raymond L.	5.00	Pelchat, Evelyn	5.00
Lehneman, Shirley	5.00	Pelchat, Jeanette M.	5.00
Lehneman, James B.	5.00	Pelchat, Robert	5.00
Lott, Donald	5.00	Pelchat, Ronaldo J.	5.00
Lott, Edith G.	5.00	Poitras, Carol	5.00
Lott, Jean	5.00	Poitras, Ray J.	5.00
Lott, Rita D.	5.00	Potter, Desmond	5.00
Lott, Willis R.	5.00	Potter, Frank Jr.	5.00
Lyford, Eleanor	5.00	Prescott, Donald	5.00
Lyford, Norman E.	5.00	Prescott, Fae	5.00
Lyford, Ralph H.	5.00	Proulx, Bryan	5.00
Lyford, Thelma	5.00	Provencal, Linda	5.00
Little, Gary	5.00	Provencal, William	5.00
Little, Mrs. Gary	5.00	Provencher, Cyril	5.00
MacDonald, Arlene	5.00	Peckham, Edna	5.00
MacDonald, Hilson M.	5.00	Peckham, James	5.00
MacDonald, Neil	5.00	Ricker, Harry E.	5.00
Marsh, Agnes	5.00	Ricker, Ruth	5.00
Marsh, Elmer	5.00	Roberts, Joel	5.00
	5.00	Rollins, Roger	5.00
Marsh, Catherine M.	5.00		5.00
Marsh, Harry Marsh, Jourge F		Rouhier, Rosalie	
Marsh, Joyce E.	5.00	Seegar, Rita	5.00
Marsh, Norman	5.00	Sharrow, Loretta M.	5.00
Mason, R. Allen	5.00	Sharrow, Pahl	5.00
Mason, Marilyn	5.00	Shaw, Barbara	5.00
Matthews, Albert E.	5.00	Shaw, Malcolm	5.00
Matthews, Leonard	5.00	Shepard, Theron S.	5.00
Matthews, Ruth	5.00	Skala, Arline	5.00
McNamara, Evelyn	5.00	Skala, Wayne	5.00
McNamara, Thomas M.	5.00	Small, Pauline E.	5.00
McNamara, Thomas M. Jr.	5.00	Small, Robert H.	5.00
Mills, Dora E.	5.00	Stewart, Harvey	5.00
Moore, June	5.00	Stewart, Lucy	5.00
Moore, Roland	5.00	Sullivan, Gladys L.	5.00
Minnon, Ruby	5.00	Spaulding, Anna	5.00
Morse, Hilda	5.00	Spaulding, Carlos	5.00
Morse, Lawrence	5.00	Tebbetts, Rowena	5.00
Morton, Alfred C. Sr.	5.00	Tucker, Francis	5.00
Morton, Charlotte	5.00	Turmelle, Lester	5.00

-

Turmelle, Lucille	5.00	Willette, Gloria	5.00
Vachon, Anthony M. Jr.	5.00	Wilson, Arlene	5.00
Vachon, Francis *	5.00	Wright, Herman	5.00
Vachon, Gloria C. *	5.00	Wilkinson, Linda	5.00
Vachon, Kenneth	5.00	Young, Elizabeth E.	5.00
Vachon, Sandra	5.00	Young, Elizabeth	5.00
Vaillant, Alphonse	5.00	Young, Emmett W.	5.00
Vaillant, Ruth	5.00	Young, Robert E.	5.00
Weisberg, Clayton P.	5.00	Young, Gerald	5.00
Weisberg, Vina	5.00	Young, Pamela	5.00
White, Gwendolyn E.	5.00		
Willette, Albert H.	5.00	TOTAL	\$ 1,120.00

I hereby certify that the above list showing the name and amount due from each delinquent taxpayer, as of December 31, 1967, is correct to the best of my knowledge and belief.

MARIE D. YOUNG

Tax Collector

Summary of Warrant Property, Poll and Yield Taxes

LEVY OF 1965

	DR. —					
Uncollected Taxes As of January 1	, 1967					
Property Taxes	\$	811.81				
Poll Taxes		2.00				
Yield Tax		21.17				
			\$	834.98		
Interest and Costs Collected			φ	100.84		
Total Debits					\$	935.82
	CR. —					
Remittances to Treasurer During I Year Ending December 31, 1967	Fiscal					
Property Taxes	\$	787.14				
Poll Taxes		2.00				
Yield Tax		21.17				
Interest and Costs Collected		100.84				
			\$	911.15		
Uncollected Taxes			Ŧ			
Property Taxes Henry L. Coburn, Woodstock				9.97		
Abatements Made During Year						
Property				14.70	•	
Total Credits					\$	935.82
LEVY	OF 19	966				
— D	PR. —					
Uncollected Taxes As of January 1	, 1967					
Property Taxes	\$ 37	,130.20				
Poll Taxes		358.00				
Added Taxes		56.00				
			\$ 3	37,544.20		
Interest Collected During Fiscal						
Year Ending December 31, 1967				1,393.11		
Total Debits					\$ 3	8,937.31
	37				φυ	0,001.01

Remittances to Treasurer During F: Year Ending December 31, 1967	iscal		
Property Taxes Poll Taxes Interest & Costs Collected	\$ 36,036.66 378.00 1,393.11		
		\$ 37,807.77	
Abatements Made During Year			
Property Taxes Poll Taxes	\$ 23.54 32.00		
		55.54	
Uncollected Taxes			
Central Motors, Ashland Poll Taxes	\$ 1,070.00 4.00		
*Gloria Vachon, RFD, Ashland Muriel Prescott, Ashland			
		1,074.00	
Total Credits			\$ 38,937.31
* Paid in 1968			

--- CR. ---

LEVY OF 1967

— DR. —

Taxes Committed to Collector:

Property Taxes Poll Taxes National Bank Stock Taxes	\$254,920.10 1,150.00 41.00	
Total Warrant		\$256,111.10
Yield Taxes		444.31
Added Taxes:		
Property Taxes Poll Taxes	\$ 1,442.88 22.00	
Interest Collected		1,464.88 10.84
Total Debits		\$

\$258,031.13

	CR. —		
Remittances to Treasurer:			
Property Taxes	\$215,129.26		
Poll Taxes	792.00		
National Bank Stock Taxes	41.00		
Yield Taxes	124.64		
Interest Collected	10.84		
Overpayment on Yield Tax	.30		
		\$216,098.04	
Abatements:			
Property Taxes	\$ 704.58		
Poll Taxes	22.00		
Yield Taxes	85.97		
		812.55	
Uncollected Taxes - As Per Collector's List:			
Property Taxes	\$ 40,529.14		
Poll Taxes	358.00		
Yield Taxes	233.40		
		41,120.54	
Total Credits			\$258,031.13

φ200,001.10

Uncollected	Poll	Tax	List	-	as	of	December	31,	1967	
-------------	------	-----	------	---	----	----	----------	-----	------	--

Unconected 1 on	тал	Lust -	as of pecention of,	1000
Amsden, Evelyn	\$	2.00	Fisher, Helen H.	2.00
Amsden, Joyce		2.00	Fogg, Janet L.	2.00
Amsden, Paul		2.00	Forbes, Phyllis	2.00
Amsden, Roger		2.00	Frye, Jeanette	2.00
Amsden, Roland		2.00	Gilbert, Goldena F.	2.00
Austin, Betty		2.00	Gilbert, Wilkin A.	2.00
Avery, Marion		2.00	Goodwin, June	2.00
Avery, Raymond M.		2.00	Goodwin, Lester D.	2.00
Barney, David A.		2.00	Goodwin, Lorita	2.00
Bavis, Deane C.		2.00	Goodwin, Ronald	2.00
Beaman, Ralph Jr.		2.00	Greene, Janice K.	2.00
Beaman, Jacklyn,		2.00	Greene, Lloyd	2.00
Begin, Dorothy		2.00	Greene, Margaret	2.00
Berry, Aura		2.00	Greene, Richard	2.00
Blake, Nancy		2.00	Goodwin, Carole	2.00
Blake, Richard		2.00	Harris, Richard E.	2.00
Boynton, Myrtle		2.00	Harris, Vera M.	2.00
• • •		2.00	Hately, Jean Marie	2.00
Braley, Donald		2.00	Hately, Reginald P.	2.00
Braley, Joan H.		2.00	Hawkins, Ramona M.	2.00
Brook, Annice		2. 00 2 .00	Heath, Elizabeth B.	2.00
Brook, John		2.00	Heath, Edna M.	2.00
Brunt, Dorothy Brunt Bishand B				2.00
Brunt, Richard B.		$2.00 \\ 2.00$	Heath, Gary	2.00
Bilheimer, Mary			Heath, Haven R.	
Bickford, Carolyn		2.00	Heath, Joreen I.	2.00
Bonyea, Edwin		2.00	Heath, Lillian	2.00
Bragg, Robert		2.00	Heath, Stanley	2.00
Calley, Virginia		2.00	Hinds, Priscilla	2.00
Chateauneuf, Sandra		2.00	Holt, Alma	2.00
Cloe, Edward		2.00	Huckins, Carole M.	2.00
Cloe, Mrs. Edward		2.00	Huckins, Robert H.	2.00
Currier, David		2.00	Jackman, Madonna	2.00
Danforth, Virginia		2.00	Jones, Arthur	2.00
Defosses, Rita		2.00	Kelly, Blanche	2.00
Derosia, John R.		2.00	Kelly, Lawrence M.	2.00
Derosia, Patricia M.		2.00	Keniston, Shirley B.	2.00
Dinger, Gilbert		2.00	Knowlton, Darrell	2.00
Dinger, Sandra		2.00	Knowlton, Helen	2.00
Dionne, Marcella		2.00	Lehneman, Shirley	2.00
Dow, Marguerite E.		2.00	Lehneman, James B.	2.00
Duclos, Adrienne		2.00	Lott, Edith G.	2.00
Duclos, Doris *		2.00	Lott, Jean	2.00
Duclos, Leo J.		2.00	Lott, Rita D.	2.00
Duclos, Robert		2.00	Lyford, Eleanor	2.00
Dupuis, Dorothy A.		2.00	Lyford, Thelma	2.00
Duncan, Hilda		2.00	Little, Gary	2.00
Eastman, Malcolm C.		2.00	Little, Mrs. Gary	2.00
Ewens, Eric		2.00	MacDonald, Arlene	2.00
Ewens, Winifred		2.00	MacDonald, Neil	2.00
Faulkner, Anne		2.00	Marsh, Agnes	2.00

Marsh, Elmer	2.00	Peckham, Edna	2.00
Marsh, Catherine M.	2.00	Peckham, James	2.00
Marsh, Harry	2.00	Ricker, Ruth	2.00
Marsh, Joyce E.	2.00	Roberts, Joel	2.00
Marsh, Norman	2.00	Rollins, Roger	2.00
Mason, Marilyn	2.00	Seegar, Rita	2.00
Matthews, Albert E.	2.00	Sharrow, Loretta M.	2.00
Matthews, Leonard	2.00	Shaw, Barbara	2.00
Matthews, Ruth	2.00	Shaw, Malcolm	2.00
McNamara, Evelyn	2.00	Shepard, Theron S.	2.00
McNamara, Thomas M.	2.00	Skala, Arline	2.00
McNamara, Thomas M. Jr.	2.00	Skala, Wayne	2.00
Mills, Dora E.	2.00	Small, Pauline E.	2.00
Moore, June	2.00	Small, Robert H.	2.00
Moore, Roland	2.00	Stewart, Lucy	2.00
Minnon, Ruby	2.00	Spaulding, Carlos	2.00
Morse, Hilda	2.00	Tebbetts, Rowena	2.00
Morse, Lawrence	2.00	Tucker, Francis	2.00
Morton, Alfred C. Sr.	2.00	Turmelle, Lester	2.00
Morton, Charlotte	2.00	Turmelle, Lucille	2.00
Morton, Dorothy	2.00	Vachon, Gloria C. *	2.00
Morton, Philip I.	2.00	Vachon, Kenneth	2.00
Morse, Bernard	2.00	Vachon, Sandra	2.00
Morse, Mrs. Bernard	2.00	Vaillant, Ruth	2.00
O'Mara, Marion	2.00	Weisberg, Vina	2.00
Page, Russell	2.00	White, Gwendolyn E.	2.00
Paquette, Lorraine	2.00	Willette, Albert H.	2.00
Paul, James	2.00	Willette, Gloria M.	2.00
Paul, Sheila L.	2.00	Wilson, Arlene	2.00
Pelchat, Evelyn	2.00	Wright, Herman	2.00
Pelchat, Jeannette M.	2.00	Wilkinson, Linda	2.00
Pelchat, Robert	2.00	Young, Elizabeth E.	2.00
Pelchat, Ronaldo J.	2.00	Young, Elizabeth	2.00
Poitras, Carol	2.00	Young, Emmett W.	2.00
Poitras, Ray J.	2.00	Young, Robert E.	2.00
Potter, Desmond	2.00	Young, Robert F. *	2.00
Prescott, Fae	2.00	Young, Gerald	2.00
Proulx, Bryan	2.00	Young, Pamela	2.00
Provencal, Linda	2.00		
Provencal, William	2.00	TOTAL	358.00

I hereby certify that the above list showing the name and amount due from each delinquent taxpayer, as of December 31, 1967, is correct to the best of my knowledge and belief.

MARIE D. YOUNG

Tax Collector

Amsden, Robert	\$ 271.68	Dow, Charles	221.28
Anderson, Barbara	72.00	Downing, Roland C. &	
Ashland Citgo Station		Janet L.	24.00
(R. Knowlton)	25.92	Duclos, Leo J. &	
Austin, James	1,321.20	Adrienne	114.24
Avery, Raymond	155.04	Dupuis, Edward N. &	
Baker, Harold P. &		Dorothy	510.24
Marion B.	145.76	Eastman, Helen V. Heirs	197.76
Bavis, J. Clifton Heirs	312.96	Eastman, Malcolm C.	275.04
Bavis, Deane C. &		Eastman, Thelma	159.02
Austin, James	829.92	Evans, Albert Jr. &	
Beard, Carleton	227.52	Phyllis	317.60
Beaman, Ralph J. &		Faulkner, James E. Jr. &	z
Jacklyn J.	528.00	Anna	181.92
Berry, Irene M.	103.34	Fisher, Leroy E.	315.36
Berry, Lawrence &		Foley, Frank W. & Son	404.54
Aura	291.36	Forbes, Elsie A.	70.32
Bouba, Joseph & Anna	805.44	Gilbert, Wilkin A.	89.76
Brace, Leonard T. &		Glidden, Thomas W. &	
Shirley E.	195.36	Bobette Y.	417.60
Bragg, Robert L. &		Goodwin, Lester	4.80
Shirley E.	24.00	Grandmont, Ethel	174.48
Brown, Robert	384.00	Graton, Arnold	734.88
Buettner, Charles A.	145.44	Grove-Rasmussen, Dr. M.	70.08
Bump, Donald	304.32	Guyotte, Nelson S.	256.80
Brunt, William Sr.	301.44	Harriman, James T.	228.48
Calley, Lester	250.08	Hawkins, Rudell O. &	
Carter, Benj. C.	33.60	Ramona M.	199.20
Carter, Benj. C., Webste		Hiltz, Alan W. & Sylvia	456.00
& J. C. Maloney	101.76	Holt, Ernest B. & Alma	307.20
Cata Corp.	1,576.32	Howe, David P.	8.64
Central Motors	1,440.00	Howe, Willis C. Heirs	61.92
Cilley, Ralston K.	535.68	Hughes, Bert K. *	117.12
Clark, Victor & Ruth	162.24	Hussey, John	86.40
Comeau, Lena	203.52	Jones, Arthur	168.00
Cote, John E.	298.08	Joyce, Charles F. &	
Crawford, Emma Heirs	236.64	Ruth S. *	36.88
Cushing, Wallace C., Jr.	407.04	Keniston, Harold	124.80
DeFigueredo, Nancy	21.65	Keniston, Herman &	
Danforth, Floyd &		Alice	256.80
Virginia	201.12	Kimball, Roscoe C. & Gla	-
Defosses, Philip & Rita	66.24	& Leon Merrill	393.32
Derosia, Leo	216.00	King, Charles &	
Dicey, Arthur R. Sr.	183.36	Estella R.	77.44
Dinger, Charles W.	311.04	Knapp, Arthur J. &	946.94
Dinger, Gilbert R .	33.60	Ruth L.	246.24
Doggett, Edward N. &	101500	Knowlton, Harold E. Sr.	141.60
Joan Down Dishand M	1,815.36	LaDeau, Joseph & Lisa	4.32
Dow, Richard M.	71.76	Landroche, Harold	28.32

Lehneman, James	192.00
Lafriere, Odile	267.84
Longley, Celestian	48.00
Lott, Donald & Rita	94.56
Lott, Willis	190.08
Lyford, Colby R.	505.92
Lyford, Norman	67.20
Lyford, Ralph	334.08
Marine, Elroy	427.20
Marsh, Elmer & Agnes	139.20
Marsh, Harry	144.00
Marsh, Thomas E.	301.44
Mayhew, Everett &	
Virginia	95.52
McCormack, Gordon	322.56
McLoud, Merlond E. Jr.	306.24
McNamara, Thomas M.	&
Evelyn	330.24
Medico-Legal Research	
Service Inc.	495.84
Mershon, Solomon & Joa	n 497.28
Minoie, Joseph & Ellen	400.80
Miner, Albert D. &	
Edith P.	1,863.31
Morrell, Roland &	
Patricia	207.36
Morse, Lawrence &	
Hilda	388.80
Morton, Alfred Sr.	405.60
Neilson, Knud B.	348.96
Ober, Marjorie	502.08
O'Brien, John P.	64.80
O'Donnell, Hugh	76.96
Ordway, Mabel Heirs Paquette, Anatole J.	94.08
Paquette, Anatole J.	5.76
Paquette, Ernest A. &	
Lorraine	320.16
Paquette, Roger	106.56
Parkhurst, George S.	340.80
Pearson, Herman	19.20

Peckhani, James &	
Edna	1,002.24
Perry, Annie C.	255.84
Potter, Frank &	
Desmond	61.68
Prescott, Donald & Faye	300.00
Rice, Lyman *	288.00
Risdon, Howard &	•
Flora	345.12
Rowe, Robert L. &	
	51.84
Virene Heirs Samaha, Harleen &	
Ardele	400.80
Sharrow, Pahl	182.40
Shortt, Lewis W. &	
Evelyn	14.29
Smith, Harris L.	385.44
Smith, Cyrus M.	196.80
Smith, David L. &	
Patricia L.	7.20
Spencer, Walter B.	1,465.35
Spencer, Walter B. Splaine, Edward	815.04
Stewart, Harvey Sr. &	
Lucy	287.52
Suffill, Thomas	235.20
Thompson, Robert M.	6.72
Turmelle, Lucille &	
Packard P. *	383.04
Turmelle, Lester &	
Lucille	984.00
Vaillant, Alphonse	206.88
Washburn, Francis Est	. 139.20
Willette, Albert H. &	
Gloria M.	165.60
Young, Robert E. &	
Elizabeth	62.40
Young, Gerald &	
Pamela	70.08
TOTAL PROPERTY \$	40,309.30

Boats

Bartlett, Donald E.	13.20	Service Inc.	43.20
Bartlett, John	37.20	Minoie, Joseph	24.00
Batchelder, Ralph	7.20	Spencer, Walter B.	34.80
Doggett, Edward N.	12.00	TOTAL BOATS	219.84
Evans, Albert	8.64	TOTAL PROPERTY	40,309.30
Jarzinski, John M. Sr.	24.00		
Jordon, Clarence C. Medico-Legal Research	15.60	TOTAL	\$ 40,529.14
medico-Legal Research		IOIND	φ 10,020.11

Yield

Roy, Thomas

85.80	Bickford, Maurice	147.60
	TOTAL YIELD	233.40
	TOTAL PROPERTY,	
	BOATS, YIELD	\$ 41,120.54

I hereby certify that the above list showing the name and amount due from each delinquent taxpayer as of December 31, 1967, is correct to the best of my knowledge and belief.

> Marie D. Young Tax Collector

Summary of Tax Sales Acts. As of December 31, 1967

DR			
Unredeemed Taxes as of	1966	1965	1964
December 31, 1967		\$4,953.42	\$1,079.53
Tax Sale of September 6, 1967	\$8,353.06		
Interest and Costs After Sale	45.52	212.49	152.83
-			
Total Debits	\$8,398.58	\$5,165.91	\$1,232.36
CR			
Remittance to Treasurer:			
Redemptions	\$2,918.91	\$2,755.46	\$1,068.51
Interest & Costs	45.52	212.49	152.83
Abatements Allowed	11.70	10.12	11.02
Unredeemed Taxes, December 31, 1967	5,422.45	2,187.84	nil
,			
Total Credits	\$8,398.58	\$5,165.91	\$1,232.36
Unredeemed Taxes from Tax Sales on	Account of	Levies of :	
,, ,		1966	1965
Cilley, Ralston, Ashland		\$ 518.81	\$ 450.88
Clark, Victor & Ruth, RFD 1, Ashland		160.81	112.64
Dicey, Arthur Sr., Ashland		181.04	172.00
Dinger, Charles, Ashland		303.45	289.00
Dow, Charles, Center Sandwich		199.62	
Eastman, Helen V. Heirs, c/o Helen Sm	ith	194.84	
Box 77. New			
Faulkner, James & Anna, Ashland		179.68	
Grandmont, Ethel, Ashland		12.67	
Hiltz, Alan & Sylvia, 35 Park St.		442.42	
Lakeport			
Longley, Celestian, RFD, Plymouth		203.12	193.11
Lyford, Ralph, RFD, Ashland		325.53	78.14
MacDonald, Peter, Ashland		74.29	69.95
McCormack, Gordon, RFD, Ashland		314.51	199.57
McNamara, Thomas & Evelyn, Ashland		321.87	
Morse, Lawrence & Hilda, Ashland		377.98	
Paquette, Ernest A. & Lorraine, Ashlan	ıd	312.18	170.79
Pearson, Herman, Center Sandwich		23.69	
Roach, John & Margaret, c/o Meredith			451.76
Bank, Meredit	h		
Shepard, Leonard, Ashland		106.51	
Turmelle, Lester & Lucille, Ashland		948.60	
Vaillant, Alphonse, RFD, Ashland		220.82	

\$5,422.45 \$2,187.84

I hereby certify that the above list showing the name and amount due from each delinquent taxpayer, as of December 31, 1967, is correct to the best of my knowledge and belief.

> Marie D. Young Tax Collector

Town Boundary Lines

Report by Charlie M. Flanders

I was authorized by the Board of Selectmen to locate and mark the boundary posts of the town lines between Ashland, New Hampton and Ashland, Holderness. I found that the Ashland/New Hampton line has been fairly well marked and recorded in the Town records, according to State law and are very easily located. However, the Ashland/Holderness lines have no recording of perambulations from 1906 until 1954. None from 1954 until 1967. On this line, I located and marked '67 on thirteen posts, most of which are back in the woods and very hard to locate. According to the records there should be fifteen posts on this line, but two are missing. One where the line crosses Route 175 at the junction of the dirt road at Seven Pines, so-called, and the other on the bank of the Pemigewasset River beyond the airport, the bank being washed out at least forty feet. Altogether, the total number of posts marked number nineteen. The outline of the boundary of the Town of Ashland and the description of the numbered posts located thereon is as follows:

- Post #1 In Cote's field, now owned by the Town, on bank of Pemi Marked A & N. 1877, '05, '12, '19, '26, '33, '54, '61, '67
- Post #2 Opposite Town dump Marked A & N with line on top, '61, '67
- Post #3 Beside Rte. 3B about 125' before Town dump road Marked 1855, '70, '77, '84, '91, '98, '05, '12, '19, '26, '33, '40 '47, '54, '61, '67
- Post #4 On Winona Rd. opposite Bernard Avery house Marked on three sides, 1870, '77, '81, '91, '98, '05, '12, '19, '26, '33, '40, '47, '54, '61, '67
- Post #5 On road to Frank Lambert's at top of hill before brook Marked '61, '67
- Post #6 Corner post, marked A-N-H-C, for Ashland, Holderness, New Hampton and Center Harbor. H... '01, '30, 1898, '08, '92; C... 1877, 1906; A 1877 N 1871, '84, DSK '91, 1905, '12, '17, '40, '47, 1954, '61, '67
- Post #7 At four-corners of old roads beyond old Sam Holmes farm Marked A-H 1878, '92, '13, '22, '30, '67
- Post #8 In old Leavitt pasture Post #9 Back of Little Squam Lake
- Marked A & H 1878, '85, '92, '99,'06,'13, '22, '30, '67
- Post #10 On shore of Squam Lake near Black Horse Motel Marked A & H 1878, '92, 1885, '99, '06, 1913, '67
- Post #11 On Calley Rd., short-cut from Rte. 3 to Rte. 175 Marked A & H 1878, '85, '92, '99, '06, '13, '22, '30, '67
- Post #12 On Dave Howe's woodlot, top of hill Marked A & H 1878, '92, '99, '06, '13, '22, '30, '67
- Post #13 Opposite Howard Small's sap-house Marked A & H 1878, 1885, 1892, 1922, '30, '67
- Post #14 Back of Tagliabue place Marked A/H 1892, '67
- Post #15 Where line crosses Route 175, stone post is missing.
- Post #16 Corner post on hill above Rte. 175 at Seven Pines, so-called Marked A/H 1892, '13, 1922, '30, '67
- Post #17 Top of Church Hill beside Rte. 175 Marked H/A 1878, 1885, 1892, '99, 1906, '13, 1922, '30, '67
- Post #18 Beside North Ashland Road Marked H/A 1892, '13, 1922, '30, '67
- Post #19 Top of Intervale near Rte. 193 Marked A/H 1878, '92, '99, '13, 1922, '30, '67

Post #20 - Across Intervale

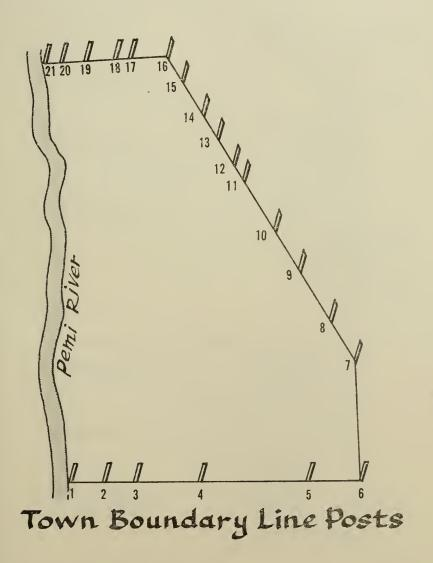
Marked A/H 1878, 1896, 1906, '13, '67

Post #21 - This post is missing because river has washed out bank at least 40' Post was at the Pemigewasset River.

Ashland line goes down center of Pemigewasset River until it reaches New Hampton line, Post #1 above.

The above report is true and correct to the best of my knowledge.

December 19, 1967 s/Charlie M. Flanders



Permits and Licenses

Permits and licenses are necessary for the following and are issued by:

Forest Fire Warden: *Fire Permits

Town Clerk:

Motor Vehicle Tax Dog License Birth Certificates Marriage License Burial Permits

Town Office:

- Beano License
- Junk License
- **Pistol Permits**
- Vendor

*Permission must be obtained from the Forest Fire Warden before kindling a fire out of doors, including incinerators and outdoor fireplaces, except when the ground is covered with snow.

A seasonal permit may be issued at the discretion of the Warden.

Fishing and Hunting Licenses may be obtained from the following:

Ashland Gun Shop

Ashland Town Library 1967

Receipts:

$\begin{array}{c} \$ 691.81 \\ \$2,300.00 \\ 60.54 \\ 17.82 \\ 10.00 \\ 2.00 \\ 9.75 \\ .52 \\ 12.00 \\ \$ 7.78 \\ 6.24 \\ .38 \\ \hline \end{array}$

14.40

\$3,118.84

Disbursements:

Books:	
Ordway Fund Gen'l Fund Magazines	$\begin{array}{cccc} \$ & 59.45 \\ & 947.34 \\ & 217.75 \end{array}$
Insurance	\$1,224.54 110.00
Salaries:	
Librarian Social Security Ass't. Librarian Social Security	
	1,401.00

.

Miscellaneous:

Christmas Decorations Donation WENH Dry Cleaning Book Replacement Service Charge	5.75 10.00 14.00 4.95 .60	i
		35.30
Librarian's Petty Cash:		
Box Rent Aquarium Supplies Paste Trucking Books Phono Needle Paper Back	$\begin{array}{r} 4.40\\ 3.15\\ .29\\ 2.00\\ 2.50\\ .95\end{array}$	
		13.29
Balance (Check Book) Petty Cash		\$2,784.13
		334.71
		\$3,
В	orrowers:	

Adults 1,584 Juveniles 1,918

118.84

Books Loaned:

Adults 5,428 Juveniles 3,160

The decision to keep the Library open an additional four hours weekly, (two afternoons, two hours each) is beginning to show results. While the number of Adult borrowers has declined slightly, the number of Juvenile borrowers has increased substantially, reflecting added interest by that particular group. And this we feel is good.

Patrons visiting the Library evenings generally find a Bee Hive of Industry as many students avail themselves of the opportunity to use the reference material there pertaining to their individual requirements.

The Library was the recipient of several gifts, viz:-

A gift of \$5.00 from Alphonse Guyotte covering a year's subscription to True News Magazine.

A gift of \$5.00 from a family of summer guests in the Squam Lake area, in appreciation for use of the Library's facilities.

A set of Encyclopedias which had belonged to the George Dicey family, and given by Mrs. Laura Brown.

A very interesting red and white autograph quilt which had belonged to his grandmother, Mrs. Asa Robinson, from Harold Robinson. It bears the hand embroidered signatures of many, many Ashland residents of that era, a very few of whom still survive. This used to be one method of raising funds for some specific project.

Complying with a new law passed at the last session of the Legislature, the trustees will hold an open business meeting at the Library the first Wednesday in January, April, July and December respectively, at 2 p. m. Any one having a problem to discuss, helpful suggestions or constructive criticisms to offer is asked to avail themselves of the opportunity of meeting with the trustees.

We would like at this time to express our appreciation and thanks to our two faithful Librarians, Miss Frances Platt and Mrs. Ida Brown; to Mrs. Jeanette Shaw and her successor Mrs. Peg Minnon for their meticulous care of the Library and last but not least to the Scribner Trustees whose co-operation and ready response to our slightest request, is so generously given.

> Pauline L. Packard Phyllis Small Margaret P. Whitcomb

> > Library Trustees

Ashland District Nurses' Annual Report

January 1 through December 31, 1967

Home Calls	115
Office Calls	88
Welfare Calls	20
Number of Patients	91
Dental Clinics	5
Guidance Clinics	3
Convulsive Disorder Clinic	2
Immunizations Per Doctors Orders	
Oral Polio Type II and III	7
D.P.T.	4
D.T.	2
Home Contacts Concerning V. D.	5

Meetings attended throughout the year in reference to visiting Nurse Assoc. Welfare, at Laconia, Concord, Plaistow, Meredith, Manchester, Plymouth and Ashland.

Attended a course at the University of N. H. for three weeks during the month of August. (Credits 3)

Field trip with the future nurses at Crotched Mountain, Manchester. Conferences with State and County Welfare Workers throughout the year. Many telephone conferences with physicians concerning welfare of patients. The visiting nurse is on duty Monday through Friday from 8 to 4. Professional services rendered per doctor's orders. The registered professional nurse also serves as the local school nurse. Call for appointments. Tel. 968-3331. Beds, crutches, urinals, bedpans, commodes, wheel chairs and walkers are available for use by taxpayers of Ashland, N. H. A small fee is asked when one uses the beds to help cover expense of the mattresses, all other items are loaned free of charge.

Lumina Straw, R. N.

Overseer of Public Welfare

January 1 through December 31, 1967

Number of Recipients of January 1, 1966	55
New Applications Interviewed	7
New Applications Certified	11
New Applications Not Certified	0
Recipients Dropped In "1967"	41

Breakdown In Categories

Old Age Assistance	4
Aid to Dependent Children	10
Borderline Cases	27
State Cases	18
County Cases	2
Town Cases	2
Number of Recipients on Dec. 31, 1967	45

This year 1967 found many moving out but have had many others move in. The largest served in one month was 55.

I'd like to thank everyone for their help in coming after their supplies. Also for the one's that helped take other's to them. Many that couldn't come after their food, I delivered.

Thank you very much.

Respectfully submitted,

Nancy B. Straw Overseer of Public Welfare

83

Report of the Ashland Municipal Court

During the year 1967, 170 cases were entered in the Ashland Municipal Court.

Of these, 151 were criminal cases, 12 were Small Claims, 3 were Landlord and Tenant Actions and four were Juvenile Cases.

In the Juvenile Department two cases were of Delinquent children and two were of Neglected children.

The court returned to the Town of Ashland \$1,748.27 in fines and fees. This is an increase of \$255.51 over that of 1966. After paying all expenses of the court including the salary of the justice, the court showed a profit of \$1,248.27.

On May 17, 1968, The Ashland Municipal Court will be abolished. This is in accordance with an act of the Legislature of 1963 which set up the District Court system and limited the tenure of Municipal Courts to the retirement age of its judges. My retirement age will be May 17th. Therefore, on that date the Ashland Municipal Court will be absorbed into the Plymouth District Court. All criminal and civil cases from that date will be prosecuted in the Plymouth District Court.

In my next and final report I will say more in detail concerning this.

Respectfully,

Hiram Gingras, Justice

Ashsland Municipal Court

1915 - 1968

Whereas, the municipal court of Ashland in May 1968 will terminate its function, a brief history of the courts is in order.

The New Hampshire Courts originally were held in individual communities by a Justice of the Peace. Only minor offenses were heard by this court, any offense of criminal nature was heard by a higher court. In 1913, Police Courts were established. The officials were elected by the vote of the people and therefore were subject to the reigning party affiliation each election year. As this was a most unsatisfactory situation, in the year 1915 the present municipal court system was established and the judgeship was made by an appointment by Governor and Council. His term was until age seventy once appointed.

Some of our local judges were:

Squire Wilson Asa Drew Justice of the Peace Court

Municipal Court Judges:

Ellis Gammons; Otis Skinner; Albion Kahler; Thomas Pryor; Margaret P. Whitcomb and Hiram Gingras.

In 1963 it was voted to abolish the Municipal Court system in favor of the District Court. In order for a smooth changeover, it was left to the vote of the individual towns to determine whether to retain its court until the presiding judge reach retirement (or if the seat became vacant for any other reason) or to terminate it by vote that year. Ashland voted to retain and therefore in this our centennial year, in May, Judge H. Gingras will retire from the bench and the municipal court in Ashland will cease its functions. The District Court will assume the task of hearing the cases of the Town of Ashland.

Report of the Police Department

Complaints Automobile Accidents Investigations Fatality Missing Persons Dogs Destroyed Aid To Other Police Departments	1,356 93 0 3 44 22
Breakdown of Court Cases	
Motor Vehicle Violations Non Support Fishing Without License Malicious Damage Aggravated Assault Assault (simple) Assault and Battery Petty Larceny Disorderly Conduct Minor in Possession Prohibited Sales Failure to Answer a Summons Falsifying Unemployment Benefits	120 1 4 1 6 2 1 5 4 1 1 1
TOTAL CASES	151

Juvenile Department

	Delinquent Children Neglected Children	2 2

TOTAL CASES 4

Another year has past, and we are enjoying our fourth year without a fatality, this department has had a busy year with a lot of calls, for all types of service, gas, oxygen, emergency runs to hospital, also emergency blood runs, and a few fires.

This has been a sad year, as we lost a brother officer, whom everyone in this area liked and respected, Conservation Officer William "Bill" Mooney, of Bristol, New Hampshire. All sportsmen will feel this tragic blow.

Interstate 93, has been quite active this year, even though we have two more State Troopers covering from Concord to Plymouth. We did accomplish getting our long requested signs "Dangerous Wind Currents" in the ledge area of Interstate 93.

Our crime rate, in Ashland, has risen over 1966 by 18%.

I would like to thank Judge Hiram Gringas for his fine cooperation in the Ashland Municipal Court, and to Trooper Thomas Winn, and other Troopers in this area, who donate a lot of free time to help the Town of Ashland. Also to the fine group of men who make up the Ashland Auxiliary Police, who so many have seen so often, in the past years, and still working for the benefit of our Town, without pay, and so many hours sacrificed to do a job so many overlook, without any thanks.

Respectfully submitted,

Deane C. Bavis

Chief of Police

Auxiliary Police Report 1967

-	√umber of Men		Total Man Hours
Meetings	8	18 at 2 hours each	288
Memorial Day	8	4 hours each	32
July 4th	8	16 hours each	128
Halloween	6	6 hours each	36
Basketball	2	10 games	37
Dances	2	10 dances	80
Green Berets	6	3 hours each	18
Accidents	3	6 accidents	18
Riot Alert	7	9 hours each	63
Gym	2	4 hours each	63
Man Hunt	5	1 hour each	5
Store Break	2	1 hour each	2
Support Our Boys			
in Viet Nam Parade	6	2 hours each	12

Total recorded time 727 hours

There are other hours which are not in this Report because of the limited space, such as the number of hours for Funerals, Fires, Special Assignments from the Chief of Police etc.

The Auxiliary Police has been active in helping our local Cub Scouts here in Ashland, N. H.

We also purchased a 37.1 Walkie Talkie, which has been a big help to us in the outfit.

We of the Auxiliary Police wish once again this year to thank the town's people for their support of our outfit.

Respectfully submitted,

Norman L. Prescott

Auxiliary Police Secretary

This year we have added to our Police Unit equipment. Equipment added has been quite handy in several cases in town, and in case of an emergency, either in Town or a neighboring town, would be needed for the proper handling of these situations. So far this year, the Auxiliary Police members have been practising with the revolvers on their own. We are hoping to get going enough on this to have a team to do some Match shooting this coming year.

There has been a shortage of members on the Auxiliary, but this past few weeks we have picked up a few members. We are now up to a strength that is more practical, but could use a few more members.

As mentioned in last year's report, we would like to have a signal on the Fire Alarm system to call just the Police unit in case of emergency. This has been arranged and the number should be out for the new Alarm Listings.

The group has started to fix up the room in the Fire Station and this will be all set up in the spring. This will give us one place for all of the Auxiliary Police equipment.

Respectfully submitted,

Thomas M. McNamara,

Civil Defense Director

Many monthly and special meetings were held during 1967. Long hours of discussions and reviews were held on various topics to be included in the comprehensive planning study report for 1967 under the "701" program. Mr. Jack Werblo worked very diligently with our group. A vast amount of research about Ashland was accomplished and compiled for the final report. After the October meeting Mr. Werblo resigned from the staff of Atwood & Blackwell. Mr. Prescott of the state DRED office attended many of our meetings.

The house numbering project was continued this year. In the Spring of 1967 this project will be completed. It is hoped that uniform sign numbers will be made available for all home owners to purchase in the spring. The list of building numbers will be published in the local paper. There is a great need for this numbering project.

The highlight of the year was an open meeting for the public, held in October. Various maps, which included soil patterns, generalized land use and conservation maps, and the town plan were displayed and discussed. A small but enthusiastic audience attended. Mr. Atwood of Atwood & Blackwell presented the program.

After numerous corrections the Planning Study report, the culmination of all the past work by the firm of Atwood & Blackwell under the "701" program, was presented to the members. A zoning ordinance has been prepared and will be presented at an open meeting in two months for discussion and probable acceptance in the near future.

There are copies of the planning study for 1967 available to the citizens which should be read prior to the open spring meeting. At this time various aspects of the report will be presented for approval. The "701" program has been completed except for final acceptance by the town. Whatever may be approved will be for the betterment of the future Ashland.

The impact of the Waterville area project and Ski "93" is already being felt in our town. It is difficult to say just what impact Route "93" interchange will have on our area. Many properties were sold this past year and the majority of sales were to out-of-town buyers. Land speculation has already begun in the area. There is a definite need for planning now, not a year from now, otherwise it will be too late.

The Ashland sewerage project has been approved and this spring will see this project underway, in order to meet the completion date.

If any citizen has any questions on this "701" program, information may be received from any member of the Planning Board.

Respectfully submitted,

John R. Smith, Secretary

Ashland Recreation Committee Report For Year Ended December 31, 1967

BEACH

Appropriation	\$1,100.00
Payments	
Lifeguards 1,079.00 Social Security Taxes 46.82	
	1,125.82
Deficit paid from Beach-Booster Ass'n earnings	\$ 25.82
PLAYGROUND	
Appropriation	\$2,000.00
Balance of 1966 Appropriation	183.97
	2,183.97
Payments	
Recreation Supervisors 1,050.00	
Maintenance Man 200.00	
Social Security Taxes 55.00	
Power mower 500.00	
Bus transportation to Beach160.00Sporting equipment43.30	
Trophies 43.30	
Repairs and improvements 64.66	
Lights 100.00	
· · · · · · · · · · · · · · · · · · ·	\$2,183.97

Respectfully submitted,

Earl Sanborn

Treasurer

Ashland Beach-Booster Assn.

Report of Chamber of Commerce Tree Planting Committee

(Article 4 - Appropriation \$300.00 voted)

Receipts

Appropriation Participation	\$300.00 256.00
Payments	
Phone calls	\$ 4.00
Fertilizer	7.50
Checking and postage	.30
R. Monahan, trees (72)	416.00
Totals	
Totais	\$556.00
	\$427.80

			+
	fertilization & care		128.20
(Cash on hand	\$ 4.00		
Cash in bank*	124.20	\$128.20)	

*Meredith Village Savings Bank Passbook #34036 Submitted by:

L. M. Young, Chairman Tree

Planting Committee

Following the Town Meeting vote, the Committee, consisting of Cutting Hughes, Abner Waldo, Margaret Whitcomb, Maude Bastow, Arthur Dicey, Sr., George Ober, Jr. and L. M. Young, met four different times for conference. Detail canvassing and inspection was done by Abner Waldo and Cutting Hughes, assisted by Arthur Dicey. To Mr. Waldo goes the credit for procuring the trees and supervising the plantings. No small job, when it is considered a total of 72 trees were planted this year.

From our small beginnings in 1965 when the Tree Committee initiated its program and sold outright 26 trees, this brings our total trees planted to 98!

This has been a fine working committee, voluntarily giving pleasure to Ashland residents for years to come.

Lillian M. Young Jan. 5, 1968

Report of Forest Fire Warden and District Chief

After several successive years of drought, the rains of 1967 came as a welcome change. Our record of the past fire season is good. Our thanks to all who contributed to achieve this good record. Continued improvement in the accurate, prompt detection and rapid, effective suppression action can help to maintain this good, worthwhile record even though we do not have an abundance of rain as in the fire season of 1967.

It will help if we follow these simple suggestions:

- 1. No burning of debris and waste between the hours of 9:00 a.m. and 5:00 p.m. and then only with a written permit from the Forest Fire Warden.
- 2. Take debris and waste to the town dump.
- 3. Maintain a clean, safe dump.
- 4. Keep matches away from young children.
- 5. Be sure matches and smoking material are dead out when we discard them.
- 6. Set a good example for others in fire prevention.

Number	of	Fires	&	Acres	Burned	in	1967
State					408		520
District					34		12
Town					3		Spot

District Chief: Herbert C. Hartwell, Jr. Warden: Homer N. Young

DETAILED INVENTORY

of the

TOWN OF ASHLAND

New Hampshire

NOTE * Veterans' Exemption \$1,000.

** Veterans' Exemption \$2,000.

For the Year Ending **DECEMBER 31, 1967**

Owner and Description		Net Assessible	
Abear, Ronald & Marcelle House, 20 Acres Land			
Thompson St.	\$ 6,660	\$ 6,660. \$	319.68
House and Land - Thompson St.	\$,530.		409.44
Addison, Clarence & Harriet	0,000.	0,000.	100111
House, Garage, Sheds & Land			
Collins St.	5.310.	5,310.	254.88
Aldrich, Dwight H. & Elizabeth	0,0200	-,	
304 Water St Wakefield, Mass.			
House, 2-Car garage & Land			
River St.	8,370.	8,370.	401.76
Alvord, Mrs. Buell	,		
House, Garages, Shed,			
Pump Hse. & Land - 192 Acres			
N. Ashland Rd.	29,030.	29,030.	1,393.44
Amsden, Orin H. & Elsie G.			
RFD, Ashland			
2 Camps & 90 Acres - Amsden Rd.	1,290.	1,290.	61.92
Amsden, Robert			
House, Barn, Sheds & Land			
N. Main	5,660.	5,660.	271.68
Anderson, Barbara			
3 Russell St Plymouth, N. H.			
Unfinished House & Land			
Thompson St.	1,500.	1,500.	72.00
Avery, Bernard & Christine			
Cottage & 150' frontage - Little Squan	n 13,000.	13,000.	624.00
House, Shed, Barn, Garage & 3 Acres	10.000	10.000	
S. Main	13,090.		628.32
1 3/10 Acres - S. Main	110.	110.	5.28
Ash, Carroll & Laetitia * House, Garage & Land			
Prospect	5 450	4 450	213.60
Ashland Lumber Company	5,450.	4,450.	213.00
Office Bldg.; 4 Sheds & Land			
N. Main St.	8,000.	8,000.	384.00
Stock-in-trade	13,033.	· ·	625.58
Ashland Citgo Station (R. Knowlton)	10,000.	10,000.	020.00
Stock-in-trade	540.	540.	25.92
Atkinson Oil Co.			
1016 Union Ave., Laconia			
(3) Pumps	450.	450.	21.60
Ashland Paper Mills, Inc.			
Mills, Machinery and Land	121,658.	121,658.	5,839.59
Stock-in-trade	52,150.	52,150.	2,503.20

	Total		Amount
Owner and Description	Valuation	Assessible	Tax
Austin, James			
Drugstore and Land - Main St.	15,440.	15,440.	741.12
Stock-in-trade	9,685.	9,685.	464.88
House, Barn & Land - Depot St.	7,500.	7,500.	360.00
House & Land - Winter St.	1,000.	1,000.	48.00
Trailer - Rear of Drugstore	1,400.	1,400.	67.20
Avery, Annie *			
House, Shed and Land - 78 Acres			
S. Main	5,736.	4,736.	227.33
Andrejkovics, Stephen			
397 Upland St Westbury, N.Y.			
Cottage & 50' Frontage			
Little Squam	8,930.	8,930.	428.64
Avery, Harold K. & Faye E. *			
House, Garage & Land - S. Main	5,450.	4,450.	213.60
Avery, Delbert & Harriet			
Newport, N. H.			
House, Barn & Land - S. Main	6,750.	6,750.	324.00
Avery, Raymond			
House, Shed & Land - S. Main	3,230.	3,230.	155.04
Avery, Richard S.			
RFD, Ashland			44.04
Land, 13 Acres - Winona Rd.	230.	230.	11.04
43 Acres Land - Old Rte. 3	2,680.	2,680.	128.64
Ayer, Helen F.			
16 Pleasant St., Plymouth			0 - 11
30 Acres Land - Off Rte. 3	2,030.	2,030.	97.44
Baert, James & Doris			
House, Garage and Land - Leavitt Hill		10 500	F00.05
65 Ft. Frontage - Little Squam	10,589.	10,589.	508.27
Bailey, William	15 000	15 000	010.00
Stock-in-trade	17,000.	17,000.	816.00
Baker, Delia *	F 800	(000	0.07 0.0
House & Land - Hill St.	5,320.	4,320.	207.36
Baker, Harold P. & Marion B. *			
House, Garage, Tool House & Land	0.000	7 690	905 00
No. Main St.	8,620.	7,620.	365.76
Baker, Matthew B. & Maude H.			
House, Garage, Shed & Land Glove St.	1 9 1 0	4,240.	203.52
	4,240.	4,240.	205.02
Baker, Richard & June *	5,000.	4,000.	192.00
House, Garage & Land - School St.	5,000.	4,000.	192.00
Balestra, Louis J. & Mildred J.			
93 Scribner Rd., Fremont, N.H. Land - Sanborn Rd 25 Acres	250.	250.	12.00
Barney, Alice	200.	200.	12.00
5 Trailers - Mill St.	4 140	4,140.	198.72
o Trancio - Juni Du.	1,110.	1,170.	100.14

	Total	Net	Amount
Owner and Description	Valuation	Assessible	Tax
Barney, Alice			
Stock-in-trade	12,000.	12,000.	576.00
House, Store & Land - Mill St.	12,700.	12,700.	609.60
Land - Mill St.	350.	350.	16.80
Barney, Alice & Bruce, Robert Heirs			
House & Land - Mill St.	1,890.	1,890.	90.72
Bartlett, Jesse & Mary L. *			
House, Garage, Shed & Land			
Depot St.	5,530.	4,530.	217.44
Bartoszewicz, Fred J. & Helen A.			
83A Broadway, Chelsea, Mass.	1.055	1.055	04.00
Cottage & Land - River St.	1,975.	1,975.	94.80
Bastow, Mrs. Percy			
House, Garage & Barn	10 690	10 690	5 12. 64
Highland St. Batchelder, Henrietta	10,680.	10,680.	012.04
170 Lynn St., Peabody, Mass.			
House, Barn, Milkroom, Wagon shed			
500 Acres Land - Owl Brook Rd.	11,250.	11,250.	540.00
Batchelder, Henrietta M.	22,2001	11,2000	
House, Shed, Garage & Lean-to			
Owl Brook Rd.	8,090.	8,090.	388.32
Batchelder, Henrietta M.	-,		
426 Acres Land - No. Ashland Rd.	2,787.	2,787.	133.78
Bates, Henry C. & Phyllis F. *			
House, Shed & Land - Depot St.	5,490.	4,490.	215.52
Bavis, Clifton & Joyce			
House, Barn, Garage & Land			
River St.	13,380.		642.24
Land - River St.	200.	200.	9.60
Bavis, J. Clifton Heirs			
House, Shed & Land - River St.	6,520.	6,520.	312.96
Bavis, Deane C. & Austin, James			
House, Sheds & Land	0.000	0.000	410 70
River St. 7 Cabins - River St.	8,620.	8,620.	413.76
Bavis, Neale & Arlene	8,670.	8,670.	416.16
House & Land - Thompson St.	8,500.	8,500.	408.00
Beaman, Anna	0,000.	0,000.	400.00
House & Land - Depot St.	4,900.	4,900.	235.20
Beaman, Ralph J. & Jacklyn J.	1,000.	4,000.	200.20
House, Garage & Land			
Thompson St.	11,000.	11,000.	528.00
Bean, Richard & Mary			
House, Garage & Land			
R.F.D. Plymouth, Route 175	7,540.	7,540.	361.92

Beard, Carlton House, Shed, Barn & 3 Apts. So. Main St. 10,990. Beaton, William V, & Dorothy M. 81 Gardiner St., Lynn, Mass. Cottage & Land - River St. Bergeron, Raymond & Pauline * House, Barn & Land - Church St. 49 Upland Dr., W. Hartford, Com. Land - 68 Acres - No. Ashland Rd. 2,040. 2,040. 9 Upland Dr., W. Hartford, Com. Land - 68 Acres - No. Ashland Rd. 9 Upland Dr., W. Hartford, Com. Land - 68 Acres - No. Ashland Rd. 9 Upland Dr., W. Hartford, Com. Lawrence & Aura * House, Barn & Land Thompson St. 7,070. 6,278. 5,278. 9,420. 9,420. 9,420. 9,420. 9,420. 9,420. 9,420. 9,420. 9,420. 9,420. 9,420. 9,420. 9,420. 9,420. 9,420. 9,42.16 Biodeau, Helen 10,000. House, Barn & Land 1,300. 11,000. 11,300. 9,150. 11,30	Owner and Description		Net Assessible	
House, Shed, Barn & 3 Apts. 10,990. 10,990. 527.52 Beaton, William V. & Dorothy M. 81 Gardiner St., Lynn, Mass. 2,370. 2,370. 113.76 Bergeron, Raymond & Pauline * 4,920. 3,920. 188.16 Bergen, Elston Hunt III & Nancy W. 49 Upland Dr., W. Hartford, Conn. 4,920. 3,920. 188.16 Bergen, Elston Hunt III & Nancy W. 49 Upland Dr., W. Hartford, Conn. 2,040. 2,040. 97.92 Berry Irene M. * 6,278. 5,278. 253.34 Berry, Lawrence & Aura * 10,000. 10,000. 291.36 Bessom, Helen 10000. 9,420. 9,420. 452.16 Betexz, Antonio & Wahneta 9,420. 9,420. 452.16 Betexz, Antonio & Wahneta 10,000. 528.00 Bilheimer, Mary G. 11,300. 11,300. 542.40 Bildedeau, Alfred T. 10000. 528.00 80.00 Bilheimer, Mary G. 11,300. 11,300. 542.40 Bildedeau, Clara L. 10,260. 492.48 10.260. 492.48 Lot #A Land - So. Main St. 1,720. 10,260. 492.48<		,		
House, Shed, Barn & 3 Apts. 10,990. 10,990. 527.52 Beaton, William V. & Dorothy M. 81 Gardiner St., Lynn, Mass. 2,370. 2,370. 113.76 Bergeron, Raymond & Pauline * 4,920. 3,920. 188.16 Bergen, Elston Hunt III & Nancy W. 49 Upland Dr., W. Hartford, Conn. 4,920. 3,920. 188.16 Bergen, Elston Hunt III & Nancy W. 49 Upland Dr., W. Hartford, Conn. 2,040. 2,040. 97.92 Berry Irene M. * 6,278. 5,278. 253.34 Berry, Lawrence & Aura * 10,000. 10,000. 291.36 Bessom, Helen 10000. 9,420. 9,420. 452.16 Betexz, Antonio & Wahneta 9,420. 9,420. 452.16 Betexz, Antonio & Wahneta 10,000. 528.00 Bilheimer, Mary G. 11,300. 11,300. 542.40 Bildedeau, Alfred T. 10000. 528.00 80.00 Bilheimer, Mary G. 11,300. 11,300. 542.40 Bildedeau, Clara L. 10,260. 492.48 10.260. 492.48 Lot #A Land - So. Main St. 1,720. 10,260. 492.48<	Peand Carlton			
So. Main St. 10,990. 10,990. 527.52 Beaton, William V. & Dorothy M. 81 Gardiner St., Lynn, Mass. 2,370. 2,370. 113.76 Bergen, Raymond & Pauline * House, Barn & Land - Church St. 2,370. 2,370. 113.76 Bergen, Elston Hunt III & Nancy W. 49 Upland Dr., W. Hartford, Conn. 49.20. 3,920. 188.16 Berry Iselston Hunt III & Nancy W. 49 Upland Dr., W. Hartford, Conn. 2,040. 2,040. 97.92 Berry Lawrence & Aura * House, Barn & Land 7,070. 6,070. 291.36 House, Barn & Land 7,070. 6,070. 291.36 Bessom, Helen House, Barn, Shed & Land 9,420. 9,420. 452.16 Bettez, Antonio & Wahneta 9,420. 9,420. 452.16 Benvenue, Roland L. & Jeanne 391 Salem St., Lawrence, Mass. 2000. 6,000. 288.00 Bilheimer, Mary G. House, Garage & Land 11,300. 11,300. 542.40 Bilodeau, Alfred T. House, Shed, Barn & Land 50.00. 11,300. 542.40 Bilodeau, John A. & Annie S				
Beaton, William V. & Dorothy M. 81 Gardiner St., Lynn, Mass. Cottage & Land - River St. 2,370. 2,370. 113.76 Bergeron, Raymond & Pauline * House, Barn & Land - Church St. 4,920. 3,920. 188.16 Bergern, Elston Hunt III & Naney W. 49 Upland Dr., W. Hartford, Conn. 2,040. 2,040. 97.92 Berry Irene M. * 6,278. 5,278. 253.34 Berry, Lawrence & Aura * 1 1000. 6,070. 291.36 Bessom, Helen 1 49.20. 9,420. 452.16 Betes, Antonio & Wahneta 10,000. 11,000. 528.00 Bienvenue, Roland L. & Jeanne 391 Salem St., Lawrence, Mass. 6,000. 6,000. 288.00 Bilodeau, Alfred T. 1,300. 11,300. 542.40 Bilodeau, Alfred T. 1,300. 1,300. 542.40 Bilodeau, Glaraz L. 4,450. 4,450. 213.60 Bilodeau, Howard J. & Louise H. * 4,450. 4,450. 213.60 Bilodeau, John A. & Annie B. 390. 390. 18.72 Bilodeau, John A. & Annie B. 390. 390.		10.990	10 990	527 52
81 Gardiner St, Lynn, Mass. 2,370. 2,370. 113.76 Bergeron, Raymond & Pauline * House, Barn & Land - Church St. 4,920. 3,920. 188.16 Bergen, Elston Hunt III & Nancy W. 49 Upland Dr., W. Hartford, Conn. 2,040. 2,040. 97.92 Berry Irene M. * 6,278. 5,278. 253.34 Berry Irene M. * 6,278. 5,278. 253.34 Berry Lawrence & Aura * House, Barn & Land 7,070. 6,070. 291.36 Bessom, Helen 1 1,000. 11,000. 528.00 Bienvenue, Roland L. & Jeanne 391 Salem St. 11,000. 11,000. 528.00 Biheimer, Mary G. House, Garage & Land 11,000. 11,000. 528.00 Bihodeau, Alfred T. 6,000. 6,000. 288.00 Bilodeau, Alfred T. 1,300. 11,300. 542.40 Bilodeau, Clara L. House, Shed, Barn & Land 5.0 2.13.60 So. Main St. 1,720. 1,720. 82.56 Bilodeau, Howard J. & Louise H. * 4.450. 4.450. 213.60 Bilodeau, John A. & Annie B. 390.<		10,000.	10,000.	041.04
Cottage & Land - River St. 2,370. 2,370. 113.76 Bergeron, Raymond & Pauline * House, Barn & Land - Church St. 4,920. 3,920. 188.16 Bergen, Elston Hunt III & Nancy W. 49 Upland Dr., W. Hartford, Conn. 2,040. 2,040. 97.92 Berry Lame M. * House, & Land - Carr Ave. 6,278. 5,278. 253.34 Berry, Lawrence & Aura * House, Barn & Land 7,070. 6,070. 291.36 Bessom, Helen 10000. 11,000. 11,000. 528.00 Bienvenue, Roland L. & Jeanne 391 Salem St., Lawrence, Mass. 6,000. 6,000. 288.00 Bilheimer, Mary G. 11,300. 11,300. 542.40 Bilodeau, Alfred T. 11,300. 11,300. 542.40 Bilodeau, Clara L. House, Shed, Barn & Land 5.0 213.60 Bilodeau, Clara L. House & Land - No. Main St. 1,720. 1,720. 82.56 Bilodeau, John A. & Annie B. Bristol, N. H. 390. 390. 18.72 Bilodeau, John A. & Annie B. Bristol, N. H. 391. 24.50. 4450. 4450. Bilodeau, John A. & Annie B.<				
Bergeron, Raymond & Pauline * 4,920. 3,920. 188.16 Bergen, Elston Hunt III & Nancy W. 49 Upland Dr., W. Hartford, Conn. 2,040. 2,040. 97.92 Berry Irene M. * 6,278. 5,278. 253.34 Berry, Lawrence & Aura * 6,278. 5,278. 253.34 Berry, Lawrence & Aura * 6,278. 5,278. 253.34 Berry, Lawrence & Aura * 6,278. 5,278. 253.34 Bersy, Lawrence & Aura * 6,278. 5,278. 253.34 Bersy, Lawrence & Aura * 6,278. 5,278. 253.34 Bersy, Lawrence & Aura * 100use, Barn & Land 7,070. 6,070. 291.36 Bessom, Helen 9,420. 9,420. 452.16 Bettez, Antonio & Wahneta 11,000. 11,000. 528.00 Bilnewenue, Roland L. & Jeanne 391 Salem St. 6,000. 6,000. 288.00 Bilheimer, Mary G. 11,300. 11,300. 542.40 810deau, Alfred T. 11,300. 11,300. 542.40 Bilodeau, Clara L. 1000. 1,720. 1,720. 82.56 Bilodeau, Clara L. <td></td> <td>2,370</td> <td>2 370</td> <td>113.76</td>		2,370	2 370	113.76
House, Barn & Land - Church St. 4,920. 3,920. 188.16 Bergen, Elston Hunt III & Nancy W. 49 Upland Dr., W. Hartford, Conn. 2,040. 2,040. 97.92 Berry Irene M. * 6,278. 5,278. 253.34 House & Land - Carr Ave. 6,278. 5,278. 253.34 Berry, Lawrence & Aura * 6,278. 5,278. 253.34 Berry, Lawrence & Aura * 7,070. 6,070. 291.36 Bessom, Helen 7,070. 6,070. 291.36 House, Barn & Land 9,420. 9,420. 452.16 Bettez, Antonio & Wahneta 9,420. 9,420. 452.16 Bettez, Antonio & Wahneta 11,000. 11,000. 528.00 Bilneimer, Mary G. 11,300. 11,300. 542.40 Bilodeau, Alfred T. 11,300. 11,300. 542.40 Bilodeau, Clara L. 1,720. 1,720. 82.56 Bilodeau, Howard J. & Louise H. * 1,260. 10,260. 492.48 Lot # S. Hillside Ave. 390. 390. 18.72 Bilodeau, John A. & Annie B. Bristol, N. H. Store, 2 Apts. Building		2,010.	2,010.	110.10
Bergen, Elston Hunt III & Nancy W. 49 Upland Dr., W. Hartford, Conn. Land - 68 Acres - No. Ashland Rd. 2,040. 2,040. 97.92 Berry Irene M. * House & Land - Carr Ave. 6,278. 5,278. 253.34 Berry, Lawrence & Aura * House, Barn & Land 7,070. 6,070. 291.36 Bessom, Helen House, Barn, Shed & Land 9,420. 9,420. 452.16 Bettez, Antonio & Wahneta 11,000. 11,000. 528.00 Bienvenue, Roland L. & Jeanne 391 Salem St., Lawrence, Mass. 6,000. 6,000. 288.00 Bilheimer, Mary G. 11,300. 11,300. 542.40 Bilodeau, Alfred T. 11,300. 11,300. 542.40 Bilodeau, Clara L. 11,300. 11,300. 542.40 Bilodeau, Ghrage & Land 5.0 20.0 213.60 Bilodeau, Jired T. 11,300. 11,300. 542.40 Bilodeau, Clara L. 10.260. 492.48 20.0 Bilodeau, Garage & Land 8. 11,260. 10,260. 492.48 Louse, Shed, Barn & Land 390. <td></td> <td>4 920</td> <td>3.920.</td> <td>188.16</td>		4 920	3.920.	188.16
49 Upland Dr., W. Hartford, Conn. Land - 68 Acres - No. Ashland Rd. 2,040. 97.92 Berry Irene M. * 6,278. 5,278. 253.34 Berry, Lawrence & Aura * 6,278. $5,278.$ 253.34 Berry, Lawrence & Aura * 6,278. $5,278.$ 253.34 Berry, Lawrence & Aura * $1000000000000000000000000000000000000$		4,010.	0,020.	100,10
Land - 68 Acres - No. Ashland Rd. 2,040. 97.92 Berry Irene M. * House & Land - Carr Ave. 6,278. 5,278. 253.34 Berry, Lawrence & Aura * House, Barn & Land 7,070. 6,070. 291.36 Bessom, Helen 9,420. 9,420. 9,420. 452.16 Bettez, Antonio & Wahneta 9,420. 9,420. 452.16 Bettez, Antonio & Wahneta 11,000. 11,000. 528.00 Bienvenue, Roland L. & Jeanne 391 Salem St., Lawrence, Mass. 6,000. 6,000. 288.00 Bilheimer, Mary G. 11,300. 11,300. 542.40 Bilodeau, Alfred T. 11,300. 11,300. 542.40 Bilodeau, Clara L. 11,300. 11,300. 542.40 Bilodeau, Clara L. 11,300. 11,300. 542.40 Bilodeau, Clara L. 11,300. 11,300. 542.40 Bilodeau, Garage & Land 300. 11,720. 82.56 Bilodeau, Garage & Land 390. 11,260. 10,260. 492.48 Lot #S. Hillside Ave. 390. 390. 18.72 Bilodeau, John A				
Berry Irene M. * House & Land - Carr Ave. 6,278. 5,278. 253.34 Berry, Lawrence & Aura * Thompson St. 7,070. 6,070. 291.36 Bessom, Helen Thompson St. 7,070. 6,070. 291.36 House, Barn & Land 9,420. 9,420. 452.16 Bettez, Antonio & Wahneta 9,420. 9,420. 452.16 Bettez, Antonio & Wahneta 11,000. 11,000. 528.00 Bienvenue, Roland L. & Jeanne 391 Salem St., Lawrence, Mass. 6,000. 6,000. 288.00 Bilheimer, Mary G. 11,300. 11,300. 542.40 Bilodeau, Alfred T. 11,300. 11,300. 542.40 Bilodeau, Clara L. 11,300. 11,300. 542.40 Bilodeau, Clara L. 11,300. 11,300. 542.40 Bilodeau, Clara L. 11,300. 11,300. 142.40 Bilodeau, Clara L. 11,300. 11,300. 18.72 House & Land - No. Main St. 11,260. 10,260. 492.48 Lot #8 - Hillside Ave. 390. 390. 18.72 Bilodeau, John A. & Annie B.		2.040	2.040	97.92
House & Land - Carr Ave. 6,278. 5,278. 253.34 Berry, Lawrence & Aura * House, Barn & Land 7,070. 6,070. 291.36 Bessom, Helen 1000000000000000000000000000000000000		2,010.	2,010.	0110
Berry, Lawrence & Aura * House, Barn & Land Thompson St. 7,070. 6,070. 291.36 Bessom, Helen House, Barn, Shed & Land 9,420. 9,420. 452.16 Bettez, Antonio & Wahneta 9,420. 9,420. 452.16 Bettez, Antonio & Wahneta 10,000. 11,000. 528.00 Bienvenue, Roland L. & Jeanne 391 Salem St., Lawrence, Mass. 6,000. 6,000. 288.00 Bilheimer, Mary G. House, Garage & Land Depot St. 11,300. 11,300. 542.40 Bilodeau, Alfred T. House, Shed, Barn & Land 50. Main St. 1,720. 82.56 Bilodeau, Clara L. House, Shed, Barn & Land 50. 11,260. 10,260. 492.48 Lot #8 - Hillside Ave. 390. 390. 18.72 Bilodeau, John A. & Annie B. Bristol, N. H. Store, 2 Apts. Building 50. 390. 18.72 Bilodeau, Theodore J. House, Shed & Land 5,130. 5,130. 246.24 Bilodeau, Theodore F. & Mary F. House, Barn & Land - Mill St. 5,020. 5,020. 240.96 <t< td=""><td></td><td>6 278</td><td>5 278</td><td>253.34</td></t<>		6 278	5 278	253.34
House, Barn & Land Thompson St.7,070.6,070.291.36Bessom, Helen House, Barn, Shed & Land Sanborn Rd.9,420.9,420.452.16Bettez, Antonio & Wahneta House & Land - River St.11,000.11,000.528.00Bienvenue, Roland L. & Jeanne 391 Salem St., Lawrence, Mass. Cottage & Land - River St.6,000.6,000.288.00Bilheimer, Mary G. 		0,210.	0,210.	100.01
Thompson St. 7,070. 6,070. 291.36 Bessom, Helen House, Barn, Shed & Land 9,420. 9,420. 452.16 Bettez, Antonio & Wahneta 9,420. 9,420. 452.16 Bettez, Antonio & Wahneta 11,000. 11,000. 528.00 Bienvenue, Roland L. & Jeanne 391 Salem St., Lawrence, Mass. 6,000. 6,000. 288.00 Bilheimer, Mary G. 11,300. 11,300. 542.40 Bilodeau, Alfred T. 11,300. 11,300. 542.40 Bilodeau, Alfred T. 11,300. 11,300. 542.40 Bilodeau, Clara L. 11,200. 10,260. 492.48 Lou Se, Shed, Barn & Land 390. 390. 18.72 Bilodeau, Howard J. & Louise H. * 11,260. 10,260. 492.48 Lot #8 - Hillside Ave. 390. 390. 18.72 Bilodeau, John A. & Annie B. Store, 2 Apts. Building 5,130.				
Bessom, Helen House, Barn, Shed & Land 9,420. 9,420. 452.16 Bettez, Antonio & Wahneta 11,000. 11,000. 528.00 Bienvenue, Roland L. & Jeanne 391 Salem St., Lawrence, Mass. 6,000. 6,000. 288.00 Bilheimer, Mary G. 6,000. 6,000. 288.00 Bilodeau, Alfred T. 6,000. 11,300. 542.40 Bilodeau, Alfred T. 11,300. 11,300. 542.40 Bilodeau, Clara L. 11,300. 11,300. 542.40 Bilodeau, Clara L. 11,300. 11,300. 542.40 Bilodeau, Clara L. 1,720. 1,720. 82.56 Bilodeau, Howard J. & Louise H. * 4,450. 4,450. 213.60 Bilodeau, Howard J. & Louise H. * 11,260. 10,260. 492.48 Lot #8 - Hillside Ave. 390. 390. 18.72 Bilodeau, John A. & Annie B. 5,150. 9,150, 439.20 Bilodeau, Theodore J. 400.5 9,150. 9,150, 439.20 Bilodeau, Theodore J. 5,130. 5,130. 246.24 Bilodeau, Theodore F. & Mary F. 5,020.		7.070	6.070	291.36
House, Barn, Shed & Land 9,420. 9,420. 452.16 Bettez, Antonio & Wahneta 11,000. 11,000. 528.00 Bienvenue, Roland L. & Jeanne 391 Salem St., Lawrence, Mass. 6,000. 6,000. 288.00 Bilheimer, Mary G. House, Garage & Land 6,000. 6,000. 288.00 Bilheimer, Mary G. 11,300. 11,300. 542.40 Bilodeau, Alfred T. 1,300. 11,300. 542.40 Bilodeau, Clara L. 1,720. 1,720. 82.56 Bilodeau, Clara L. 1,720. 1,720. 82.56 Bilodeau, Howard J. & Louise H. * 4,450. 4,450. 213.60 Bilodeau, Howard J. & Louise H. * 390. 390. 18.72 Bilodeau, John A. & Annie B. 390. 390. 18.72 Bilodeau, John A. & Annie B. 390. 390. 18.72 Bilodeau, Theodore J. 9,150. 9,150. 439.20 Bilodeau, Theodore J. 5,130. 5,130. 246.24 Bilodeau, Theodore J. 5,020. 5,020. 240.96 Blake, Albert 5,020. 5,020. <td>-</td> <td>1,010.</td> <td>0,010.</td> <td>201.00</td>	-	1,010.	0,010.	201.00
Sanborn Rd. 9,420. 9,420. 452.16 Bettez, Antonio & Wahneta 11,000. 11,000. 528.00 Bienvenue, Roland L. & Jeanne 391 Salem St., Lawrence, Mass. 6,000. 6,000. 288.00 Bilheimer, Mary G. 6,000. 6,000. 288.00 Bilheimer, Mary G. 11,300. 11,300. 542.40 Bilodeau, Alfred T. 11,300. 11,300. 542.40 Bilodeau, Clara L. 11,300. 11,720. 82.56 Bilodeau, Clara L. 1,720. 1,720. 82.56 Bilodeau, Howard J. & Louise H. * 4,450. 4,450. 213.60 Bilodeau, Howard J. & Louise H. * 11,260. 10,260. 492.48 Lot #8 - Hillside Ave. 390. 390. 18.72 Bilodeau, John A. & Annie B. Bristol, N. H. Store, 2 Apts. Building So. Main St. 9,150. 9,150, 439.20 Bilodeau, Theodore J. House, Shed & Land Thompson St. 5,130. 5,130. 246.24 Bilodeau, Theodore P. & Mary F. 5,020. 5,020. 240.96 Blake, Albert 2,000. 2,000. 96.00 <td></td> <td></td> <td></td> <td></td>				
Bettez, Antonio & Wahneta 11,000. 11,000. 528.00 Bienvenue, Roland L. & Jeanne 391 Salem St., Lawrence, Mass. 6,000. 6,000. 288.00 Bilheimer, Mary G. 6,000. 6,000. 288.00 Bilheimer, Mary G. 11,300. 11,300. 542.40 Bilodeau, Alfred T. 11,300. 11,300. 542.40 Bilodeau, Alfred T. 11,300. 1,720. 82.56 Bilodeau, Clara L. 1,720. 1,720. 82.56 Bilodeau, Clara L. 4,450. 4,450. 213.60 Bilodeau, Howard J. & Louise H. * 11,260. 10,260. 492.48 Lot #8 - Hillside Ave. 390. 390. 18.72 Bilodeau, John A. & Annie B. Bristol, N. H. Store, 2 Apts. Building 5,130. 5,130. 246.24 Bilodeau, Theodore J. House, Shed & Land 5,130. 5,130. 246.24 Bilodeau, Theodore J. 5,020. 5,020. 240.96 Blake, Albert 5,020. 5,020. 240.96		0.420	9.420	459 16
House & Land - River St. 11,000. 11,000. 528.00 Bienvenue, Roland L. & Jeanne 391 Salem St., Lawrence, Mass. 6,000. 6,000. 288.00 Bilheimer, Mary G. House, Garage & Land 6,000. 6,000. 288.00 Bilheimer, Mary G. 11,300. 11,300. 542.40 Bilodeau, Alfred T. 11,300. 11,300. 542.40 Bilodeau, Clara L. 1,720. 1,720. 82.56 Bilodeau, Clara L. 4,450. 4,450. 213.60 Bilodeau, Howard J. & Louise H. * 4,450. 10,260. 492.48 Lot #8 - Hillside Ave. 390. 390. 18.72 Bilodeau, John A. & Annie B. Bristol, N. H. 50. 9,150. 9,150. 439.20 Bilodeau, Theodore J. House, Shed & Land 5,130. 5,130. 246.24 Bilodeau, Theodore J. 5,130. 5,130. 246.24 Bilodeau, Theodore P. & Mary F. 5,020. 5,020. 240.96 Blake, Albert 5,020. 2,000. 96.00		0,440.	0,420.	102.10
Bienvenue, Roland L. & Jeanne 391 Salem St., Lawrence, Mass. Cottage & Land - River St. 6,000. 6,000. 288.00 Bilheimer, Mary G. House, Garage & Land 11,300. 11,300. 542.40 Bilodeau, Alfred T. 11,300. 11,300. 542.40 Bilodeau, Alfred T. 1,720. 1,720. 82.56 Bilodeau, Clara L. 1,720. 1,720. 82.56 Bilodeau, Clara L. 4,450. 4,450. 213.60 Bilodeau, Howard J. & Louise H. * 4,450. 10,260. 492.48 Lot #8 - Hillside Ave. 390. 390. 18.72 Bilodeau, John A. & Annie B. Bristol, N. H. Store, 2 Apts. Building 5,130. 9,150, 439.20 Bilodeau, Theodore J. House, Shed & Land 5,130. 5,130. 246.24 Bilodeau, Theodore P. & Mary F. 5,020. 5,020. 240.96 Blake, Albert 2,000. 2,000. 96.00		11 000	11.000	528.00
391 Salem St., Lawrence, Mass. 6,000. 6,000. 288.00 Bilheimer, Mary G. 11,300. 11,300. 288.00 Bilheimer, Mary G. 11,300. 11,300. 542.40 Bilodeau, Alfred T. 11,300. 11,300. 542.40 Bilodeau, Alfred T. 1,720. 1,720. 82.56 Bilodeau, Clara L. 1,720. 1,720. 82.56 Bilodeau, Howard J. & Louise H. 4,450. 4,450. 213.60 Bilodeau, Howard J. & Louise H. * 11,260. 10,260. 492.48 Lot #8 - Hillside Ave. 390. 390. 18.72 Bilodeau, John A. & Annie B. Bristol, N. H. Store, 2 Apts. Building 50. 9,150. 9,150. 439.20 Bilodeau, Theodore J. House, Shed & Land 5,130. 5,130. 246.24 Bilodeau, Theodore J. 5,130. 5,130. 246.24 Bilodeau, Theodore P. & Mary F. House, Barn & Land - Mill St. 5,020. 240.96 Blake, Albert 5000. 2,000. 96.00		11,000.	11,000.	020.00
Cottage & Land - River St. 6,000. 6,000. 288.00 Bilheimer, Mary G. House, Garage & Land 11,300. 11,300. 542.40 Bilodeau, Alfred T. 1,720. 1,720. 82.56 Bilodeau, Clara L. 1,720. 1,720. 82.56 Bilodeau, Clara L. 4,450. 4,450. 213.60 Bilodeau, Howard J. & Louise H. * 11,260. 10,260. 492.48 Lot #8 - Hillside Ave. 390. 390. 18.72 Bilodeau, John A. & Annie B. 50. Main St. 9,150. 9,150. Bilodeau, Theodore J. 9,150. 9,150. 439.20 Bilodeau, Theodore J. 5,130. 5,130. 246.24 Bilodeau, Theodore P. & Mary F. 5,020. 5,020. 240.96 Blake, Albert 5,020. 5,020. 240.96				
Bilheimer, Mary G. House, Garage & Land Depot St. 11,300. 11,300. Bilodeau, Alfred T. House & Land - So. Main St. 1,720. 1,720. Bilodeau, Clara L. House, Shed, Barn & Land 213.60 Bilodeau, Howard J. & Louise H. * 4,450. 4,450. 492.48 Lot #8 - Hillside Ave. 390. 390. 18.72 Bilodeau, John A. & Annie B. Bristol, N. H. 5tore, 2 Apts. Building 5,130. 5,130. 246.24 Bilodeau, Theodore J. House, Shed & Land 5,020. 5,020. 240.96 Blake, Albert 5,000. 2,000. 96.00		6 000	6 000	200 00
House, Garage & Land 11,300. 11,300. 542.40 Bilodeau, Alfred T. 1,720. 1,720. 82.56 Bilodeau, Clara L. 1,720. 1,720. 82.56 Bilodeau, Clara L. 1,720. 1,720. 82.56 Bilodeau, Clara L. 4,450. 4,450. 213.60 Bilodeau, Howard J. & Louise H. * 4,450. 4,450. 492.48 Lot #8 - Hillside Ave. 390. 390. 18.72 Bilodeau, John A. & Annie B. 50. 80. 390. 18.72 Bilodeau, John A. & Annie B. 9,150. 9,150, 439.20 Bilodeau, Theodore J. 1000000000000000000000000000000000000		0,000.	0,000.	200.00
Depot St. 11,300. 11,300. 542.40 Bilodeau, Alfred T. 1,720. 1,720. 82.56 Bilodeau, Clara L. 1,720. 1,720. 82.56 Bilodeau, Clara L. 4,450. 4,450. 213.60 Bilodeau, Howard J. & Louise H. * 4,450. 4,450. 492.48 Lot #8 - Hillside Ave. 390. 390. 18.72 Bilodeau, John A. & Annie B. 50. 80. 80. 11,260. 10,260. 492.48 Lot #8 - Hillside Ave. 390. 390. 18.72 Bilodeau, John A. & Annie B. 50. 80. 11.720. 10,260. 492.48 Lot #8 - Hillside Ave. 390. 390. 18.72 Bilodeau, John A. & Annie B. 50. 80. 10.260. 492.48 Bilodeau, Theodore J. 50. 9,150. 9,150. 439.20 Bilodeau, Theodore J. 5,130. 5,130. 246.24 Bilodeau, Theodore P. & Mary F. 5020. 5,020. 240.96 Blake, Albert 5000. 2,000. 96.00	· · ·			
Bilodeau, Alfred T. 1,720. 1,720. 82.56 Bilodeau, Clara L. 1,000. 4,450. 213.60 Bilodeau, Howard J. & Louise H. * 11,260. 10,260. 492.48 Lot #8 - Hillside Ave. 390. 390. 18.72 Bilodeau, John A. & Annie B. 390. 390. 18.72 Bilodeau, John A. & Annie B. 390. 390. 18.72 Bilodeau, John A. & Annie B. 50. 9,150. 9,150, 439.20 Bilodeau, Theodore J. 1000000000000000000000000000000000000		11 900	11 200	549.40
House & Land - So. Main St. 1,720. 1,720. 82.56 Bilodeau, Clara L. House, Shed, Barn & Land 213.60 Bilodeau, Howard J. & Louise H. * 4,450. 4,450. 213.60 Bilodeau, Howard J. & Louise H. * 11,260. 10,260. 492.48 Lot #8 - Hillside Ave. 390. 390. 18.72 Bilodeau, John A. & Annie B. 390. 390. 18.72 Bilodeau, John A. & Annie B. 50. 9,150. 9,150, 439.20 Bilodeau, Theodore J. 9,150. 9,150, 439.20 Bilodeau, Theodore J. 5,130. 5,130. 246.24 Bilodeau, Theodore P. & Mary F. 1000000000000000000000000000000000000	-	11,500.	11,500.	042.40
Bilodeau, Clara L. House, Shed, Barn & Land So. Main St. 4,450. 4,450. 213.60 Bilodeau, Howard J. & Louise H. * House & Land - No. Main St. 11,260. 10,260. 492.48 Lot #8 - Hillside Ave. 390. 390. 18.72 Bilodeau, John A. & Annie B. Bristol, N. H. 500. 390. 18.72 Bilodeau, John A. & Annie B. Bristol, N. H. 500. 390. 18.72 Bilodeau, John A. & Annie B. Bristol, N. H. 500. 390. 18.72 Bilodeau, John A. & Manie B. Bilodeau, Theodore J. 390. 390. 18.72 Bilodeau, Theodore J. 5,130. 5,130. 246.24 Bilodeau, Theodore P. & Mary F. 5,020. 5,020. 240.96 Blake, Albert 5,020. 5,020. 240.96		1 790	1 790	82 56
House, Shed, Barn & Land 4,450. 4,450. 213.60 Bilodeau, Howard J. & Louise H. * 11,260. 10,260. 492.48 House & Land - No. Main St. 11,260. 10,260. 492.48 Lot #8 - Hillside Ave. 390. 390. 18.72 Bilodeau, John A. & Annie B. 50. 80. 390. 18.72 Bilodeau, John A. & Annie B. 50. 9,150. 9,150. 439.20 Bilodeau, Theodore J. 9,150. 9,150. 439.20 Bilodeau, Theodore J. 5,130. 5,130. 246.24 Bilodeau, Theodore P. & Mary F. 5,020. 5,020. 240.96 Blake, Albert 5,020. 5,020. 240.96		1,720.	1,720.	02.00
So. Main St. 4,450. 4,450. 213.60 Bilodeau, Howard J. & Louise H. * * 11,260. 10,260. 492.48 House & Land - No. Main St. 11,260. 10,260. 492.48 Lot #8 - Hillside Ave. 390. 390. 18.72 Bilodeau, John A. & Annie B. 390. 390. 18.72 Bilodeau, John A. & Annie B. 50. 50. 50. Bristol, N. H. 50. 9,150. 9,150. 439.20 Bilodeau, Theodore J. 9,150. 9,150. 439.20 Bilodeau, Theodore J. 5,130. 5,130. 246.24 Bilodeau, Theodore P. & Mary F. 5,020. 5,020. 240.96 Blake, Albert 5,020. 5,020. 240.96				
Bilodeau, Howard J. & Louise H. * House & Land - No. Main St. House & Land - No. Main St. Lot #8 - Hillside Ave. Bilodeau, John A. & Annie B. Bristol, N. H. Store, 2 Apts. Building So. Main St. 9,150. 9,130.		4 450	4 450	919 60
House & Land - No. Main St. 11,260. 10,260. 492.48 Lot #8 - Hillside Ave. 390. 390. 18.72 Bilodeau, John A. & Annie B. 390. 390. 18.72 Bilodeau, John A. & Annie B. 50. 390. 18.72 Bilodeau, John A. & Annie B. 9,150. 9,150. 9,150. Bristol, N. H. 50. 9,150. 9,150. 439.20 Bilodeau, Theodore J. 9,150. 9,150. 439.20 Bilodeau, Theodore J. 5,130. 5,130. 246.24 Bilodeau, Theodore P. & Mary F. 100. 10.00000000000000000000000000000000000		4,400.	4,400.	210.00
Lot #8 - Hillside Ave. 390. 390. 18.72 Bilodeau, John A. & Annie B. Bristol, N. H. Store, 2 Apts. Building 390. 439.20 Bilodeau, Theodore J. 9,150. 9,150. 9,150, 439.20 Bilodeau, Theodore J. 5,130. 5,130. 246.24 Bilodeau, Theodore P. & Mary F. 5,020. 5,020. 240.96 Blake, Albert 2,000. 2,000. 96.00		11.900	10.960	409.49
Bilodeau, John A. & Annie B. Bristol, N. H. Store, 2 Apts. Building So. Main St. 9,150. 9,150, 439.20 Bilodeau, Theodore J. House, Shed & Land Thompson St. 5,130. 5,130. 246.24 Bilodeau, Theodore P. & Mary F. House, Barn & Land - Mill St. 5,020. 5,020. 240.96 Blake, Albert 2,000. 2,000. 96.00				
Bristol, N. H. Store, 2 Apts. Building So. Main St. 9,150. 9,150, 439.20 Bilodeau, Theodore J. House, Shed & Land Thompson St. 5,130. 5,130. 246.24 Bilodeau, Theodore P. & Mary F. House, Barn & Land - Mill St. 5,020. 240.96 Blake, Albert 2,000. 2,000. 96.00		390.	590.	10.74
Store, 2 Apts. Building 9,150. 9,150, 439.20 Bilodeau, Theodore J. 1000000000000000000000000000000000000				
So. Main St. 9,150. 9,150, 439.20 Bilodeau, Theodore J.				
Bilodeau, Theodore J. House, Shed & Land Thompson St. 5,130. 5,130. 246.24 Bilodeau, Theodore P. & Mary F. House, Barn & Land - Mill St. 5,020. 5,020. 240.96 Blake, Albert Stock-in-trade 2,000. 2,000. 96.00		0.150	0.150	420.90
House, Shed & Land 5,130. 5,130. 246.24 Bilodeau, Theodore P. & Mary F. 5,020. 5,020. 240.96 Blake, Albert 5,020. 2,000. 2,000. 96.00		9,150.	9,100,	459.20
Thompson St. 5,130. 5,130. 246.24 Bilodeau, Theodore P. & Mary F. -				
Bilodeau, Theodore P. & Mary F. House, Barn & Land - Mill St.5,020.5,020.240.96Blake, Albert Stock-in-trade2,000.2,000.96.00		F 190	E 190	946 94
House, Barn & Land - Mill St. 5,020. 5,020. 240.96 Blake, Albert 5000. 2,000. 96.00		5,130.	9,130.	240.24
Blake, Albert 2,000. 2,000. 96.00		5 000	5 000	940.00
Stock-in-trade 2,000. 2,000. 96.00	· ·	5,020.	5,020.	240.90
		0.000	9.000	06.00
Garage & Snop - Cottage St. 1,004. 1,004. 48.19			· ·	
	Garage & Shop - Cottage St.	1,004.	1,004.	40.19

Owner and Description		Net Assessible	
Blake, Margaret			
House & Land - Cottage St.	6,126.	6,126.	294.05
Blake, Warren & Lillian			
Cottage & 65 ft. frontage Little Squam Lake	6,197.	6,197.	297.46
Blanchard, Gerald & Carole	0,1011	0,1011	201110
House, Garage & Land - Mill St.	3,270.	3,270.	156.96
Blenkhorn, Carl F.			
168 Hilltop St., Milton, Mass.			
Cottage & 100 ft. frontage	0.900	0.900	202.40
Little Squam Lake Blenkhorn, Frederick	8,300.	8,300.	398.40
2526 S. Peninsula Dr., Daytona Beach,			
Florida			
Cottage & 100 ft. Frontage			
Little Squam Lake	8,250.	8,250.	396.00
Blow, Paul R. & Ruth G. *			
House, Apt. Shed & Barn & Land			
Highland St.	12,190.	11,190.	537.12
Boisvert, Alma			
House, Barn, Bait, Poultry House &			
Land Thompson St	C C 2 0	C (00	990.04
Thompson St. Boisvert, Arthur L. & Elizabeth A. *	6,680.	6,680.	320.64
3 Apt. House, Cottage & Barn			
N. Main	7,500.	7,500.	360.00
House, Shed & Land - River St.	5,000.	4,000.	192.00
Stock-in-trade	500.	500.	24.00
Cottage & Land - River St.	750.	750.	36.00
2 Tenement House &			
Land - Thompson St.	6,860.	6,860.	329.28
Boston & Maine Railroad			
150 Causeway St., Boston, Mass.	1.000	1 000	F0.00
Land - Depot St. Bouba, Joseph & Anna	1,060.	1,060.	50.88
11 Kerry Lane, Nashua, N. H.			
Restaurant Bldg., 3 Cabins & 300 ft.			
frontage - Little Squam Lake	16,780.	16,780.	805.44
Boynton, Edward C.		, · · · · ·	
House & Land - So. Main St.	7,500.	7,500.	360.00
Boynton, Walter & Myrtle *			
House & Land - No. Main St.	4,970.	3,970.	190.56
Brace, Leonard T. & Shirley M. *			
House, Garage, Shed & Land Mill St.	5.070	4.070	105.96
Bragg, Robert L. & Shirley E. *	5,070.	4,070.	195.36
Marlette Mobilhome	1,500.	500.	24.00
	1,000.	000.	A1.00

Owner and Description		Net Assessible	
Brazeau, Alfred H. & Delcie A.			
House, Shed, Poultry House and Land			
Washington St.	6,560.	6,560.	314.88
Brock, Francis H. & Louise A.			
House, Shed, Garage and Land			
Highland St.	7,470.	7,470.	358.56
Brosius, Richard L. & Ona *			
House, Barn & Land - Winter St.	4,900.	3,900.	187.20
Brown, Edward & Josephine			
1 Acre Land - Thompson St.	750.	750.	36.00
1.7 Acres Land - Thompson St.	1,000.	1,000.	48.00
Brown, George I.			
% Herbert Noyes, Lakeport, N. H.			
House, Garage, Sheds & Land			
Carr Ave.	6,330.		303.84
Land - Carr Ave.	260.	260.	12.48
Brown, Howard R. *			
House, Sheds and Land	1.010	0.010	1 50.00
Winter St.	4,310.	3,310.	158.88
Brown, Robert *			
House, Garage, Breezeway and Land		7.000	00000
No. Main St.	8,000.	7,000.	336.00
Brown, Roger R. & Laura D.	4.900	4.900	004.40
House, Shed & Land - Winter St.	4,260.	4,260.	204.48
Brunt, George & Eva *			
House, Garage and Land Pleasant St.	7,930.	6,930.	332.64
House & Land - off Main St.	3,200.		153.60
Buckman, Harold V. & Brice B.	5,200.	3,200.	105.00
House, Shed, Barn & Land			
Depot St.	6,680.	6,680.	320.64
Brunt, Harold R. & Brenda	0,000.	0,000.	020.04
House and Land - So. Main St.	5,390.	5,390.	258.72
Brunt, William, Jr. *	0,000.	0,000.	200.12
House, Garage and Land			
River St.	3,930.	2,930.	140.64
Brunt, William, Sr. *	0,000.	_,	
House, Shed and Land			
So. Main St.	7,280.	6,280.	301.44
Brunt, Yvonne *	· ·	,	
House, Garage and Land			
River St.	4,530.	3,530.	169.44
Buettner, Charles A.			
1 Fox Lane, Lattingtown, N.Y.			
Cottage and Land			
No. Ashland Rd.	3,030.	3,030.	145.44

Owner and Description		Net Assessible	
Bump, Donald House, Sheds & Land - Depot St. Land - off Depot St. Land - Depot St. Burke, Raymond F. & Theda E.	5,870. 220. 250.	5,870. 220. 250.	281.76 10.56 12.00
House, Garage and Land Murray St.	4,510.	4,510.	216.48
Burns, Dorothy House and Land - Owl Brook Rd. Colachico, Albert J. and Goyette,	4,100.	4,100.	196.80
Donna E. 24 Dunelm Rd., Bedford, Mass. 100 Acres Land - Thompson St. Calley, Lester	2,020.	2,020.	96.96
Rte. #1, Ashland House, Shed & Garage Off Rte. 3 So. Calley, Roger W. & Pauline B. *	5,210.	5,210.	250.08
Unfinished House & Land Off Rte. 3	2,400.	1,400.	67.20
2 Cottages and 136 ft. Frontage Squam	10,450.	10,450.	501.60
Carter, Benjamin C. Plymouth Storehouse & Land - Collins St. Carter, Benjamin C. & Webster L. &	700.	700.	33.60
Maloney, Josephine C. 22 Chapel St., Bridgeport, Ct. House, Shed, Barn & Land Collins St. Cata Corporation 11 Redwood Rd., Newton Mass. 02159 House, Garage, Barn & 40 Acres land	·	3,180.	152.64
and 574 ft. Lake Frontage Little Squam	32,840.	32,840.	1,576.32
Central Motors, Inc. Stock-in-trade	30,000.	30,000.	1,440.00
Chaisson, Aurol & Florence * House, Garage-shop, Shed & 7 Acres Summer St. Chalbeck, Reynold P.	7,230.	6,230.	299.04
RFD 1, Box 271A, Manchester, N. H. Cottage & 125 ft. Frontage Little Squam Champney, Clifford & Lorraine	8,840.	8,840.	424.32
RFD #3, Plymouth Trailer and One Acre - N. Ashland	3,050.	3,050.	146.40

		Net	Amount
Owner and Description	Valuation	Assessible	Tax
Champney, Roger E. & Pauline B. RFD #3, Plymouth			
Two Acres Land - N. Ashland	100.	100.	4.80
Chase, Lillian			
86 Langdon St., Plymouth Land - N. Ashland Rd.	1.950	1 950	60.00
Cilley, John C. & Clara M. *	1,250.	1,250.	60.00
House, Garage, Shop, Pltry. Hse. &			
Land - North Ave.	5,260.	4,260.	204.48
Cilley, Olive	0,200.	1,0 00.	201.10
House, Barn, Sheds & Land - School St.	. 8,190.	8,190.	393.12
Cilley, Ralston K.	,	-,	
Apt. Bldg., Sheds, 3 Rm., Cottage &			
Land - Main St.	11,160.	11,160.	535.68
Cities Service Oil Co.	·	,	
P. O. Box 7656, Phila., Pa.,19101			
2 Gasoline Pumps and Tanks			
Main St.	300.	300.	14.40
Clark, Victor & Ruth			
House, Pltry. Hse. and 3 Acres			
River St.	3,380.	3,380.	162.24
Clark, Edward A.			
Box 1, N. Woodstock, N. H.			95 50
Land 62 1/2 Acres - N. Ashland	745.	745.	35.76
Claveau, Gustave House, Shed, Garage & Land - River St.	6,160.	6,160.	295.68
Comeau, Lena	0,100.	0,100.	499.00
House, Sheds & Land - Winter St.	4,240.	4,240.	203.52
Cooley, Bessie	-,440.	- , 2 +0.	200.01
House, Shed, Garage-Shed			
Thompson St.	6,110.	6,110.	293.28
Conway, James F. & Grace R.		,	,
Lowell, Mass.			
House, Sheds, Barn, Garage, Pump			
Hse., Pool and 38 Acres			
Owl Brook Rd.	15,000.	15,000.	720.00
Copenhaver, L. B. & Rosemary			
Cottage and 200 ft. Frontage			
Little Squam	11,825.	11,825.	567.60
Cote, John E. and Goud, Mabel	450	150	04.00
100 Acres Land - Collins St.	450.	450.	21.60
Cote, George T.	11 440	11 440	540 19
House and Land - N. Main Cote, John E.	11,440.	11,440.	549.12
House, Barn, Pltry. Hses. & Land			
Depot	6,210.	6,210.	298,08
Cote, John H.	0,210.	0,220.	200100
House, Shed, Barn & Land			
Cottage St.	6,920.	6,920.	332.16

Owner and Description		Net Assessible	
Owner and Description	v anannon	A336331016	1 0.0
Cote, Vincent *	0.400	F 400	0.00.00
House, Carport & Land - Winter St.	6,460.	5,460.	262.08
Crane, William A.			07.00
3 1/2 Acres Land	570.	570.	27.36
Lot - Highland St.	150.	150.	7.20
Cottage and Land - Highland	1,020.	1,020.	48.96
House, Sheds & 70 Acres - Highland	8,660.	8,660.	415.68
Land - River St.	300.	300.	14.40
Land - River St.	320.	320.	15.36
Barn, 85 1/2 Acres - both sides of			
Highland to Rte. 3 & Squam River	: 3,320.	3,320.	159.36
Well-house & 80 Acres - Highland St.			
to Rte. 3 & River	2,000.	2,000.	96.00
Crawford, Emma Heirs			
%J. M. Blake, Tilton, N. H.			
House and Land - Washington St.	4,530.	4,530.	217.44
Croft, Lorraine A.			
House, Barn & Land - Spring St.	4,930.	4,930.	236.64
Cross, Arthur *			
Trailer	1,000.		0
Cross, Lester O.			
House, Garages and Land - Cross Rd.	. 5,020.	5,020.	240.96
Cross, Richard & Gloria *			
House and Land - Thompson St.	6,370.	5,370.	257.76
Cross, Russell			
Land - off Rte. 3	100.	100.	4.80
Crowley, Carl E. & Grace E.			
House, Garage, Shed and Land			
S. Main	9,438.	9,438.	453.02
Shop and Land - S. Main	550.	550.	26.40
Crowley, R. Carlene			
98 Gardiner St., Hartford, CT.			
Cottage and 100' Frontage - Little			
Squam	11,800.	11,800.	566.40
Cummings, Arnold & Norma S. *	,0000		000110
House, Shed, Garage & Land			
Depot St.	7,060.	6,060.	290.88
Currier, Everett B. & Gladys	1,000.	0,000.	200.00
House and Land - Murray St.	5,030.	5,030.	241.44
Cushing, John J. & Jeanette A.	0,000.	0,000.	J11.11
50 Minot St., Lynn, Mass.			
Cottage and Land - River St.(Lot #14)	3,000.	3,000.	144.00
Lot $\#1$ - River St.	2,000.	2,000.	96.00
Cushing, Wallace C., Jr.	2,000.	2,000.	0.00
45 Merrill St., Plymouth, N. H.			
Cottage & 200 ft. Frontage Little			
Squam	8,480.	8,480.	407.04
	0,400.	0,400.	407.04

Owner and Description		Net Assessible	
	,	110000000000	1 000
Dama Charling			
Dame, Sherburne House, Garage, Shed and Land	•		
Winter St.	5,680.	5,680.	272.64
DeFigueredo, Nancy	5,000.	5,000.	212.04
House, Shed and Land - rear of			
Main St.	3,500.	3,500.	168.00
Dana, Donald & Evangeline	0,000.	0,000.	100.00
318 Earle Ave., Lynbrook, N. Y.			
Land - Route 175 - 7 Pines Lot	960.	960.	46.08
Danforth, Floyd and Virginia *			
House, Garage, Shed and Land			
School St.	5,190.	4,190.	201.12
Deachman, William			
House, Garage and Land			
Highland St.	9,140.	9,140.	438.72
Defosses, Philip & Rita *			
House, Shed and Land			
N. Hampton Rd.	2,380.	1,380.	66.24
Delory, William H.			
RFD 1, Ashland, N. H.			
House, Garage and Land - Sanborn Rd	. 6,410.	6,410.	307.68
Derosia, Leo			
Trailer and Land - No. Ashland	1,000.	1,000.	48.00
Dicey, Arthur R., Sr.			
House and Land - Winter St.	3,820.	3,820.	183.36
Dicey, George C.			-
House, Barn and Land - Glove St.	4,270.	4,270.	204.96
Dinger, Charles W.			
Tenement House and Land			011.01
No. Main St.	6,480.	6,480.	311.04
Dinger, Gilbert R.	1.150	1150	100.00
House, Shed and Land - Collins St.	4,150.	4,150.	199.20
Land - Collins St.	700.	700.	33.60
Dion, Lorenzo H. & Lola M. *	4 500	9 500	179.99
House, Barn and Land - Mill St.	4,590.	3,590.	172.32
Doggett, Edward N. & Joan Restaurant and Land - Main St.	2,500.	2,500.	120.00
Post Office Building - Main St.	2,500.	2,300.	999.36
Restaurant and Land - No. Main St.	6,980.	6,980.	335.04
House, Barn and Land - Highland St.	7,090.	7,090.	340.32
Lot #6 Dean Field - Hillside Ave.	430.	430.	20.64
Dow, Richard M. *	100.	400.	
House, Shop, Sheds and Land			
Summer St.	3,990.	2,990.	143.52
Dow, Charles	.,		
Star Rte., No. Sandwich, N. H.			•
House, Shed and Land - Winter St.	4,610.	4,610.	221.28

Owner and Description		Net Assessible	
Dow, Sam E. House, Barn and Land - Hill St. Downing, Roland C. & Janet L.	4,350.	4,350.	208.80
Campton, N. H. Land - River St.	500.	500.	24.00
Downing, Leslie M. House and Land - Rte. 175 Downing, Thomas	8,090.	8,090.	388 .32
Hudson, N. H. Cottage and Land - River St.	1,850.	1,850.	88.80
Drowne, Alton L. Hudson, N. H.	1.040	1.040	10.09
Camp and Land - Owl Brook Rd. Duclos, Doris A. & Joseph A. Tenement House, Sheds, Barn and	1,040.	1,040.	49.92
Land - No. Main St. Duclos, Leo J. & Adrienne M.	6,640.	6,640.	318.72
House and Land - Mill St. Dudley, Winston M.	2,380.	2,380.	1 14.24
3121 Bertis Dr., Sacramento, Calif. Cottage, Sheds and 50 ft. Frontage Little Squam Lake	6,910.	6,910.	331 .68
Duguay, Leonard & Margaret M. * Stock-in-trade	2,530.	2,530.	121.44
Tenement, Store, Garage,Sheds and Land - River St.	10,950.	9,950.	477.60
Duncklee, Mildred Land - No. Ashland Rd.	300.	300.	14.40
Dupuis, Edward N. & Dorothy Stock-in-trade House and Land - Hill St.	1,000. 9,630.	1,000. 9,630.	48.00 462.24
Eastman, Helen V. Heirs %Helen Smith, Box 77, Newfield, N.H			
Cottage, Sheds and Land - River St. Eastman, Malcolm C.	4,120.	4,120.	197.76
House, Garage, Barns, Shed and Land - River St. Eastman, Philip M., Jr. *	5,730.	5,730.	275.04
Land - River St. House, Garage and Land - No. Main St	1,275. . 10,400.	1,275. 9,400.	61.20 451.20
Eastman, Ruth M. House, Barn and Land - Glove St. Eastman, Thelma *	3,760.	3,760.	180.48
House, Garage and Land - River St. Emerson, Gertrude	4,313.	3,313.	159.02
Lincoln, N. H. Cottage and Land - River St.	4,200.	4,200.	201.60

	Total	Net	Amount
Owner and Description	Valuation	Assessible	Tax
Emerson, Harold *			
House, Barn, Shed and Land			
Thompson St.	6,810.	5,810.	278.88
Ernest, Susie	·	·	
House, Sheds and Land - Highland St	7,682.	7,682.	368.74
Evans, Albert, Jr. & Phyllis			
11 Duncklee St., Newton Highlands,			
Mass.			
Land - 120 ft. Frontage - Little			
Squam	3,600.	3,600.	172.80
Cottage and 100 ft. Frontage - Little			
Squam Lake	11,350.	11,350.	544.80
Forbes, J. Kenneth and Eleanor *			
House, Barn, Shed and Land			
Highland St.	8,580.	7,580.	363.85
Land - Gordon St.	250.	250.	12.00
Faulkner, James E., Jr. & Anna M.			
House, Shed and Land - Mill St.	3,790.	3,790.	181.92
Field, Logan S.			
6 Martin Rd., Weston, Mass.			
Cottage and 150 ft. Frontage - Little			
Squam Lake	10,830.	10,830.	483.26
First National Stores			
5 Middlesex Ave., Somerville, Mass.			100.00
Stock-in-trade	10,068.	10,068.	483.26
Fisher, Leroy E.			
RFD #3, Plymouth, N. H.			
House, Pens and Land		0 500	015 00
No. Ashland Rd.	6,570.	6,570.	315.36
Flanders, Charlie M. & Cynthia L.	5 000	r 000	059.44
House, Garage and Land - River St.	5,280.	5,280.	253.44
Flanders, Lawrence M. & Mary M.	0 500	C 500	312.00
House, Garage and Land - Carr Ave.	6,500.	6,500.	512.00
Fligg, Allen & Florence *	1 000	1,000.	48.00
Stock-in-trade - Mobil Station House, Shed and Land - Thompson St	1,000. 5,430.		212.64
Foley, Frank W. & Son, Inc.	. 9,490.	4,400.	414.04
48 Jackson St., Laconia, N.H. Filling Station and Land			
No. Main St.	5,580.	5,580.	267.84
House and Land - No. Main St.	2,080.	2,080.	99.84
Stock-in-trade	468.	468.	22.46
2 Gas Pumps	300.	300.	14.40
Forbes, Edward L. & Ruth W.	0001		
Acton, Mass.			
Land - So. Main St.	900.	900.	43.25
Forbes, Phyllis *			
Trailer and Land - So. Main St.	2,250.	1,250.	60.00
	_,,	_,	

Owner and Description		Net Assessible	Amount Tax
Forest Lands, Inc.			
% Wm. MacConnell			
51 Cottage St., Amherst, Mass.			
162 Acres Land - Lambert Rd.	1,180.	1,180.	56.64
Foster, E. Lorraine			
24 Prescott St., Cambridge, Mass.			
House and Land - Hillside Ave.	6,500.	6,500.	312.00
French, Elsie			
670 Prospect Ave., Hartford, Conn.			
House, Barn and Land			
Leavitt Hill Rd.	8,230.	8,230.	395.04
Frost, Merle E.			
House, Barn and Land - Pleasant St.	5,730.	5,730.	275.04
Forbes, Elsie A.	- 105	- 107	-
1/2 House, Shed and Land - Mill St.	1,465.	1,465.	70.32
Gallup Lumber Company			
Office Bldg., Garage, Mill Sheds & Land	10 740	10 740	000 50
	16,740.		803.52
Stock-in-trade	3,000.	3,000.	144.00
Galvin, Jeanne			
373 Farmington Ave., Hartford, Ct. Land - River St.	9.000	9.000	00.00
Gammons, Philip E. *	2,000.	2,000.	96.00
House, Shed, Barns & Land			
Highland St.	9,620.	8,620.	112 76
Stock-in-trade	750.	750.	413.76 36.00
Garrick, William H. & Mildred J. *	100.	150.	20.00
House, Barn & Land - Mill St.	5,540.	4,540.	217.92
Gilbert, Paul R.	0,040.	4,040.	411.04
RD 3, Box 226, Aberdine, Md.			
15 Acres Land - Owl Brook Rd.	460.	460.	22.08
Gilbert, Wilkin A.	2000	100.	42.00
House, Shed & 3 Acres Land			
Collins St.	1,870.	1,870.	89.76
Gillis, William	-,	-,	
89 Pearl St., Brookline 46, Mass.			
Cottage, Shed, Garage & 125 ft.			
Frontage - Little Squam Lake	9,940.	9,940.	477.12
Gilman, Martin A.		·	
56 Bloomfield St., Lexington, Mass.			
175 Acres Land - Sanborn Rd.	790.	790.	37.92
Gilpatrick, Vera F.			
RFD #3 Plymouth			
House, Sheds, Garage & Land			
N. Ashland Rd.	2,430.	2,430.	116.64
Gingras, Hiram F. & Leo R. *			
House, Shed & Land - Mill St.	5,460.	4,460.	214.08

	Total	Net	Amount
Owner and Description	Valuation	Assessible	Tax
Glidden, John E. & Marjorie			
House, Shed, Garages & 159 1/2 Acres			
Highland	10,690.	10,690.	513.12
Glidden, John E.			
Storehouse - Reed's Rd.	2,280.	2,280.	109.44
Glidden, Lawson W.			
Land and Barn - Route 3	360.	360.	17.28
House, Sheds, Barn & 35 Acres			
Highland	15,490.	15,490.	743.52
Ski-tow, Sheds, Barn & 22 Acres			
Highland	2,540.	2,540.	121.92
House, Shed, Barn & 5 Acres			
Highland	8,850.		424.80
14 Cows & 8 Neat Stock	4,100.	3,100.	148.80
10 Hens	28.	28.	0.00
Glidden, Thomas W. & Bobette Y.			
House and Land - N. Ashland	8,700.	8,700.	417.60
Goodwin, Leslie & Ruby *			
House, Sheds and Land (2 a.)			
N. Ashland	2,260.	1,260.	60.48
Goodwin Lester			
RFD Plymouth			1.00
One Acre Land - Airport Rd.	100.	100.	4.80
Goodwin, Ronald			0.50
Camp & Land - N. Ashland	140.	140.	6.72
Grandmont, Ethel	0.150	0.170	104.10
2-Tenement House & Land - off Mill St		2,170.	104.16
1/2 2 Tenement House - Mill St.	1,465.	1,465.	70.32
Graton, Arnold			
House, Shed, Garage and 1 1/2 Acres		15 910	791 00
Rte. 3 So.	15,310.	15,310.	734.88
Gray, Cyrus C. *	C 000	5 000	240.00
House, Shed & Land - Cross Rd.	6,000.	5,000. 0.	0.00
3 Cows	225.	0.	0.00
Greber, Amanda & Clemens			
House, Sheds, Barn & 2/3 Acre River St.	7,580.	7,580.	363.84
	1,000.	1,000.	000.04
Greenwood, Hazel 81 Durant St., Manchester, Ct.			
House and Land - School St.	4,190.	4,190.	201.12
Gregorovic, Rudy & Mary	4,100.	4,100.	201.12
14-14 30th Ave., Astoria, L.I., N.Y.	450.	450.	21.60
Grenier, Ronald R. & Leona R.	400.	100.	21.00
14 Maple St., Dover, N. H.			
100 ft. Frontage - Squam River	2,000.	2,000.	96.00
Griffin, Julia	2 ,000.	_,	
House, Shed & 69 Acres Land			
Leavitt Hill	5,890.	5,890.	282.72
	0,0001	.,	

Owner and Description		Net Assessible	Amount Tax
Grove-Rasmussen, Dr. M.			
50 Mt. Vernon St., Boston, Mass.		1 1 0 0	=0.00
Camp & 70 Acres - Lambert Rd. Guyotte, Alphonse & Dorothy	1,460.	1,460.	70.08
Barbershop, Apt. & Land - Main St.	3,080.	3,080.	147.84
Commercial Bldg Main St.	9,675.	9,675.	464.40
Guyotte, Erma S.			
House, Garage and Land - Hill St.	6,030.	6,030.	289.44
Guyotte, Howard A. & Irene Warehouse, Shed, Camera & Land			
Warehouse, Shed, Garage & Land Glove	2,200.	2,200.	105.60
Apt. House, Shed, Garage & Land	2,200.		100.00
Glove	7,280.	7,280.	349.44
Stock-in-trade	1,310.	1,310.	62.88
Guyotte, Howard J.			
2-Apt. House and Land - Highland St		4,060.	194.88
4.69 Acres - Thompson St.	2,500.	2,500.	120.00
Guyotte, Nelson S. & Mary L. House, Barn & Land - S. Main	5,350.	5,350.	256.80
Guyotte, Philip P. & Ruth A. *	0,000.	0,000.	200.00
Apt. House & Land - Pleasant	12,070.	12,070.	579.36
Apt. House, Shed, Garage & Land			
Mill	5,020.	4,020.	192.96
Stock-in-trade	200.	200.	9.60
Guyotte, Rose D.			
2-Apt. House & Land - Hill St.	6,760.	6,760.	324.48
Hall, Lewis P. 2 Camden Ave., Claremont, N. H.			
5 Acres - Washington St.	820.	820.	39.36
Haines, Archibald F.	020.	020.	00.00
House & Land - River St.	4,810.	4,810.	230.88
Hall, Charles G. Heirs			
House, Barn & Land - Spring St.	6,130.	6,130.	294.24
Hampshire Oil Co.			
Box 214, Laconia Station - Cor. of Main/Pleasant	19 200	10.900	F04 79
Hanson, Walter	12,390.	12,390.	594.72
Box 45, Beebe River			
Unfinished House & 5 Acres			
N. Ashland	800.	800.	38.40
Harlan, W. C.			
47 Valley Rd., Bronxville, N.Y.			
Cottage & 70 ft. Frontage - Squam River	0 550	0 550	151.00
Cottage & 66 ft. Frontage - Squam	3,570.	3,570.	171.3 6
River	1,507.	1,507.	72.34
	1,007.	1,001.	12.04

Owner and Description	Total Valuation	Net Assessible	Amount Tax
Ham Man Kanadh D			
Harr, Mrs. Kenneth E.			
5 Cyrus Pt. Lane, Bayville, L. I. N. Y 60 Acres Land - Owl Brook Rd.	500.	500.	24.00
Harriman, Albert J., Jr. & Shirley E. *		500.	24.00
House, Sheds, Garage & Land			
Depot St.	7,800.	6,800.	326.40
Harriman, James L.	1,000.	0,000.	020,10
Concord, N. H.			
Boathouse & Land 35 ft Frontage			
Squam River	520.	520.	24.96
Harriman, James T.	020.	0.20.	A 2100
House, Barn, Shed & Land - S. Main	4,760.	4,760.	228.48
Harris, Hilda	4,100.	-,,,,,,,,,,,,,,,,,,,,,,,,,,,,,,,,,,,,,,	100,10
130 Orenda Dr., Rochester 22, N.Y.			
Land - Highland St.	70.	70.	3.36
House, Barn, Shed & Land			0.00
Highland	9,180.	9,180.	440.64
Hartley, Eugene & Ruth	0,100.	0,2001	
54 Morningside Dr., New York, 25, N.	v		
House, Sheds & 149 Acres			
Leavitt Hill	5,030.	5,030.	241.44
Hartwell, Arthur	0,000.	0,0000	
9 Crescent Rd., Winchester, Mass.			
House, Shed, Barn & Land			
Highland St.	6,470.	6,470.	310.56
Hawkins, Rudell O. & Ramona M. *	•,	-,	
House, Barn & Land - Elm St.	5,150.	4,150.	199.20
Heath, Bernard H.	-,	_,	
1/2 House, Shed, Garage, Camp & 5			
Acres - River	2,520.	2,520.	120.96
1/2 Barn & 5 Acres - Thompson St.		320.	15.36
Heath, Guy H. & Evelyn B. *			
1/2 House, Shed, Garage, Camp & 5	5		
Acres - River	2,520.	2,520.	120.96
Trailer and Land - River St.	5,500.		216.00
Heath, Sarah	í.		
1/2 Barn & 5 Acres - Thompson St.	320.	320.	15.36
Hickey, Cedric & Lena *			
House, Shed & 1 1/2 Acres - Thomps	on 7,710.	6,710.	322.08
Hickman, J. Henry & Emily J.			
Boathouse and Land - 25 ft.			
Frontage - River St.	900.	900.	43.20
Higgins, Wayne G. & Evelyn			
House, Shed, Barns, Milk Rm., Garag	çe		
& 335 Acres - N. Ashland	11,250.	11,250.	540.00
Hill, Beatrice F.			
House, Garage & Land - River St.	7,570.	7,570.	363,36

Owner and Description		Net Assessible	
Hill, Virginia House and Land - N. Main	6,390.	6,390.	306.72
Hill, Walter W. & Edna C. Unfinished chalet and Land - River St	. 7,500.	7,500.	360.00
House and Land - Hillside Ave.	1,738.		83.42
Hiltz, Alan W. & Sylvia J.	1,100.	1,100.	00114
House and Land - River St.	9,500.	9,500.	456.00
Hiltz, Guy & Mabel	- ,	<i>.</i>	
Sales & Service Garage - N. Main	27,320.	27,320.	1,311.36
Hiltz, Herbert D. & Marguerite			
House, Garage and Land - Highland St	. 10,730.	10,730.	515.04
Hiltz, Willard			
Cottage and Frontage Squam River	3,400.	3,400.	163.20
House and Land - off Highland St.	6,500.	6,500.	312.00
Hinds, Clara M. *	0 500	F 700	000 44
House, Barn & Land - Thompson St.	6,780.	5,780.	277.44
Hinds, James C. *	. 4,820.	3,820.	183.36
House, Garage and Land - Depot St. Holland, Anna	. 4,020.	5,620.	100.00
120 Lake Shore Rd.,Brighton, Mass			
House, Barns and Land - Depot St.	7,920.	7,920.	380.16
Holman, Winfield H. & Verna M.	.,	.,	
House, Barn, Sheds, Garage & Land			
Winter	4,000.	4,000.	192.00
Holt, Ernest B. & Alma *			
House, Barn, Garage & 4 1/2 Acres			
S. Main	7,400.	6,400.	307.20
Howe, David P.			
20 Acres Sprout Land - Owl Brook	180.	180.	8.64
Howe, Willis C. Heirs	1 000	1 000	C1 00
Camp, Shed & 4 Acres - N. Ashland	1,290.	1,290.	61.92
Huckins, Herman A.	1,630.	1,630.	78.24
Barn and Land - Thompson St. House, Garage and Land - Thompson		7,760.	
Huckins, Milton	1 1,100.	1,100.	012.10
73 Acres Land - N. Ashland	1,610.	1,610.	77.28
Huckins, Stephen N. & Coralea U.	_,		
House, Shed & Land - N. Main	2,680.	2,680.	128.64
Huckins, Leroy			
House, Garage and Land - N. Main	6,210.	6,210.	298.08
Hughes, Bert K.			
House and Land - Thompson	2,440.	2,440.	117.12
Hughes, Gladys	0.000	0.000	100.04
House, Shed and Land - off School St	. 2,680.	2,680.	128.64
Hughes, Elmer C.			
Cabin Colony and Land - Little Squam Bridge	8,890.	8,890.	426.72
RFD #3, Plymouth	0,000.	0,000.	100.14
The most stricter			

Owner and Description	Total Valuation	Net Assessible	Amount Tax
Hughes, Francis E. & Vina S. *			
House, Barns and 110 Acres - Rte. 175	9,250.	8,250.	396.00
Hughes, Kendall L. & John C. *			
House, Garage and Land			
Thompson St.	10,500.	9,500.	456.00
Hughes, Melville & Romenia			
House, Barn, Shed and Land			
Highland	9,070.	9,070.	435.36
Burned House and Land - Highland St	. 1,900.	1,900.	91.20
Hughes,Richard *			
House, Barn, Shed and Land			
Highland	8,150.	7,150.	343.20
Hughes, Wayne L. & Olive *			
House, Garage and Land - School St.	4,385.	3,385.	162.48
Stock-in-trade	1,475.	1,475.	70.80
Hurme, Veikko, Dr.			
Cottage and 50 ft. Frontage - Little			
Squam	5,280.	5,280.	253.44
50 ft. Frontage - Little Squam	2,100.	2,100.	100.80
Hussey, John *		1 000	00.40
House, Shed and Land - Collins St.	2,800.	1,800.	86.40
Hutchins, Iva Heirs			
% Mrs. Hazel Dalton, Upton, Mass.	140	140	0.79
30 Acres -	140.	140.	6.72
Hutchins, Albert & Shirley	7.010	7 010	996 40
House and Land - Carr Ave.	7,010.	7,010.	336.48
Illsley, Russell & Rita *	C 000	= 000	240.00
House, Shed & Land - N. Main St.	6,000.	5,000.	240.00
Ingemi, Anthony F. & Marie			
128 Taylor Ave., Dedham, Mass.			
Cottage & Land, 124 ft. Frontage River St.	9,440.	9,440.	453.12
Inkel, Robert, Sr. & Shirley *	0,440.	0,110.	100.12
House, Barn and Land - Depot St.	4,580.	3,580.	171.84
Jackman, Richard *	4,000.	0,000.	111.01
House and Land - River St.	4,540.	3,540.	169.92
Johnson, Allevina, Mrs.	1,0 200	0,0 200	
Lovering St., Midway, Mass.			
House, Shed, Barn, Garage and Land			
Route 3 - South	9,500.	9,500.	456.00
Johnson, John		,	
Plymouth, N. H.			
Cottage, 50 ft. Frontage - Little Squan	n 5,020.	5,020.	240.96
Jones, Arthur			
House, Garage and Land - River St.	3,500.	3,500.	168.00
Johnson, Robert A . & Grace L.			
House, Sheds and Land - Highland St	t. 7 ,1 50.	7,150.	343.20

Owner and Description		Net Assessible	
Jordan, Clarence C. & Mary A. *			
House, Shed, Barn, Garage and Land			
Highland St.	8,260.	7,260.	348.48
Apt. House, Garage and Land			
Hill Terr.	8,150.	8,150.	391.20
Garage and Land - River St.	770.	770.	36.96
Joyce, Charles F. & Ruth S.	0 1 40	0.140	004 79
House, Shed and Land - Pleasant St.	6,140.	6,140.	294.72
Keane, Thomas F. & Bernice T. 102 Williams St., Chelsea, Mass., 02150			
House, Shed, Garage & Land	,		
Owl Brk. Rd.	3,590.	3,590.	172.32
Kelly, Donald	-,	-,	
Academy St., Laconia, N. H.			
House, Barn and Land - Washington St	t. 5,980.	5,980.	287.04
Kelly, John H. *			
RFD #3, Plymouth,N. H.			
House, Garage and Land - Rte. 175	8,940.	7,940.	381.12
Keniston, Harold			
RFD #3, Plymouth, N.H.	0.000	0.000	101.00
House, Shed & Land - No. Ashland	2,600.	2,600.	124.80
Keniston, Herman J. & Alice I. *			
House, Shed and Land Leavitt Hill	6 250	5 250	256.80
Kenyon, Everett & Carolyn	6,350.	5,350.	200.00
West Kingston, R. I.			
Cottage and Land - River St.	1,780.	1,780.	85.44
Kimball, Daniel L. & Madeline *	_,	_,	
House, Shed, Barn and Land			
Depot St.	4,830.	3,830.	183.84
Kimball, Edwin			
RFD #3, Plymouth, N. H.			
Land - Route 175	870.	870.	41.76
Kimball Roscoe C. & Gladys E. &			
Merrill, Leon, RFD #3, Plymouth, N.I		0.150	100.00
House, Shed and Land - Rte. 175 Kimball Boseco C & Cladva S &	2,150.	2,150.	103.20
Kimball, Roscoe C. & Gladys S. & Merrill, Leon			
Trailer - Rte. 175	1,400.	1,400.	67.20
House, Sheds, Barn, Garage and	1,400.	1,400.	01.20
Land	7,040.	7,040.	337.92
King, Charles & Estella R.	.,	.,	
House, Shed and Land - Thompson St	. 2,030.	2,030.	97.44
King, Wayne			
House, Barn and Land - No. Main St	. 8,120.	8,120.	389.76
Kloss, Anna A.			
54 Oakland St., Medford, Mass.	= 00.5	-	
House, Garage and Land - Rte. 3 South	h 7,620.	7,620.	365.76

	Total	Net	Amount
Owner and Description	Valuation	Assessible	Tax
·			
Knapp, Arthur J. & Ruth L.			
Holderness, N. H.			
Camp, Shed and Land - No. Main St.	2,000.	2,000.	96.00
House, Shed, Barn & Land - Spring St	*	· ·	150.24
Knowlton, Donald R. & Marjorie K. *	,	,	
House, Shed, Garage & Land			
Washington St.	8,490.	7,490.	359.52
Knowlton, Harold E., Sr. Heirs	,	,	
House and Land - Washington St.	2,950.	2,950.	141.60
Knowlton, Raymond L. & Helen P. *			
House, Barn and Land - Mill St.	5,150.	4,150.	199.20
House and Land - North Avenue	4,090.		196.32
LaBrique, Emma	.,		
House & Land - North Avenue	4,090.	4,090.	196.32
LaBrique, Merrick W. & Beverly Y. **	_,	,	
House, Shed & Land - Thompson St.	7,300.	5,300.	254.40
Drive-in Dairy Bar - River St.	3,860.	3,860.	185.28
LaDeau, Joseph & Lisa		<i>,</i>	
Plymouth, N. H.			
Land - No. Ashland Rd.	90.	90.	4.32
Lakes Region Chipping Corp.			
Old Route 3			
Stock-in-trade	1,000.	1,000.	48.00
Office, Shop, Garage , Washrm. &	,	í.	
Mill Bldg.	34,750.	34,750.	1,668.00
Lambert, Benjamin	· · · ·	í.	,
Lowell Rd., Westford, Mass.			
Cottage & 50 ft. Frontage			
Little Squam	5,300.	5,300.	254.40
Lambert, Frank	Í		
RFD, Ashland, N. H.			
Farm, Barn, Shed & Land			
Lambert Rd.	2,380.	2,380.	114.24
Lamond, Guy *	·	·	
House and Land - No. Main St.	5,580.	4,580.	219.84
Lamond, Josie	ŕ	·	
House, Shed, Garage & Land			
Depot St.	6,290.	6,290.	301.92
Landroche, Annie M.			
House, Sheds, and Land - River St.	3,930.	3,930.	188.64
Landroche, Harold *			
House, Sheds & Land - River St.	4,090.	3,090.	148.32
Landroche, Maxim R.		·	
Stock-in-trade	4,428.	4,428.	212.54
Store and Land - Main St.	17,180.		824.64
Landroche, Maxim R. & Madalene *			
House, Garage & Land - No. Main St.	7,820.	6,820.	327.36

Lane, George No. Woodstock, N. H. Cottage & Land - River St. 2,775. 2,775. 133.20 Latulippe, Rene & Dorothy * House & Land - No. Main St. 7,620. 6,620. 317.76 Leavitt, Guy L., Sr. Stock-in-trade 1,200. 1,200. 57.60 House, Shed, Barn and Land Cottage St. 6,820. 6,820. 327.36 Lehneman, James & Shirley Trailer & Land - Washington St. 4,000. 4,000. 192.00 Lifriere, Odile 69 Bronxville Rd., Bronxville, N. Y. House, Barn & Land - Wanter St. 5,580. 5,580. 267.84 Lombara, Julius M. & Sophie P. 893 Western Ave., Lynn, Mass. Lodge, Cottages & Land - River St. 10,170. 10,170. 488.16 Longley, Celestian Plymouth, N. H. House, Garage & Land - River St. 4,940. 4,940. 237.12 Lott, Donald & Rita RFD Plymouth, N. H. House, Shed & Land - No. Ashland Rd. 1,970. 1,970. 94.56 Lott, Willis * RFD, Plymouth, N. H. House, Shed, Trailer & Land No. Ashland Rd. 4,960. 3,960. 190.08 Lyford, Colby R. Cottage on B & M land - N. H. Rd. 950. 950. 45.60 House, Sheds & Land - Depot St. 5,190. 5,190. 249.12 House & Land - School St. 3,150. 3,150. 151.20 Cox Woodlot 200. 200. 9.60 Land - River St. 1,050. 1,050. 50.40 Lyford, Norman * House & Land - Highland St. 2,400. 1,400. 67.20 Lyford, Norman * House, Garage & Land - River St. 4,940. 1,400. 67.20 Lyford, Norman * House, Garage & Land - River St. 1,050. 1,050. 50.40 Lyford, Norman * House, Garage & Land - River St. 1,050. 1,050. 50.40 Lyford, Norman * House, Garage & Land - River St. 2,798. 2,798. 134.30 Lyublanovits, Josephine 2 Cabins - No. Main St. 2,798. 2,798. 134.30 Lyublanovits, Josephine Camps, Shed & Land - No. Main St. 2,145. 2,145. 102.96 House, Garage & Land - No. Main St. 2,145. 2,145. 102.96 House, Garage & Land - No. Main St. 2,145. 2,145. 102.96 Mabry, George H. 8528 Pleasant Pls. Rd, Towson 4, Md. Cottage & 200 ft. Frontage - Little Squam 10,700. 10,700. 513.60	Owner and Description		Net Assessible	
No. Woodstock, N. H. Cottage & Land - River St. 2,775. 2,775. 133.20 Latulippe, Rene & Dorothy * House & Land - No. Main St. 7,620. 6,620. 317.76 Leavitt, Guy L., Sr. Stock-in-trade 1,200. 1,200. 57.60 House, Shed, Barn and Land 6,820. 6,820. 327.36 Lehneman, James & Shirley Trailer & Land - Washington St. 4,000. 4,000. 192.00 Lifriere, Odile 69 Bronxville Rd, Bronxville, N.Y. House, Barn & Land - Winter St. 5,580. 5,580. 267.84 Lombara, Julius M. & Sophie P. 893 Western Ave., Lynn, Mass. 10,170. 10,170. 488.16 Longley, Celestian Plymouth, N.H. House & Land - No. Ashland Rd. 1,000. 1,000. 48.00 Lord, Winfield C. House, Shed & Land - No. Ashland Rd. 1,970. 1,94.56 10,170. 94.56 Lott, Willis * RFD, Plymouth, N. H. House, Shed, Trailer & Land No. Ashland Rd. 1,970. 1,94.56 Lott, Willis * RFD, Plymouth, N. H. 10,50. 5,190. 5,190. 1,510.20<	Lana Gaavea			
Cottage & Land - River St. 2,775. 2,775. 133.20 Latulippe, Rene & Dorothy * 10000 6,620. 317.76 House & Land - No. Main St. 7,620. 6,620. 317.76 Leavitt, Guy L., Sr. Stock-in-trade 1,200. 1,200. 57.60 House, Shed, Barn and Land Cottage St. 6,820. 6,820. 327.36 Lehneman, James & Shirley Trailer & Land - Washington St. 4,000. 4,000. 192.00 Lifriere, Odile 69 Bronxville Rd., Bronxville, N.Y. House, Barn & Land - Winter St. 5,580. 267.84 Lombara, Julius M. & Sophie P. 893 Western Ave., Lynn, Mass. Lodge, Cottages & Land - River St. 10,170. 10,170. 488.16 Longley, Celestian Plymouth, N.H. House, Garage & Land - River St. 4,940. 237.12 Lott, Winfield C. House, Shed & Land - No. Ashland Rd. 1,970. 1,970. 94.56 Lott, Willis * RFD Plymouth, N.H. House, Shed, Trailer & Land 1,960. 3,960. 190.08 Lyford, Colby R. Cottage on B & M land - N. H. Rd. 9,50.				
Latulippe, Rene & Dorothy * House & Land - No. Main St. 7,620. 6,620. 317.76 Leavitt, Guy L., Sr. Stock-in-trade 1,200. 1,200. 57.60 House, Shed, Barn and Land Cottage St. 6,820. 6,820. 327.36 Lehneman, James & Shirley Trailer & Land - Washington St. 4,000. 4,000. 192.00 Lifriere, Odile 69 Bronxville Rd., Bronxville, N.Y. House, Barn & Land - Winter St. 5,580. 5,580. 267.84 Lombara, Julius M. & Sophie P. 893 Western Ave., Lynn, Mass. Lodge, Cottages & Land - River St. 10,170. 10,170. 488.16 Longley, Celestian Plymouth, N.H. House & Land - No. Ashland Rd. 1,000. 1,000. 48.00 Lord, Winfield C. House, Garage & Land - River St. 4,940. 4,940. 237.12 Lott, Donald & Rita RFD Plymouth, N. H. House, Shed & Land - No. Ashland Rd. 1,970. 1,970. 94.56 Lott, Willis * RFD, Plymouth, N. H. House, Shed & Land - No. Ashland Rd. 1,970. 1,970. 94.56 Lott, Willis * RFD, Plymouth, N. H. House, Shed & Land - No. Ashland Rd. 1,970. 1,970. 94.56 Lott, Willis * RFD, Plymouth, N. H. House, Shed & Land - Depot St. 5,190. 5,190. 249.12 House & Land - School St. 3,150. 3,150. 151.20 Cox Woodlot 200. 200. 9.60 Land - River St. 1,050. 1,050. 50.40 Lyford, Norman * House, Garage & Land - River St. 6,960. 6,960. 334.08 Lyublanovits, Josephine 2 Cabins - No. Main St. 2,798. 2,798. 134.30 Lyublanovits, Josephine 2 Cabins - No. Main St. 2,145. 2,145. 102.96 House, Garage & Land - No. Main St. 2,145. 2,145. 102.96 House, Garage & Land - No. Main St. 2,145. 2,145. 102.96 House, Garage & Land - No. Main St. 2,145. 2,145. 102.96 House, Garage & Land - No. Main St. 2,145. 2,145. 102.96 House, Garage & Land - No. Main St. 2,145. 2,145. 102.96 House, Garage & Land - No. Main St. 2,145. 2,145. 102.96 House, Garage & Land - No. Main St. 2,145. 2,145. 102.96 House, Garage & Land - No. Main St. 10,850. 10,850. 520.80 Mabry, George H. 8528 Pleasant Pls. Rd., Towson 4, Md. Cottage & 200 ft. Frontage - Little		2 775	2 775	133 20
House & Land - No. Main St. 7,620. 6,620. 317.76 Leavitt, Guy L., Sr. Stock-in-trade 1,200. 1,200. 57.60 House, Shed, Barn and Land Cottage St. 6,820. 6,820. 327.36 Lehneman, James & Shirley Trailer & Land - Washington St. 4,000. 4,000. 192.00 Lifriere, Odile 69 Bronxville Rd., Bronxville, N.Y. House, Barn & Land - Winter St. 5,580. 5,580. 267.84 Lombara, Julius M. & Sophie P. 893 Western Ave., Lynn, Mass. 10,170. 10,170. 488.16 Lodge, Cottages & Land - River St. 10,170. 10,170. 488.16 Longley, Celestian Plymouth, N.H. House, Garage & Land - River St. 4,940. 237.12 Lott, Uonald & Rita RFD Plymouth, N.H. House, Shed, Trailer & Land No. Ashland Rd. 1,970. 94.56 Lott, Willis * RFD, Plymouth, N. H. House, Shed, Trailer & Land No. Ashland Rd. 1,970. 94.56 Lott, Willis * RFD, Plymouth, N. H. House, Sheds & Land - Depot St. 5,190. 5,190. 2,190. Lyford, Colby R. Cottage on B & M land - N. H. Rd.		2,110.	2,110.	100,00
Leavitt, Guy L., Sr. 5tock-in-trade 1,200. 1,200. 57.60 House, Shed, Barn and Land Cottage St. 6,820. 327.36 Lehneman, James & Shirley Trailer & Land - Washington St. 4,000. 4,000. 192.00 Lifriere, Odile 69 Bronxville Rd., Bronxville, N. Y. 69 Bronxville Rd., Bronxville, N. Y. 69 Bronzylle Rd., Bronxville, N. Y. 69 Bronzylle Rd., Bronxville, N. Y. House, Barn & Land - Winter St. 5,580. 5,580. 267.84 Lombara, Julius M. & Sophie P. 893 Western Ave., Lynn, Mass. 10,170. 10,170. 488.16 Longley, Celestian Plymouth, N. H. House, Garage & Land - River St. 1,000. 1,000. 48.00 Lord, Winfield C. House, Garage & Land - No. Ashland Rd. 1,070. 1,970. 94.56 Lott, Donald & Rita RFD Plymouth, N. H. House, Shed & Land - No. Ashland Rd. 1,970. 94.56 Lott, Willis * RFD, Plymouth, N. H. House, Shed & Land - No. H. Rd. 950. 45.60 House, Shed & Land - Depot St. 5,190. 5,190. 249.12 House & Land - School St. 3,150. 151.20 Cox Woodlot 200.		7.620.	6.620.	317.76
Stock-in-trade 1,200. 1,200. 57.60 House, Shed, Barn and Land Cottage St. 6,820. 6,820. 327.36 Lehneman, James & Shirley Trailer & Land - Washington St. 4,000. 4,000. 192.00 Lifriere, Odile 69 Bronxville Rd, Bronxville, N.Y. House, Barn & Land - Winter St. 5,580. 5,580. 267.84 Lombara, Julius M. & Sophie P. 893 Western Ave., Lynn, Mass. 10,170. 10,170. 488.16 Longley, Celestian Plymouth, N.H. House, Garage & Land - River St. 10,400. 4,940. 237.12 Lott, Donald & Rita RFD Plymouth, N.H. House, Garage & Land - No. Ashland Rd. 1,970. 1,976. 94.56 Lott, Willis * RFD Plymouth, N.H. House, Shed, Trailer & Land No. Ashland Rd. 4,960. 3,960. 190.08 Lyford, Colby R. Cottage on B & M land - N.H. Rd. 950. 45.60 House, Sheds & Land - Depot St. 5,190. 5,190. 5,190. 1,200. 1,400. 67.20 Lyford, Colby R. Cottage on B & M land - N.H. Rd. 950. 9.60 1,400.<		,,,,,,,,,,,,,,,,,,,,,,,,,,,,,,,,,,,,,,,	0,0201	
House, Shed, Barn and Land Cottage St. 6,820. 6,820. 327.36 Lehneman, James & Shirley Trailer & Land - Washington St. 4,000. 4,000. 192.00 Lifriere, Odile 69 Bronxville Rd., Bronxville, N. Y. House, Barn & Land - Winter St. 5,580. 5,580. 267.84 Lombara, Julius M. & Sophie P. 893 Western Ave., Lynn, Mass. 10,170. 10,170. 488.16 Longley, Celestian Plymouth, N. H. House, Garage & Land - River St. 1,000. 1,000. 48.00 Lord, Winfield C. House, Garage & Land - No. Ashland Rd. 1,970. 1,970. 94.56 Lott, Donald & Rita RFD Plymouth, N. H. House, Shed & Land - No. Ashland Rd. 1,970. 94.56 Lott, Willis * RFD, Plymouth, N. H. House, Shed, Trailer & Land No. Ashland Rd. 1,970. 1,970. 94.56 Lyford, Colby R. Cottage on B & M land - N. H. Rd. 950. 950. 45.60 House, Sheds & Land - Depot St. 5,190. 5,190. 249.12 House, Sheds & Land - Depot St. 3,150. 151.20 Cox Woodot 200. 9.60 Land - River St. 1,050. 1,050. 50.40 Lyford, Norma		1.200.	1.200.	57.60
Cottage St. 6,820. 6,820. 327.36 Lehneman, James & Shirley Trailer & Land - Washington St. 4,000. 4,000. 192.00 Lifriere, Odile 69 Bronxville Rd., Bronxville, N. Y. House, Barn & Land - Winter St. 5,580. 5,580. 267.84 Lombara, Julius M. & Sophie P. 893 Western Ave., Lynn, Mass. Lodge, Cottages & Land - River St. 10,170. 10,170. 488.16 Longley, Celestian Plymouth, N. H. House, Garage & Land - River St. 4,940. 4,940. 237.12 Lott, Donald & Rita RFD Plymouth, N. H. House, Shed & Land - No. Ashland Rd. 1,970. 1,970. 94.56 Lott, Willis * RFD, Plymouth, N. H. House, Shed, Trailer & Land No. Ashland Rd. 1,970. 1,94.56 Lyford, Colby R. Cottage on B & M land - N. H. Rd. 950. 950. 45.60 House, Sheds & Land - Depot St. 5,190. 5,190. 249.12 House, Sheds & Land - Depot St. 3,150. 151.20 Cox Woodlot 200. 9.60 Land - River St. 1,050. 1,050. 50.40		_,	_,	
Lehneman, James & Shirley Trailer & Land - Washington St. 4,000. 4,000. 192.00 Lifriere, Odile 69 Bronxville Rd., Bronxville, N. Y. House, Barn & Land - Winter St. 5,580. 5,580. 267.84 Lombara, Julius M. & Sophie P. 893 Western Ave., Lynn, Mass. 10,170. 10,170. 488.16 Longley, Celestian Plymouth, N. H. 10,000. 1,000. 48.00 Lord, Winfield C. House, Garage & Land - River St. 4,940. 237.12 Lott, Donald & Rita RFD Plymouth, N. H. House, Shed & Land - No. Ashland Rd. 1,970. 1,970. House, Shed & Land - No. Ashland Rd. 1,970. 1,970. 94.56 Lott, Willis * RFD, Plymouth, N. H. House, Shed, Trailer & Land No. Ashland Rd. 4,960. 3,960. 190.08 Lyford, Colby R. Cottage on B & M land - N. H. Rd. 950. 950. 45.60 House, Sheds & Land - Depot St. 5,190. 5,190. 249.12 House & Land - School St. 3,150. 151.20 Cox Woodlot 200. 200. 9.60 Land - River St. 1,050. 1,050. 1,050. 50.40 1.970. <td< td=""><td></td><td>6,820.</td><td>6,820.</td><td>327.36</td></td<>		6,820.	6,820.	327.36
Trailer & Land - Washington St. 4,000. 4,000. 192.00 Lifriere, Odile 69 Bronxville Rd., Bronxville, N.Y. House, Barn & Land - Winter St. 5,580. 5,580. 267.84 Lombara, Julius M. & Sophie P. 893 Western Ave., Lynn, Mass. 10,170. 10,170. 488.16 Longley, Celestian Plymouth, N.H. House & Land - No. Ashland Rd. 1,000. 1,000. 48.00 Lord, Winfield C. House, Garage & Land - River St. 4,940. 4,940. 237.12 Lott, Donald & Rita RFD Plymouth, N.H. House, Shed & Land - No. Ashland Rd. 1,970. 94.56 Lott, Willis * RFD, Plymouth, N.H. House, Shed, Trailer & Land No. Ashland Rd. 1,970. 94.56 Lyford, Colby R. Cottage on B & M land - N.H. Rd. 950. 950. 45.60 House, Sheds & Land - Depot St. 5,190. 5,190. 249.12 House & Land - School St. 3,150. 3,150. 151.20 Cox Woodlot 200. 200. 9.60 Lyford, Norman * House & Land - Highland St. 2,400. 1,400. 67.20 Lyford, Ralph House & Land - Highland St.		-,	-,	
Lifriere, Odile 69 Bronxville Rd., Bronxville, N. Y. House, Barn & Land - Winter St. 5,580. 5,580. 267.84 Lombara, Julius M. & Sophie P. 893 Western Ave., Lynn, Mass. Lodge, Cottages & Land - River St. 10,170. 10,170. 488.16 Longley, Celestian Plymouth, N. H. House & Land - No. Ashland Rd. 1,000. 1,000. 48.00 Lord, Winfield C. House, Garage & Land - River St. 4,940. 4,940. 237.12 Lott, Donald & Rita RFD Plymouth, N. H. House, Shed & Land - No. Ashland Rd. 1,970. 1,970. 94.56 Lott, Willis * RFD, Plymouth, N. H. House, Shed, Trailer & Land No. Ashland Rd. 4,960. 3,960. 190.08 Lyford, Colby R. Cottage on B & M land - N. H. Rd. 950. 950. 45.60 House, Sheds & Land - Depot St. 5,190. 5,190. 249.12 House & Land - School St. 3,150. 3,150. 151.20 Cox Woodlot 200. 200. 9.60 Land - River St. 1,050. 1,050. 50.40 Lyford, Norman * House & Land - Highland St. 2,400. 1,400. 67.20 Lyford, Ralph House, Garage & Land - River St. 6,960. 6,960. 334.08 Lyublanovits, Josephine 2 Cabins - No. Main St. 2,798. 2,798. 134.30 Lyublanovits, Josephine Camps, Shed & Land - No. Main St. 2,145. 2,145. 102.96 House, Garage & Land - No. Main St. 2,145. 2,145. 102.96 House, Garage & Land - No. Main St. 2,145. 2,145. 102.96 House, Garage & Land - No. Main St. 2,145. 2,145. 102.96 House, Garage & Land - No. Main St. 2,145. 2,145. 102.96 House, Garage & Land - No. Main St. 10,850. 10,850. 520.80 Mabry, George H. 8528 Pleasant Pls. Rd., Towson 4, Md. Cottage & 200 ft. Frontage - Little		4.000.	4.000.	192.00
69 Bronxville Rd., Bronxville, N.Y. House, Barn & Land - Winter St. 5,580. 5,580. 267.84 Lombara, Julius M. & Sophie P. 893 Western Ave., Lynn, Mass. 10,170. 10,170. 488.16 Longley, Celestian Plymouth, N. H. 1000. 1,000. 48.00 Lord, Winfield C. 4,940. 4,940. 237.12 Lott, Donald & Rita RFD Plymouth, N. H. 4000. 4,940. 237.12 Lott, Donald & Rita RFD Plymouth, N. H. 4000. 3,960. 190.08 Lott, Willis * RFD, Plymouth, N. H. 4,960. 3,960. 190.08 Lyford, Colby R. Cottage on B & M land - N. H. Rd. 950. 45.60 House, Sheds & Land - Depot St. 5,190. 5,190. 249.12 House & Land - School St. 3,150. 3,150. 151.20 Cox Woodlot 200. 9.60 2.400. 1,400. 67.20 Lyford, Norman * House & Land - Highland St. 2,400. 1,400. 67.20 Lyford, Norman * 10050. 1,050. 50.40 1.040. 67.20 Lyford, Ralph House & Land - Highland St.		-,		
House, Barn & Land - Winter St. 5,580. 5,580. 267.84 Lombara, Julius M. & Sophie P. 893 Western Ave., Lynn, Mass. Lodge, Cottages & Land - River St. 10,170. 10,170. 488.16 Longley, Celestian Plymouth, N. H. House & Land - No. Ashland Rd. 1,000. 1,000. 48.00 Lord, Winfield C. House, Garage & Land - River St. 4,940. 4,940. 237.12 Lott, Donald & Rita RFD Plymouth, N. H. House, Shed & Land - No. Ashland Rd. 1,970. 1,970. 94.56 Lott, Willis * RFD, Plymouth, N. H. House, Shed & Land - No. Ashland Rd. 1,970. 1,970. 94.56 Lott, Willis * RFD, Plymouth, N. H. House, Shed, Trailer & Land No. Ashland Rd. 1,970. 94.56 Lyford, Colby R. Cottage on B & M land - N. H. Rd. 950. 950. 45.60 House, Sheds & Land - Depot St. 5,190. 5,190. 249.12 House & Land - School St. 3,150. 151.20 00. 9.60 Land - River St. 1,050. 1,050. 1,060 1,040. 67.20 Lyford, Norman * House & Land - Highland St. 2,798.				
Lombara, Julius M. & Sophie P. 893 Western Ave., Lynn, Mass. Lodge, Cottages & Land - River St. 10,170. 10,170. 488.16 Longley, Celestian Plymouth, N. H. House & Land - No. Ashland Rd. 1,000. 1,000. 48.00 Lord, Winfield C. House, Garage & Land - River St. 4,940. 4,940. 237.12 Lott, Donald & Rita RFD Plymouth, N. H. House, Shed & Land - No. Ashland Rd. 1,970. 1,970. 94.56 Lott, Willis * RFD, Plymouth, N. H. House, Shed, Trailer & Land No. Ashland Rd. 4,960. 3,960. 190.08 Lyford, Colby R. Cottage on B & M land - N. H. Rd. 950. 950. 45.60 House, Sheds & Land - Depot St. 5,190. 5,190. 249.12 House & Land - School St. 3,150. 151.20 Cox Woodlot 200. 200. 9.60 Land - River St. 1,050. 1,050. 50.40 Lyford, Norman * House & Land - Highland St. 2,400. 1,400. 67.20 Lyford, Norman * House, Garage & Land - River St. 6,960. 6,960. 334.08 Lyublanovits, Josephine 2 Cabins - No. Main St. 2,798. 2,798. 134.30 Lyublanovits, Josephine Camps, Shed & Land - No. Main St. 2,145. 2,145. 102.96 House, Garage & Land - No. Main St. 10,850. 10,850. 520.80 Mabry, George H. 8528 Pleasant Pls. Rd., Towson 4, Md. Cottage & 200 ft. Frontage - Little		5,580.	5,580.	267.84
893 Western Ave., Lynn, Mass. Lodge, Cottages & Land - River St. 10,170. 10,170. 488.16 Longley, Celestian Plymouth, N. H. House & Land - No. Ashland Rd. 1,000. 1,000. 48.00 Lord, Winfield C. House, Garage & Land - River St. 4,940. 237.12 Lott, Donald & Rita RFD Plymouth, N. H. 490. 237.12 Lott, Donald & Rita 1,970. 1,970. 94.56 Lott, Willis * RFD Plymouth, N. H. 1,970. 1,970. 94.56 Lott, Willis * RFD, Plymouth, N. H. 1,970. 1,970. 94.56 Lott, Willis * RFD, Plymouth, N. H. 1,950. 3,960. 190.08 Lyford, Colby R. Cottage on B & M land - N. H. Rd. 950. 950. 45.60 House, Sheds & Land - Depot St. 5,190. 5,190. 249.12 House & Land - School St. 3,150. 1,51.20 Cox Woodlot 200. 200. 9.60 Land - River St. 1,050. 1,050. 50.40 Lyford, Norman * House & Land - Highland St. 2,400. 1,400. 67.20 Lyford, Ralph 10.85				
Lodge, Cottages & Land - River St. 10,170. 10,170. 488.16 Longley, Celestian Plymouth, N. H. House & Land - No. Ashland Rd. 1,000. 1,000. 48.00 Lord, Winfield C. House, Garage & Land - River St. 4,940. 4,940. 237.12 Lott, Donald & Rita RFD Plymouth, N. H. House, Shed & Land - No. Ashland Rd. 1,970. 1,970. 94.56 Lott, Willis * RFD, Plymouth, N. H. House, Shed, Trailer & Land 1,960. 3,960. 190.08 Lyford, Colby R. Cottage on B & M land - N. H. Rd. 950. 950. 45.60 House, Sheds & Land - Depot St. 5,190. 5,190. 249.12 House & Land - School St. 3,150. 151.20 Cox Woodlot 200. 200. 9.60 Land - River St. 1,050. 1,050. 50.40 Lyford, Norman * House & Land - Highland St. 2,400. 1,400. 67.20 Lyford, Ralph -				
Longley, Celestian Plymouth, N. H. House & Land - No. Ashland Rd. 1,000. 1,000. 48.00 Lord, Winfield C. House, Garage & Land - River St. 4,940. 4,940. 237.12 Lott, Donald & Rita RFD Plymouth, N. H. House, Shed & Land - No. Ashland Rd. 1,970. 1,970. 94.56 Lott, Willis * RFD, Plymouth, N. H. House, Shed, Trailer & Land No. Ashland Rd. 4,960. 3,960. 190.08 Lyford, Colby R. Cottage on B & M land - N. H. Rd. 950. 950. 45.60 House, Sheds & Land - Depot St. 5,190. 5,190. 249.12 House & Land - School St. 3,150. 3,150. 151.20 Cox Woodlot 200. 200. 9.60 Land - River St. 1,050. 1,050. 50.40 Lyford, Norman * House & Land - Highland St. 2,400. 1,400. 67.20 Lyford, Ralph House, Garage & Land - River St. 6,960. 6,960. 334.08 Lyublanovits, Josephine 2 Cabins - No. Main St. 2,798. 2,798. 134.30 Lyublanovits, Josephine Camps, Shed & Land - No. Main St. 10,850. 10,850. 520.80 Mabry, George H. 8528 Pleasant Pls. Rd., Towson 4, Md. Cottage & 200 ft. Frontage - Little		10,170.	10,170.	4 88.16
Plymouth, N. H. House & Land - No. Ashland Rd. 1,000. 1,000. 48.00 Lord, Winfield C. House, Garage & Land - River St. 4,940. 4,940. 237.12 Lott, Donald & Rita RFD Plymouth, N. H. House, Shed & Land - No. Ashland Rd. 1,970. 1,970. 94.56 Lott, Willis * RFD, Plymouth, N. H. House, Shed & Land - No. Ashland Rd. 1,970. 1,970. 94.56 Lott, Willis * RFD, Plymouth, N. H. House, Shed, Trailer & Land No. Ashland Rd. 4,960. 3,960. 190.08 Lyford, Colby R. Cottage on B & M land - N. H. Rd. 950. 950. 45.60 House, Sheds & Land - Depot St. 5,190. 5,190. 249.12 House & Land - School St. 3,150. 151.20 Cox Woodlot 200. 200. 9.60 Land - River St. 1,050. 1,050. 50.40 Lyford, Norman * House & Land - Highland St. 2,400. 1,400. 67.20 Lyford, Ralph E E 200. 2,00. 34.08 E 1,940. 67.20 Lyford, Ralph E E E 2,798.		í.		
House & Land - No. Ashland Rd. 1,000. 1,000. 48.00 Lord, Winfield C. House, Garage & Land - River St. 4,940. 237.12 Lott, Donald & Rita RFD Plymouth, N. H. House, Shed & Land - No. Ashland Rd. 1,970. 1,970. 94.56 Lott, Willis * RFD Plymouth, N. H. House, Shed, Trailer & Land No. Ashland Rd. 4,960. 3,960. 190.08 Lyford, Colby R. Cottage on B & M land - N. H. Rd. 950. 950. 45.60 House, Sheds & Land - Depot St. 5,190. 5,190. 249.12 House & Land - School St. 3,150. 151.20 Cox Woodlot 200. 200. 9.60 Land - River St. 1,050. 1,050. 50.40 Lyford, Norman * House & Land - Highland St. 2,400. 1,400. 67.20 Lyford, Norman * House, Garage & Land - River St. 6,960. 6,960. 334.08 Lyublanovits, Josephine 2 201. 2,798. 2,798. 134.30 Lyublanovits, Josephine Camps, Shed & Land - No. Main St. 2,145. 2,145. 102.96 House, Garage & Land - No. Main St. 10,850. <t< td=""><td></td><td></td><td></td><td></td></t<>				
Lord, Winfield C. House, Garage & Land - River St. 4,940. 4,940. 237.12 Lott, Donald & Rita RFD Plymouth, N. H. House, Shed & Land - No. Ashland Rd. 1,970. 1,970. 94.56 Lott, Willis * RFD, Plymouth, N. H. House, Shed, Trailer & Land No. Ashland Rd. 4,960. 3,960. 190.08 Lyford, Colby R. Cottage on B & M land - N. H. Rd. 950. 950. 45.60 House, Sheds & Land - Depot St. 5,190. 5,190. 249.12 House & Land - School St. 3,150. 3,150. 151.20 Cox Woodlot 200. 200. 9.60 Land - River St. 1,050. 1,050. 50.40 Lyford, Norman * House & Land - Highland St. 2,400. 1,400. 67.20 Lyford, Ralph House, Garage & Land - River St. 6,960. 6,960. 334.08 Lyublanovits, Josephine 2 Cabins - No. Main St. 2,798. 2,798. 134.30 Lyublanovits, Josephine Camps, Shed & Land - No. Main St. 10,850. 10,850. 520.80 Mabry, George H. 8528 Pleasant Pls. Rd., Towson 4, Md. Cottage & 200 ft. Frontage - Little		1,000.	1,000.	48.00
House, Garage & Land - River St. 4,940. 4,940. 237.12 Lott, Donald & Rita RFD Plymouth, N. H. House, Shed & Land - No. Ashland Rd. 1,970. 1,970. 94.56 Lott, Willis * RFD, Plymouth, N. H. House, Shed, Trailer & Land 1,960. 3,960. 190.08 Lyford, Colby R. 6 4,960. 3,960. 190.08 Lyford, Colby R. 6 5,190. 5,190. 249.12 House, Sheds & Land - Depot St. 5,190. 5,190. 249.12 House & Land - School St. 3,150. 3,150. 151.20 Cox Woodlot 200. 200. 9.60 Land - River St. 1,050. 1,050. 50.40 Lyford, Norman * 1,050. 1,050. 50.40 Lyford, Norman * 1,050. 1,400. 67.20 Lyford, Ralph 1 6,960. 6,960. 334.08 Lyublanovits, Josephine 2,798. 2,798. 134.30 Lyublanovits, Josephine 2,798. 2,798. 134.30 Lyublanovits, Josephine 2,145. 2,145. 102.96 <td< td=""><td></td><td>í.</td><td></td><td></td></td<>		í.		
Lott, Donald & Rita RFD Plymouth, N. H. House, Shed & Land - No. Ashland Rd. 1,970. 1,970. 94.56 Lott, Willis * RFD, Plymouth, N. H. House, Shed, Trailer & Land No. Ashland Rd. 4,960. 3,960. 190.08 Lyford, Colby R. Cottage on B & M land - N. H. Rd. 950. 950. 45.60 House, Sheds & Land - Depot St. 5,190. 5,190. 249.12 House & Land - School St. 3,150. 3,150. 151.20 Cox Woodlot 200. 200. 9.60 Land - River St. 1,050. 1,050. 50.40 Lyford, Norman * House & Land - Highland St. 2,400. 1,400. 67.20 Lyford, Ralph House, Garage & Land - River St. 6,960. 6,960. 334.08 Lyublanovits, Josephine 2 Cabins - No. Main St. 2,798. 2,798. 134.30 Lyublanovits, Josephine Camps, Shed & Land - No. Main St. 2,145. 2,145. 102.96 House, Garage & Land - No. Main St. 10,850. 10,850. 520.80 Mabry, George H. 8528 Pleasant Pls. Rd., Towson 4, Md. Cottage & 200 ft. Frontage - Little	· ·	4,940.	4,940.	237.12
RFD Plymouth, N. H. House, Shed & Land - No. Ashland Rd. 1,970. 1,970. 94.56 Lott, Willis * RFD, Plymouth, N. H. House, Shed, Trailer & Land No. Ashland Rd. 4,960. 3,960. 190.08 Lyford, Colby R. Cottage on B & M land - N. H. Rd. 950. 950. 45.60 House, Sheds & Land - Depot St. 5,190. 5,190. 249.12 House & Land - School St. 3,150. 151.20 Cox Woodlot 200. 200. 9.60 Land - River St. 1,050. 1,050. 50.40 Lyford, Norman * House & Land - Highland St. 2,400. 1,400. 67.20 Lyford, Norman * 1,050. 1,050. 50.40 Lyford, Ralph 34.08 House, Garage & Land - River St. 6,960. 6,960. 334.08 Lyublanovits, Josephine 2,798. 2,798. 134.30 Lyublanovits, Josephine 2,798. 2,798. 134.30 Lyublanovits, Josephine 2,145. 2,145. 102.96 House, Garage & Land - No. Main St. 10,850. 10,850. 520.80 Mabry, George H.		ŕ		
Lott, Willis * RFD, Plymouth, N. H. House, Shed, Trailer & Land No. Ashland Rd. 4,960. 3,960. 190.08 Lyford, Colby R. Cottage on B & M land - N. H. Rd. 950. 950. 45.60 House, Sheds & Land - Depot St. 5,190. 5,190. 249.12 House & Land - School St. 3,150. 3,150. 151.20 Cox Woodlot 200. 200. 9.60 Land - River St. 1,050. 1,050. 50.40 Lyford, Norman * House & Land - Highland St. 2,400. 1,400. 67.20 Lyford, Ralph House, Garage & Land - River St. 6,960. 6,960. 334.08 Lyublanovits, Josephine 2 Cabins - No. Main St. 2,798. 2,798. 134.30 Lyublanovits, Josephine Camps, Shed & Land - No. Main St. 2,145. 2,145. 102.96 House, Garage & Land - No. Main St. 10,850. 10,850. 520.80 Mabry, George H. 8528 Pleasant Pls. Rd., Towson 4, Md. Cottage & 200 ft. Frontage - Little				
Lott, Willis * RFD, Plymouth, N. H. House, Shed, Trailer & Land No. Ashland Rd. 4,960. 3,960. 190.08 Lyford, Colby R. Cottage on B & M land - N. H. Rd. 950. 950. 45.60 House, Sheds & Land - Depot St. 5,190. 5,190. 249.12 House & Land - School St. 3,150. 3,150. 151.20 Cox Woodlot 200. 200. 9.60 Land - River St. 1,050. 1,050. 50.40 Lyford, Norman * House & Land - Highland St. 2,400. 1,400. 67.20 Lyford, Ralph House, Garage & Land - River St. 6,960. 6,960. 334.08 Lyublanovits, Josephine 2 Cabins - No. Main St. 2,798. 2,798. 134.30 Lyublanovits, Josephine Camps, Shed & Land - No. Main St. 2,145. 2,145. 102.96 House, Garage & Land - No. Main St. 10,850. 10,850. 520.80 Mabry, George H. 8528 Pleasant Pls. Rd., Towson 4, Md. Cottage & 200 ft. Frontage - Little	House, Shed & Land - No. Ashland Rd	. 1,970.	1,970.	94.56
House, Shed, Trailer & Land 4,960. 3,960. 190.08 Lyford, Colby R. 50. 950. 45.60 Cottage on B & M land - N. H. Rd. 950. 950. 45.60 House, Sheds & Land - Depot St. 5,190. 5,190. 249.12 House & Land - School St. 3,150. 3,150. 151.20 Cox Woodlot 200. 200. 9.60 Land - River St. 1,050. 1,050. 50.40 Lyford, Norman * 1,050. 1,050. 50.40 Lyford, Ralph 2400. 1,400. 67.20 Lyford, Ralph 2 2 34.08 1.000. 67.20 Lyublanovits, Josephine 2,798. 2,798. 134.30 Lyublanovits, Josephine 2,798. 2,798. 134.30 Lyublanovits, Josephine 2,145. 2,145. 102.96 House, Garage & Land - No. Main St. 2,145. 2,145. 102.96 House, Garage & Land - No. Main St. 10,850. 10,850. 520.80 Mabry, George H. 8528 Pleasant Pls. Rd., Towson 4, Md. Cottage & 200 ft. Frontage - Little 520.80				
No. Ashland Rd. 4,960. 3,960. 190.08 Lyford, Colby R. Cottage on B & M land - N. H. Rd. 950. 950. 45.60 House, Sheds & Land - Depot St. 5,190. 5,190. 249.12 House & Land - School St. 3,150. 3,150. 151.20 Cox Woodlot 200. 200. 9.60 Land - River St. 1,050. 1,050. 50.40 Lyford, Norman * 4.400. 67.20 Lyford, Ralph 6.960. 6.960. 334.08 Lyublanovits, Josephine 2.798. 2.798. 134.30 Lyublanovits, Josephine 2.798. 2.145. 102.96 House, Garage & Land - No. Main St. 2.145. 2.145. 102.96 House, Garage & Land - No. Main St. 10,850. 10,850. 520.80 Mabry, George H. 8528 Pleasant Pls. Rd., Towson 4, Md. Cottage & 200 ft. Frontage - Little 520.80 520.80	RFD, Plymouth, N. H.			
Lyford, Colby R. Cottage on B & M land - N. H. Rd. 950. 950. 45.60 House, Sheds & Land - Depot St. 5,190. 5,190. 249.12 House & Land - School St. 3,150. 3,150. 151.20 Cox Woodlot 200. 200. 9.60 Land - River St. 1,050. 1,050. 50.40 Lyford, Norman * House & Land - Highland St. 2,400. 1,400. 67.20 Lyford, Ralph House, Garage & Land - River St. 6,960. 6,960. 334.08 Lyublanovits, Josephine 2 Cabins - No. Main St. 2,798. 2,798. 134.30 Lyublanovits, Josephine Camps, Shed & Land - No. Main St. 2,145. 2,145. 102.96 House, Garage & Land - No. Main St. 10,850. 10,850. 520.80 Mabry, George H. 8528 Pleasant Pls. Rd., Towson 4, Md. Cottage & 200 ft. Frontage - Little				
Cottage on B & M land - N. H. Rd. 950. 950. 45.60 House, Sheds & Land - Depot St. 5,190. 5,190. 249.12 House & Land - School St. 3,150. 3,150. 151.20 Cox Woodlot 200. 200. 9.60 Land - River St. 1,050. 1,050. 50.40 Lyford, Norman * 1,050. 1,050. 50.40 Lyford, Ralph 1,400. 67.20 House, Garage & Land - River St. 6,960. 6,960. 334.08 Lyublanovits, Josephine 2,798. 2,798. 134.30 Lyublanovits, Josephine 2,145. 2,145. 102.96 House, Garage & Land - No. Main St. 2,145. 10.850. 520.80 Mabry, George H. 8528 Pleasant Pls. Rd., Towson 4, Md. Cottage & 200 ft. Frontage - Little 520.80	No. Ashland Rd.	4,960.	3,960.	190.08
House, Sheds & Land - Depot St. 5,190. 5,190. 249.12 House & Land - School St. 3,150. 3,150. 151.20 Cox Woodlot 200. 200. 200. 9.60 Land - River St. 1,050. 1,050. 50.40 Lyford, Norman *	Lyford, Colby R.			
House & Land - School St. 3,150. 3,150. 151.20 Cox Woodlot 200. 200. 9.60 Land - River St. 1,050. 1,050. 50.40 Lyford, Norman *	Cottage on B & M land - N. H. Rd.	950.	950.	45.60
Cox Woodlot 200. 200. 9.60 Land - River St. 1,050. 1,050. 50.40 Lyford, Norman *	House, Sheds & Land - Depot St.	5,190.	5,190.	249 .12
Land - River St.1,050.1,050.50.40Lyford, Norman * </td <td></td> <td>3,150.</td> <td>3,150.</td> <td>151.20</td>		3,150.	3,150.	151 .2 0
Lyford, Norman * House & Land - Highland St. 2,400. 1,400. 67.20 Lyford, Ralph House, Garage & Land - River St. 6,960. 6,960. 334.08 Lyublanovits, Josephine 2 Cabins - No. Main St. 2,798. 2,798. 134.30 Lyublanovits, Josephine Camps, Shed & Land - No. Main St. 2,145. 2,145. 102.96 House, Garage & Land - No. Main St. 10,850. 10,850. 520.80 Mabry, George H. 8528 Pleasant Pls. Rd., Towson 4, Md. Cottage & 200 ft. Frontage - Little		200.	200.	9.60
House & Land - Highland St.2,400.1,400.67.20Lyford, RalphHouse, Garage & Land - River St.6,960.6,960.334.08Lyublanovits, Josephine2,798.2,798.2,798.134.30Lyublanovits, Josephine2,798.2,145.102.96Camps, Shed & Land - No. Main St.2,145.2,145.102.96House, Garage & Land - No. Main St.10,850.10,850.520.80Mabry, George H.8528 Pleasant Pls. Rd., Towson 4, Md. Cottage & 200 ft. Frontage - Little10.850.10.850.		1,050.	1,050.	50.40
Lyford, Ralph House, Garage & Land - River St. 6,960. 6,960. 334.08 Lyublanovits, Josephine 2 Cabins - No. Main St. 2,798. 2,798. 134.30 Lyublanovits, Josephine Camps, Shed & Land - No. Main St. 2,145. 2,145. 102.96 House, Garage & Land - No. Main St. 10,850. 10,850. 520.80 Mabry, George H. 8528 Pleasant Pls. Rd., Towson 4, Md. Cottage & 200 ft. Frontage - Little				
House, Garage & Land - River St.6,960.6,960.334.08Lyublanovits, Josephine2,798.2,798.2,798.134.30Lyublanovits, Josephine2,145.2,145.102.96Camps, Shed & Land - No. Main St.2,145.2,145.102.96House, Garage & Land - No. Main St.10,850.10,850.520.80Mabry, George H.8528 Pleasant Pls. Rd., Towson 4, Md. Cottage & 200 ft. Frontage - Little10.850.10.850.		2,400.	1,400.	67.20
Lyublanovits, Josephine 2 Cabins - No. Main St. 2,798. 2,798. 134.30 Lyublanovits, Josephine Camps, Shed & Land - No. Main St. 2,145. 2,145. 102.96 House, Garage & Land - No. Main St. 10,850. 10,850. 520.80 Mabry, George H. 8528 Pleasant Pls. Rd., Towson 4, Md. Cottage & 200 ft. Frontage - Little				
2 Cabins - No. Main St.2,798.2,798.134.30Lyublanovits, Josephine2,145.2,145.102.96Camps, Shed & Land - No. Main St.2,145.2,145.102.96House, Garage & Land - No. Main St.10,850.10,850.520.80Mabry, George H.8528 Pleasant Pls. Rd., Towson 4, Md.Cottage & 200 ft. Frontage - Little520.80		6,960.	6,960.	334.08
Lyublanovits, Josephine Camps, Shed & Land - No. Main St. 2,145. 2,145. 102.96 House, Garage & Land - No. Main St. 10,850. 10,850. 520.80 Mabry, George H. 8528 Pleasant Pls. Rd., Towson 4, Md. Cottage & 200 ft. Frontage - Little				
Camps, Shed & Land - No. Main St. 2,145. 2,145. 102.96 House, Garage & Land - No. Main St. 10,850. 10,850. 520.80 Mabry, George H. 8528 Pleasant Pls. Rd., Towson 4, Md. Cottage & 200 ft. Frontage - Little 520.80		2,798.	2,798.	134.30
House, Garage & Land - No. Main St. 10,850. 10,850. 520.80 Mabry, George H. 8528 Pleasant Pls. Rd., Towson 4, Md. Cottage & 200 ft. Frontage - Little				
Mabry, George H. 8528 Pleasant Pls. Rd., Towson 4, Md. Cottage & 200 ft. Frontage - Little				
8528 Pleasant Pls. Rd., Towson 4, Md. Cottage & 200 ft. Frontage - Little		10,850.	10,850.	520.80
Cottage & 200 ft. Frontage - Little				
Squam 10,700. 10,700. 513.60		10 500	10 500	F10.00
	byuani	10,700.	10,700.	913.60

	Total	Net	Amount
Owner and Description	_Valuation	Assessible	Tax
MacDonald, Neil M.			
House, Shed & Land - N. H. Rd.	2.170.	2,170.	104.16
House, Sheds & Land - N.H. Rd.	5,450.		261.60
MacDonald, Ray F.	- ,	,	
Wentworth, N. H.			
Land - River St.	1,740.	1,740.	83.52
MacDonald, Robert Bruce	· ·		
53 Sheldon St., Newton Center 59,			
Mass.			
House, Barn, Cottage & 52 Acres			
Land - off Highland St.	3,510.	3,510.	168.48
MacIntosh, James			
Hudson, N. H.			
Cabin & Shed - River St.	4,545.	4,545.	218.16
MacKay, Malcolm & Barbara R. *			
House and Land - N. H. Rd.	5,900.	4,900.	235.20
MacKay, Walter & Constance			
Rt. 1, Box 1469, Main St., Apache Je	·.,		
Ariz., 85220		0.000	007.04
House, Shed, Garage & Land - River	St. 6,830.	6,830.	327.84
Maguire, Denis			
Acton Rd., Westford, Mass.			
Cottage, Shed & 200 ft. Frontage	11.000	11.990	546 94
Little Squam	11,380.	11,380.	546.24
Cottage, Garage & 75 ft. Frontage	9,375.	9,375.	450.00
Little Squam Mansfield, Angie	5,010.	0,010.	400.00
House, Garage & Land - S. Main	6,850.	6,850.	328.80
Marcroft, Arthur & Grace **	0,000.	0,000.	020.00
Lot #7 - Hillside Ave.	650.	650.	31.20
House, Garage & Land - Winter St.	5,280.		157.44
Marcroft, Charles & Violet	-,	, i	
House, Barn & Land - Thompson St	. 5,050.	5,050.	242.40
Marine, Elroy	·		
3811 Cherry Ave., Long Beach 7, Cal.			
House & Land - River St.	10,500.	10,500.	504.00
Marcroft, Roger, Mildred & Samuel			
Randolph, Vt.			
House, Garage & Land - Winter St.	5,650.	5,650.	271.20
Marsh, Donald & Betty			
Mobile Home and Land			
Washington St.	4,350.	4,350.	208.80
Marsh, Elmer & Agnes	0.000	0.000	190.00
Mobile Home - N. Main	2,900.	2,900.	139.20
Marsh, Harry Mahila Homo, N. Main	2 000	2 000	144.00
Mobile Home - N. Main Marsh, Thomas F	3,000.	3,000.	144.00
Marsh, Thomas E. House, Barn & Land - S. Main	6,280.	6,280.	301.44
nouse, Darn & Land - 5. Main	0,280.	0,200.	001.44

Owner and Description		Net Assessible	
May, Frederick & Jeanne			
House & Land - River St.	3,000.	3,000.	144.00
May, Raymond			
House, Garage, Shed & Land			
River St.	5,550.	5,550.	266.40
Mayhew, Everett & Virginia			
N. Woodstock	1.000	1.000	
Mobile-home & Porch - River St.	1,990.	1,990.	95.52
McCormack, Gordon	0 700	0 700	200 50
House, Garage & Land - River St.	6,720.	6,720.	322.56
McGlone, Rodger * House & Land - Main St.	7 020	6 020	999 64
McLoud, Merlond E., Jr.	7,930.	6,930.	332.64
House & Land - Carr Ave.	6,380.	6,380.	306.24
McNamara, Thomas E. & Dorothy S.	0,000.	0,000.	000.44
House, Garage-shop & Land			
Highland St.	11,625.	11,625.	558.00
McNamara, Thomas M. & Evelyn L.	,	,	000000
House, Barn & Land - S. Main	6,880.	6,880.	330.24
Meadow Glen House, Inc.			
% J. Curley, 591 Main, Wakefield, Mass	5.		
Depot & Land - Winter St.	4,460.	4,460.	214.08
Medico-Legal Research Service, Inc.			
Box 135, Ashland			
House, Office, Garage, Sheds & Land			
Pleasant	10,330.	10,330.	495.84
Melanson, Roy L.			
Holderness, N. H.	077	0.55	10.00
27.5 Acres Land - N. Ashland Meredith Village Savings Bank	275.	275.	13.20
Store, Apt. Bldg. & Land - S. Main	7 1 9 0	7 100	944.04
Bank Bldg. & Land - Main St.		7,180.	344.64
Merrill, Edward & Victoria	14,550.	14,550.	698.40
House, Sheds & Land - S. Main	5,540.	5,540.	265.92
Merrill, Marion K.	0,010.	0,010.	200.02
House, Shed, Barn, Garage, Summer			
House, Toolhouse & Land - Highland St.	6,950.	6,950.	333.60
Mershon, Solomon & Joan L.		-,	
102 Brocton Ave. Ext. Haverill, Mass.			
Cottage, Shed & 246 ft. Frontage			
Little Squam	16,300.	16,300.	782.40
Mills, David & Doris			
16 Westwood Manor Dr., Johnston, R.I.			
Cabin Colony & Land - Rte. 3, So.	21,040.	21,040.	1,009.92
Mills, Floyd S., Jr. *			
House & Land - Washington St.	4,510.	3,510.	168.48

	Total	Net	Amount
Owner and Description	Valuation	Assessible	Tax
Mills, Floyd S. & Caroline *	5 050	4.050	000 50
Chicken Farm & 7 Acres Land		4,870.	
600 Hens & 12 Ducks	150.	0.	0.00
Minoie, Joseph & Ellen			
11 Cherry Lane, Westward, Mass.			
Cottage & 100 ft. Frontage Little Squam	8,350.	8,350.	400.80
Miner, Albert D. & Edith P.	8,550.	0,000.	400.00
Marina - River St.	23,050.	23,050.	1,106.40
Stock-in-trade	15,769.	15,769.	756.91
Mitchell, Mary B. & Sullivan, Gladys L.		10,100.	100.01
House, Barn & Land - Washington St.		3,980.	191.04
Mobil Oil Corp.	2,0000	0,000	101101
648 Beacon, Boston 15			
Bulk Plant - off Winter St	26,550.	26,550.	1,274.40
Gas Pumps	700.	700.	33.60
Moody, William N. & Beatrice W.			
House, Shed & Land - Thompson St.	4,400.	4,400.	211.20
Moore, James M.	·	·	
189 Bristol Rd., Wellesley, Mass., 02181			
Trailerhome - Shaw's Trailer Court	1,500.	1,500.	72.00
Morrell, Edward J. *			
House, Shed & Land - River St.	3,090.	2,090.	100.32
Morrell, Anne Marie			
House, Sheds, Garage & Land			
Carr Ave.	4,950.	4,950.	237.60
Morrell, Roland L. & Patricia A. *			
House, Sheds & Land - Mill St.	3,730.		131.04
Lot - N. Main St.	1,590.	1,590.	76.32
Morrison, Mrs. Clifton			
1672 Longmeadow Dr., New Albany, Ind		140	0 70
30 Acres Land - Shepard Hill	140.	140.	6.72
Morrison, Ruth E.			
House, Shed, Barn & Land Highland St.	9,600.	9,600.	460.80
Morse, Lawrence & Hilda	5,000.	3,000.	400.00
House & Land - School St.	8,100.	8,100.	388.80
Morse, Robert L.	0,200.	0,200.	000100
House, Garage-shed & Land			
Thompson St.	6,220.	6,220.	298.56
Morton, Alfred, Jr. & Estelle *		,	
House & Land - S. Main St.	4,620.	3,620.	173.76
Morton, Alfred, Sr.			
House, Barn, Sheds & 60 Acres			
Sanborn Rd.	8,170.	8,170.	392.1 6
5 Acres Land - Brace land so-called	140.	140.	6.72
32 Acres - Cotton Field, so-called	140.	140.	6.72

.

Owner and Description		Net Assessible	
Morton, Fred			
House and Land - Morton Rd.	2,500.	2,500.	120.00
Morton, George A. & Elizabeth Mobile-home and Land - Washington St	t. 1,800.	1,800.	86.40
Morton, Norman 30 Acres - off Sanborn Rd.	140.	140.	6.72
Morton, Philip I.			
House, Shed, Garage & Land			
River St.	5,580.	5,580.	267.84
Moulton, Theodora			
House & Land - School St.	4,340.	4,340.	208.32
Mount Prospect Lodge #69			
Block - Main St.	38,120.	38,120.	1,829.76
Moylan, Thomas & Arthur			
156 Hamilton Ave., Lynne, Mass.	0.450	0.450	
Cottage & Land - River St.	2,450.	2,450.	117.60
Mudgett, Lewis F. & Kay W. Land - S. Main	500	500	00.90
Myre, Capt. Peder	590.	590.	28.32
16 Parkway Rd., Bronxville, N. Y.			
House, Sheds, Barn & 130 Acres			
Owl Brook Rd.	8,950.	8,950.	429.60
Nelson, Arnold C. & Marianne	0,000.	0,000.	120.00
Lot - No Avenue	500.	500.	24.00
Office and Land - N. Main	5,500.	5,500.	264.00
N. E. Tel. & Tel. Co.	.,	0,000	
35 Green St., Concord, N. H.			
Relay Station & Land - Hill St.	5,200.	5,200.	249.60
N. H. Electric Co-op, Inc.	,	· ·	
Plymouth, N. H.			
6.34 Miles of Lines	3,500.	3,500.	168.00
Newton, Richard			
House & 2 1/2 Acres - Thompson St.	4,350.	4,350.	208.80
Nielsen, Knud B.			
Boathouse & Land - Squam River	270.	270.	12.96
Stock-in-trade	7,000.	7,000.	336.00
Niles, Elwin D. & Patricia C.			
House, Barn, Shed & Land - S. Main	5,720.	5,720.	274.56
Noel, Arthur J. & Pauline E.			
37 Butler St., Lawrence, Mass. Cottage & 75 ft. Frontage			
Little Squam	6.950	6 950	900 00
Norman, Rev. William & Dorothy	6,250.	6,250.	300.00
Winchester, N. H.			
House, Apthouse and 3 1/2 Acres			
Thompson	24.310	24,310.	1,166.88
		L 1,010.	2,100.00

Owner and Description	Total Valuation	Net Assessible	Amount e Tax
Nourse, C. Freeman & Barbara			
41 Clark St., Lexington, Mass.			
Cottage & 50 ft. Frontage			
LittleSquam	4,470.	4,470.	214.56
Noyes, Herbert L. & Hazel R.			
125 Mechanic St., Lakeport, N. H.			
2 Lots - Carr Ave.	700.	700.	33.60
70 ft. Frontage - Little Squam Lake	3,360.	3,360.	161.28
Ober, Carroll, Jr. & Jean *			
House, Garages & Land - Highland St.	5,050.	4,050.	194.40
Ober, George A., Jr. & Son **			
House, Cabin Colony, Station & Land			
N. Main	46,280.	44,280.	2,125.44
Stock-in-trade	2,800.	2,800.	134.40
Land - N. Main	2,090.	2,090.	100.32
Ober, Marjorie			
RFD, Plymouth, N. H.			
House, Sheds, Barn & 200 Acres			
Owl Brk.	9,650.	9,650.	463.20
Land 50 Acres - Avery Woodlot,			
so-called	450.	450.	21.60
40 Acres Land - Eastman Woodlot,			
so-called	360.	360.	17.28
O'Brien, John P.			
9620 Rockaway Beach Blvd., Rockaway	7		
Beach 93, N. Y.			
300 Acres Land - N. Ashland	1,350.	1,350.	64.80
O'Donnell, Hugh *			
House, Shed, Garage & Land			
Cottage St.	5,520.	4,520.	216.96
Olmstead, Dr. Shirley			
Plymouth, N. H.			
Cottage, Shed & 200 ft. Frontage			
Little Squam	11,390.	11,390.	546.72
Ordway, Mabel			
House & Land - River St.	1,960.	1,960.	94.08
Osgood, Donald B.			
N. Woodstock, N. H.			
Cottage, Shop & Land - River St.	2,970.	2,970.	142.56
Packard, L. W. Co., Inc.			
Mills and Land	544,228.		26,122.95
Stock-in-trade	517,153.	517,153.	24,823.35
Packard, Pauline L.			
House, Garage, Barn & 75 Acres		10.000	
Highland	49,390.	49,390.	2,370.72
Page, Albert W., Jr. *	0.575		0.05.00
House, Shed, Barn & Land - River St.	6,570.	5,570.	267.36

Owner and Description	Total Valuation	Net Assessible	Amount Tax
Paquette, Anatole J.			
Meredith	120.	120.	5.76
Lot - Paper Mill Rd. Paquette, Ernest A. & Lorraine L.	120.	120.	0.10
House, Shed and Land - Washington St	6,670.	6,670.	320.16
Paquette, Ernest J. & Rhenda B.	,	0,0101	
House & Land - Mechanic St.	2,180.	2,180.	104.64
Office & Apt. Bldg. & Land - Main St		9,050.	434.40
Paquette, F. Andre *			
114 Coolidge Ave., Stamford, Ct.			
House and Land - School St.	4,290.	3,290.	157.92
Paquette, Rene E. & Alice M.			
Land - Thompson St.	632.	632.	30.34
Paquette, Roger *			
House, Sheds, Garage and Land			
Mill Rd.	3,220.	2,220.	106.56
Paramount Development Assoc., Inc.			
Framingham, Mass.			
30 Acres - N. Ashland (Currier Farm,	970	970	12.06
so-called)	270.	270.	12.96
Parkhurst, George S. House, Barn, Garage and Land			
Depot St.	7,100.	7,100.	340.80
Pease, Benjamin & Mary Heirs	1,100.	7,100.	040.00
Boarding House, Sheds, Barn & 85			
Acres, Rte. 3, So.	13,340.	13,340.	640.32
Pease, Harl Heirs	20,0 207	20,0200	
20 Acres Woodland & 20 ft. Frontage			
So. side Little Squam Lake	2,340.	2,340.	112.32
Pease, Iva			
120 Westvelt Ave., Tenafly, N.J.			
181 ft. Frontage - Little Squam	5,430.	5,430.	260.64
Pearson, Herman			
Ctr. Sandwich			
Land - Rte. 175	400.	400.	19.20
Peckham, James & Edna			
Gate St., Box 105, N. Carver, Mass.			
House, Cabin Colony & 100 ft.	00.000	20.000	1 000 04
Frontage - Little Squam Lake	20,880.	20,880.	1,002.24
Pepin, Wilfred & Dorothy 1 Packard St., Woburn, Mass.			
Apt. House and Land - Thompson St.	5,980.	5,980.	287.04
Perry, Annie C.	5,560.	0,000.	201.04
House, Barn and Land - N. Main	5,330.	5,330.	255.84
Peters, Carey, M. D.	0,000.	0,000.	200.04
110 Francis St., Boston Mass.			
33.7 Acres Land - Rte. 3	900.	900.	43.20

	Total	Net	Amount
Owner and Description	Valuation	Assessible	Tax
Petta, Gerard and Lester, Irene			
135 Arlington St., Walleston, Mass.			
House and Land - Rte. 3 So.	14,000.	14,000.	672.00
Pillsbury, Roland & Bessie			
House and Land - River St.	5,810.	5,810.	278.88
Platt, Ashley W.			
House, 2-family House, 1 fam. House			
and Land - Pleasant St.	11,850.	11,850.	568.80
Potter, Darrell & Natalie			
House and Land - Thompson St.	6,370.	6,370.	305.76
Potter, Frank, Jr. & Desmond *			
House, Sheds and Land - School St.	2,285.	1,285.	61.68
Preece, Daniel			
House and Land - Thompson St.	13,000.	13,000.	624.00
Prescott, Donald & Faye			
House, Garage, Shed-shop & Land			
Washington	6,250.	6,250.	300.00
Prescott, Norman			
House and Land - Depot St.	5,390.	5,390.	258.72
Previdi, Nunziata			
House, Shed, Barn and Land			
Cottage St.	4,840.	4,840.	232.32
Proulx, Harold C.			
House, Barn, Shed and Land - Hill St.	7,670.	7,670.	368.16
Provencher, Henry			
House, Shed, Garage and Land			
River St.	6,950.	6,950.	333.60
Pryor, Thomas			
House, Garage, Shed and Land			
Cottage St.	7,250.	7,250.	348.00
Public Service Co. of N. H.			
Electric Utility Plant	277,200.	277,200.	13,305.60
Puccetti, Alfred J.	= 400	7 400	050.04
House, Garage and Land - School St.	7,430. 24,280.	7,430.	356.64
Store Bldg. and Land - Main St.			
Stock-in-trade	8,134.	8,134.	390.43
Putnam, William			
Plymouth, N. H.	19 100	19 100	C22 C4
House and Land - Highland St. Randlett, Warren & Gladys	13,180.	15,180.	632.64
-			
Cottage, Garage, Shed & 75 ft. Frontage - Little Squam	9,000.	0.000	120.00
Rauh, Robert H. & Marjorie	9,000.	5,000.	432.00
11 Harrington Dr., Holden, Mass.			
Cottage & 100 ft. Frontage			
Little Squam	12,000.	12,000.	576.00
Little Dquam	12,000.	12,000.	010.00

Owner and Description		Net Assessible	
Raymond, Armand & Agnes *			
RFD #3, Plymouth			
House, Sheds, Garage and 12 Acres			00.00
N. Ashland	1,820.	820.	39.36
Rice, Lyman			
RFD #3, Laconia, N. H.	0.000	0.000	000.00
Lots #8; 9; 10 - River St.	6,000.	6,000.	288.00
Risdon, Howard F. & Flora B.	7 100	7,190.	345.12
House, Barn, Shed - Church St. Reever, Gerard & Jeanne B. *	7,190.	7,190.	040.14
House, Shed & Land - River St.	8,710.	7,710.	370.08
Roby, Edwin M. Heirs	0,110.	1,110.	010.00
Land, 80 Acres - N. Ashland	360.	360.	17.28
Roby, Robert E. & Marie D. *	000.	000.	11.20
House, Garage and Land - Winter St.	5,100.	4,100.	196.80
Robinson, Charles & Fred	0,2000	-,	
22 Fairbanks Rd., Lexington, Mass.			
(3) Camps; 40 Acres & 50 ft.			
Frontage - Little Squam	6,400.	6,400.	307.20
Rock, Lawrence *	í.	· ·	
House and Land - Depot	7,480.	6,480.	311.04
Rollins, Benjamin E.			
House, Barn and Land - River St.	3,920.	3,920.	188.16
Rollins, James H.			
House and Land - School St.			
Store-Apt. Bldg Main St.	11,275.	11,275.	54 1.20
Ross, Louis W. Heirs			
206 Lincoln St., Newton Highlands			
Mass.			
House, Shed, Barn & 8 Acres			
River St.	6,380.	6,380.	306.24
Ruell, Laurent *	(000	0.000	150.00
House, Barn & Land - Hill St.	4,600.	3,600.	172.80
Rollins, Fred H. & Barbara P. Lot - S. Main	100	100	4.00
Rowe, Robert L. and Rowe, Virene,	100.	100.	4.80
Heirs (Nancy Bell)			
% Belknap County, Laconia, N. H.			
House and Land - School St.	1,080.	1,080.	51.8 4
St. Arnauld, Dona & Bertha *	1,000.	1,000.	01.04
House, Shed, Barn and Land			
Church St.	6,600.	5,600.	268.80
St. Arnauld, Lucien	.,	0,000	200100
House, Garage, Shops & Land			
River St.	7,180.	7,180.	344.64
St. Arnauld, Pauline			
31 Woodbine, Auburndale, Mass.			

Owner and Description	Total Valuation	Net Assessible	Amount Tax
3 Apt. House & Land - Thompson St. Samaha, Harleen & Ardele	2,460.	2,460.	118.08
Plymouth, N. H.			
Cottage & 100 ft. Frontage			
Little Squam	8,350.	8,350.	400.80
Sanborn, Bernard F. & M. Adrienne *			
House & Land - Winter St.	4,340.	3,340.	160.32
Sanborn, Florence D.	1 000	1 000	10.00
Stock-in-trade	1,000.	1,000.	48.00
2 Apt. House, Garage, Shed, Office & Land - No. Main St.	0.250	0.950	110 00
Sanborn, Melville	9,350.	9,350.	448.80
House, Shed, Barn & Land			
Sanborn Rd.	2,250.	2,250.	108.00
Sargent, James *	1,200.	2,200.	100.00
House & Land - Cottage St.	4,640.	3,640.	174.72
Scott, Shirley	-,	-,	
15 Shady Lane, Dover, N. H.			
2 Apt. House, Barn, Garage & Land			
No. Main St.	9,760.	9,760.	468.48
Land - Hillside Ave	970.	970.	46.56
Sharrow, Pahl			
Trailer	3,800.	3,800.	182.40
Shaw, Jasper			
Buddy Trailer - Lot #2	2,000.	2,000.	96.00
General Trailer & Land - N. H. Rd.	4,435.	4,435.	212.88
Land - River St.	2,000.	2,000.	96.00
2 Family House, Sheds, Garage & Land			
N. Hampton Rd.	9,720.	9,720.	466.56
Shaw, Robert T., Sr.	0.050	0.050	000.40
House & Land - Highland St.	8,050.	8,050.	386.40
Shortt, Lewis W. & Evelyn F.	9.000	2 220	100.04
House, Shed, Barn & Land - Winter St.	3,880.	3,880.	186.24
Simpson, Delma 3 Cows, 4 Neatstock - Thompson St.	750.	0.	0.00
House, Shed, Garage, Barn &	100.	0.	0.00
Sugar Hse.	11,250.	11,250.	540.00
Small, Howard A. & Mary Elizabeth	11,200.	11,000.	010.00
Huckins Land - No. Ashland	110.	110.	5.28
House, Sheds, Barns, Garage & Land			
Owl Brook Rd.	5,670.	5,670.	272.16
Small, Mary Elizabeth			
House, Barn & Land (Sinclair Place)	3,930.	3,930.	188.64
Small, Raymond L. & Phyllis			
House, Garage, Shed & Land			
Highland St.	8,510.		408.48
93 Acres Land - No. Ashland Rd.	930.	930.	44.64

Smith, Harris L. RFD, Plymouth, N. H. Shop & Land - No, Ashland Rd. 8,030. 8,030. 385.44 Smith, Harris L. & Lillian Bluebird Laundromat, 2 Apt. Bldg. 7,780. 7,780. 373.44 Smith, Cyrus M. 7,780. 7,780. 373.44 Smith, Cyrus M. 100. 100. 4.80 Land - River St. 1,200. 1,200. 57.60 Smith, Elois & Richard 100. 1,490. 71.52 Main St. 1,490. 1,490. 71.52 Smith, Dois & Richard 150. 7.20 House, Shed, Barn & Land - rear of 7,760. 372.43 Smith, Forrest D. & Marcia C. 1400. 7,760. 372.48 Smith, John R. * 3,360. 161.28 3.360. 161.28 Smith, John R. * 3,360. 3,360. 17.28 Smith, Norman Plymouth, N. H. 1,360. 360. 17.28 Smith, Midreth C. 1,360. 3,890. 186.72 Sobanik, Frank J. & Joyce N. 1,000. 1,000. 48.00 Spencer, Walter B. 9 C	Owner and Description		Net Assessible	
RFD, Plymouth, N. H. Shop & Land - No. Ashland Rd. 8,030. 8,030. 385.44 Smith, Harris L. & Lillian Bluebird Laundromat, 2 Apt. Bldg.				
RFD, Plymouth, N. H. Shop & Land - No. Ashland Rd. 8,030. 8,030. 385.44 Smith, Harris L. & Lillian Bluebird Laundromat, 2 Apt. Bldg.	Smith Harris I			
Shop & Land - No. Ashland Rd. 8,030. 8,030. 385.44 Smith, Harris L. & Lillian Bluebird Laundromat, 2 Apt. Bldg. 7,780. 7,780. 373.44 Smith, Cyrus M. 7,780. 2,800. 2,800. 134.40 Stock-in-trade 100. 100. 4.80 Land - River St. 1,200. 1,200. 57.60 Smith, Elois & Richard 100. 1,490. 71.52 Smith, David L. & Patricia L. 951 Church St., Rockledge, Fla., 32955 1 150. 150. 7.20 Smith, Forrest D. & Marcia C. 100. 4.80 3,360. 161.28 1161.28 Smith, John R. * 3 3,44.0 3,360. 3,360. 161.28 Smith, George * Trailer & Land - Depot St. 8,760. 7,760. 372.48 Smith, Morman Plymouth, N. H. Hagar, Office & Land 1,360. 360. 17.28 Smith, Norman Plymouth, N. H. Hangar, Office & Land 1,360. 3,890. 186.72 Sobanik, Frank J. & Joyce N. 170 Pumpkin Ground Rd., St	•			
Smith, Harris L. & Lillian Bluebird Laundromat, 2 Apt. Bldg. Main St. 7,780. 7,780. 373.44 Smith, Cyrus M. Trailer & Porch - No. Main St. 2,800. 2,800. 134.40 Stock-in-trade 100. 100. 4.80 Land - River St. 1,200. 1,200. 57.60 Smith, Elois & Richard 1 1,490. 71.52 House, Shed, Barn & Land - rear of 7.780. 3,460. 7.720 Smith, David L. & Patricia L. 951 Church St., Rockledge, Fla., 32955 1 1 Land - No. Ashland Rd. 150. 150. 7.20 Smith, John R. * 3 3,360. 161.28 3 Apt. House & Land - Depot St. 8,760. 7,760. 372.48 Smith, John R. * 3 3,60. 17.28 Smith, Norman Plymouth, N. H. Hangar, Office & Land No. Ashland Rd. 2,500. 2,500. 120.00 Smith, Jida Trailer and Land - Hillside Ave. 3,890. 3,890. 186.72 Sobanik, Frank J. & Joyce N. 1,000. 1,000. 48.00		8.030.	8.030.	385.44
Bluebird Laundromat, 2 Apt. Bldg. Main St. 7,780. 7,780. 373.44 Smith, Cyrus M. 7,780. 2,800. 134.40 Stock-in-trade 100. 100. 4.80 Land - River St. 1,200. 1,200. 57.60 Smith, Elois & Richard 1,490. 1,490. 71.52 Smith, David L. & Patricia L. 951 Church St, Rockledge, Fla., 32955 1 150. 7.20 Smith, Forrest D. & Marcia C. 150. 150. 7.20 Mainth, George * 3 Apt. House & Land - Depot St. 8,760. 7,760. 372.48 Smith, George * Trailer & Land - No. Ashland Rd. 1,360. 360. 17.28 Smith, Norman Plymouth, N. H. 1 1360. 17.28 Smith, Norman Plymouth, N. H. 1,360. 360. 17.28 Smith, Ziba Trailer and Land - Hillside Ave. 3,890. 3,890. 186.72 Sobanik, Frank J. & Joyce N. 1,000. 1,000. 48.00 Spencer, Walter B. 9 Chaflin Circle, Hanover, N. H. 1,000.		0,0001	0,0000	
Main St. 7,780. 7,780. 373.44 Smith, Cyrus M. Trailer & Porch - No. Main St. 2,800. 2,800. 134.40 Stock-in-trade 100. 100. 4.80 Land - River St. 1,200. 1,200. 57.60 Smith, Elois & Richard 1,490. 1,490. 71.52 Smith, David L. & Patricia L. 951 Church St., Rockledge, Fla., 32955 150. 150. 7.20 Smith, Forrest D. & Marcia C. 100. 4.80 150. 7.760. 372.48 Smith, John R. * 3,360. 3,360. 161.28 161.28 161.28 161.28 17.20 Smith, John R. * 3 3,4pt. House & Land - Depot St. 8,760. 7,760. 372.48 Smith, George * Trailer & Land - No. Ashland Rd. 1,360. 360. 17.28 Smith, Norman Plymouth, N. H. Hangar, Office & Land No. Ashland Rd. 2,500. 2,500. 120.00 Smith, Ziba Trailer and Land - Hillside Ave. 3,890. 3,890. 186.72 Sobanik, Frank J. & Joyce N. 1,000. 1,000. 48.00 Spen				
Smith, Cyrus M. Trailer & Porch - No. Main St. 2,800. 2,800. 134.40 Stock-in-trade 100. 100. 4.80 Land - River St. 1,200. 1,200. 57.60 Smith, Elois & Richard 1,490. 1,490. 71.52 Smith, Elois & Richard 1,490. 1,490. 71.52 Smith, David L. & Patricia L. 951 Church St., Rockledge, Fla., 32955 5 5 Land - No. Ashland Rd. 150. 150. 7.20 Smith, Forrest D. & Marcia C. House, Garage, Shed & Land - Mill St. 3,360. 161.28 Smith, John R. * 3 3,760. 7,760. 372.48 Smith, George * Trailer & Land - No. Ashland Rd. 1,360. 360. 17.28 Smith, Norman Plymouth, N. H. Hagar, Office & Land 1.2500. 2,500. 120.00 Smith, Mildreth C. House, Sheds, Barn & Land 3,890. 3,890. 186.72 Sobanik, Frank J. & Joyce N. 170 Pumpkin Ground Rd., Stratford, Ct. 1,000. 1,000. 48.00 Spencer, Walter B. 9 Chaflin Circle, Hanover, N. H. 1,000. 1,000. 48.00 <td></td> <td>7,780.</td> <td>7,780.</td> <td>373.44</td>		7,780.	7,780.	373.44
Stock-in-trade 100. 100. 4.80 Land - River St. 1,200. 1,200. 57.60 Smith, Elois & Richard House, Shed, Barn & Land - rear of 7 7 Thompson St. 1,490. 1,490. 71.52 Smith, David L. & Patricia L. 951 Church St., Rockledge, Fla., 32955 1 7.20 Land - No. Ashland Rd. 150. 150. 7.20 Smith, Forrest D. & Marcia C. House, Garage, Shed & Land - Mill St. 3,360. 3,360. 161.28 Smith, John R. * 3 Apt. House & Land - Depot St. 8,760. 7,760. 372.48 Smith, Norman Plymouth, N. H. Hangar, Office & Land 1,360. 360. 17.28 Smith, Norman Plymouth, N. H. Hangar, Office & Land 1,360. 360. 17.28 Smith, Midreth C. House, Sheds, Barn & Land 2,500. 2,500. 120.00 Smith, Ziba 5,410. 5,410. 5,410. 259.68 Sobanik, Frank J. & Joyce N. 1,000. 1,000. 48.00 Spencer, Wa	Smith, Cyrus M.		í.	
Land - River St. 1,200. 1,200. 57.60 Smith, Elois & Richard House, Shed, Barn & Land - rear of 71.52 Smith, David L. & Patricia L. 951 71.52 Smith, Jonn R. * 3,360. 150. 7.20 Smith, George * 71.760. 372.48 71.52 Smith, Norman 1,360. 360. 17.28 Smith, Norman 1,360. 360. 17.28 Smith, Mildreth C. 1,360. 2,500. 120.00 Smith, Ziba 5,410. 5,410. 259.68 Smith, Ziba 5,410. 5,410. 259.68 Smith, Ziba 1,000. 1,000. 48.00 Spencer, Walter B. 9 9 1,000. 1,000. 48.00 <	Trailer & Porch - No. Main St.	2,800.	2,800.	134.40
Smith, Elois & Richard House, Shed, Barn & Land - rear of Thompson St. 1,490. 1,490. 71.52 Smith, David L. & Patricia L. 951 Church St., Rockledge, Fla., 32955 Land - No. Ashland Rd. 150. 150. 7.20 Smith, Forrest D. & Marcia C. House, Garage, Shed & Land - Mill St. 3,360. 3,360. 161.28 Smith, John R. * 3 3,40. 7,760. 372.48 Smith, George * Trailer & Land - No. Ashland Rd. 1,360. 360. 17.28 Smith, Norman Plymouth, N. H. Hangar, Office & Land No. Ashland Rd. 2,500. 2,500. 120.00 Smith, Mildreth C. House, Sheds, Barn & Land Winter St. 5,410. 5,410. 259.68 Smith, Ziba Trailer and Land - Hillside Ave. 3,890. 3,890. 186.72 Sobanik, Frank J. & Joyce N. 1,000. 1,000. 48.00 Spencer, Walter B. 9 9 Chaflin Circle, Hanover, N. H. 1,000. 1,000. 48.00 Spencer, Walter B. 9 0,528. 30,528. 1,465.35 5 Splaine, Edward 5	Stock-in-trade	100.	100.	4.80
House, Shed, Barn & Land - rear of Thompson St.1,490.1,490.71.52Smith, David L. & Patricia L. 951 Church St., Rockledge, Fla., 32955 Land - No. Ashland Rd.150.150.7.20Smith, Forrest D. & Marcia C. House, Garage, Shed & Land - Mill St. 3,360.3,360.161.28Smith, John R. * 3 Apt. House & Land - Depot St.8,760.7,760.372.48Smith, George * 	Land - River St.	1,200.	1,200.	57.60
Thompson St. 1,490. 1,490. 71.52 Smith, David L. & Patricia L. 951 Church St., Rockledge, Fla., 32955 150. 150. 7.20 Smith, Forrest D. & Marcia C. House, Garage, Shed & Land - Mill St. 3,360. 3,360. 161.28 Smith, John R. * 3 Apt. House & Land - Depot St. 8,760. 7,760. 372.48 Smith, George * Trailer & Land - No. Ashland Rd. 1,360. 360. 17.28 Smith, Norman Plymouth, N. H. Hangar, Office & Land No. Ashland Rd. 2,500. 2,500. 120.00 Smith, Mildreth C. House, Sheds, Barn & Land Winter St. 5,410. 5,410. 259.68 Smith, Ziba Trailer and Land - Hillside Ave. 3,890. 3,890. 186.72 Sobanik, Frank J. & Joyce N. 1,000. 1,000. 48.00 Spencer, Walter B. 9 Chaflin Circle, Hanover, N. H. 1,000. 1,000. 48.00 Spencer, Water B. 9 Chaflin Circle, Hanover, N. H. 1,000. 1,000. 48.00 Spencer, Water B. 9 Chaflin Circle, Hanover, N. H. 1,098. 1,465.35 5 Splaine, Edward 5 Top	Smith, Elois & Richard			
Smith, David L. & Patricia L. 951 Church St., Rockledge, Fla., 32955 Land - No. Ashland Rd. 150. 150. Smith, Forrest D. & Marcia C. House, Garage, Shed & Land - Mill St. 3,360. 3,360. Smith, John R. * 3 3,460. 7,760. 372.48 Smith, George * 8 7,760. 372.48 Smith, George * 7 7,760. 372.48 Smith, George * 7 7,760. 372.48 Smith, George * 7 7,760. 372.48 Smith, Norman 1,360. 360. 17.28 Smith, Norman 19ymouth, N. H. Hangar, Office & Land 1,360. 360. 17.28 Smith, Mildreth C. 1,360. 2,500. 2,500. 120.00 Smith, Ziba 7 7 5,410. 5,410. 259.68 Smith, Ziba 7 7 3,890. 186.72 Sobanik, Frank J. & Joyce N. 1,000. 1,000. 48.00 Spencer, Walter B. 9 9 Chaflin Circle, Hanover, N. H. 1,000. 1,000. 48.00	House, Shed, Barn & Land - rear of			
951 Church St., Rockledge, Fla., 32955 Land - No. Ashland Rd. 150. 150. 7.20 Smith, Forrest D. & Marcia C. House, Garage, Shed & Land - Mill St. 3,360. 3,360. 161.28 Smith, John R. * 3 3,760. 7,760. 372.48 Smith, John R. * 3 4,760. 7,760. 372.48 Smith, George * 7 7.360. 360. 17.28 Smith, Norman 1,360. 360. 17.28 Plymouth, N. H. Hangar, Office & Land 1,360. 360. 17.28 Smith, Mildreth C. 2,500. 2,500. 120.00 Smith, Mildreth C. 5,410. 5,410. 259.68 Smith, Ziba Trailer and Land - Hillside Ave. 3,890. 3,890. 186.72 Sobanik, Frank J. & Joyce N. 1,000. 1,000. 48.00 Spencer, Walter B. 9 Chaflin Circle, Hanover, N. H. 1,000. 1,000. 48.00 Spencer, Walter B. 9 Chaflin Circle, Hanover, N. H. 1,000. 1,000. 48.00 Splaine, Edward 5 30,528. 30,52	-	1,490.	1,490.	71.52
Land - No. Ashland Rd. 150. 150. 7.20 Smith, Forrest D. & Marcia C. House, Garage, Shed & Land - Mill St. 3,360. 3,360. 161.28 Smith, John R. * 3 3 Apt. House & Land - Depot St. 8,760. 7,760. 372.48 Smith, John R. * 3 4, 1,360. 360. 17.28 Smith, George * 7 7760. 372.48 Trailer & Land - No. Ashland Rd. 1,360. 360. 17.28 Smith, Norman Plymouth, N. H. 140. 120.00 120.00 Smith, Mildreth C. 4.00 2,500. 2,500. 120.00 Smith, Ziba 5,410. 5,410. 5,410. 259.68 Smith, Ziba Trailer and Land - Hillside Ave. 3,890. 3,890. 186.72 Sobanik, Frank J. & Joyce N. 1,000. 1,000. 48.00 Spencer, Walter B. 9 Chaflin Circle, Hanover, N. H. 48.00 House, Garage, Shed & Land - 235 ft. Frontage - Little Squam 30,528. 30,528. 1,465.35 Splaine, Edward 5 50,528. 16,980. 815.04 Squa				
Smith, Forrest D. & Marcia C. House, Garage, Shed & Land - Mill St. 3,360. 3,360. 161.28 Smith, John R. * 3 3,4pt. House & Land - Depot St. 8,760. 7,760. 372.48 Smith, George * Trailer & Land - No. Ashland Rd. 1,360. 360. 17.28 Smith, Morman Plymouth, N. H. Hangar, Office & Land 360. 17.28 Smith, Norman Plymouth, N. H. Hangar, Office & Land 2,500. 2,500. 120.00 Smith, Mildreth C. 4.00 2,500. 2,500. 120.00 Smith, Ziba 5,410. 5,410. 5,410. 259.68 Smith, Ziba Trailer and Land - Hillside Ave. 3,890. 3,890. 186.72 Sobanik, Frank J. & Joyce N. 1,000. 1,000. 48.00 Spencer, Walter B. 9 Chaflin Circle, Hanover, N. H. 1,000. 1,000. 48.00 Spencer, Walter B. 9 Chaflin Circle, Hanover, N. H. 30,528. 30,528. 1,465.35 Splaine, Edward 5 Topsfield Rd., Wenham, Mass. 16,980. 815.04 Squam Motors % Willard Hiltz 0 2,500.				
House, Garage, Shed & Land - Mill St. 3,360. 3,360. 161.28 Smith, John R. * 3 Apt. House & Land - Depot St. 8,760. 7,760. 372.48 Smith, George * Trailer & Land - No. Ashland Rd. 1,360. 360. 17.28 Smith, Morman Plymouth, N. H. Hangar, Office & Land 360. 17.28 Smith, Norman Plymouth, N. H. Hangar, Office & Land 360. 17.28 Smith, Midreth C. 1,360. 360. 17.28 House, Sheds, Barn & Land 2,500. 2,500. 120.00 Smith, Ziba Trailer and Land - Hillside Ave. 3,890. 3,890. 186.72 Sobanik, Frank J. & Joyce N. 1,000. 1,000. 48.00 Spencer, Walter B. 9 Chaflin Circle, Hanover, N. H. 1,000. 1,000. 48.00 Spencer, Walter B. 9 Chaflin Circle, Hanover, N. H. 30,528. 30,528. 1,465.35 Splaine, Edward 5 Topsfield Rd., Wenham, Mass. 16,980. 815.04 Squam Motors % Willard Hiltz 0 2,500. 2,500. 120.00		150.	150.	7.20
Smith, John R. *3 Apt. House & Land - Depot St.8,760.7,760.372.48Smith, George *1,360.360.17.28Trailer & Land - No. Ashland Rd.1,360.360.17.28Smith, NormanPlymouth, N. H.Hangar, Office & Land2,500.2,500.120.00Smith, Mildreth C.2,500.2,500.120.00Moith, Mildreth C.5,410.5,410.5,410.259.68Smith, Ziba5,410.5,410.5,410.259.68Smith, Ziba5,410.5,410.5,410.259.68Smith, Ziba5,410.5,410.5,410.259.68Sobanik, Frank J. & Joyce N.1,000.1,000.186.72Sobanik, Frank J. & Joyce N.1,000.1,000.48.00Spencer, Walter B.9Chaflin Circle, Hanover, N. H.1,000.1,000.48.00Spencer, Walter B.9Chaflin Circle, Hanover, N. H.30,528.30,528.1,465.35Splaine, Edward5Topsfield Rd., Wenham, Mass.16,980.16,980.815.04Squam Motors%Willard Hiltz0ffice2,500.2,500.120.00				
3 Apt. House & Land - Depot St. 8,760. 7,760. 372.48 Smith, George * Trailer & Land - No. Ashland Rd. 1,360. 360. 17.28 Smith, Norman Plymouth, N. H. Hangar, Office & Land 2,500. 2,500. 120,00 Smith, Mildreth C. House, Sheds, Barn & Land 2,500. 2,500. 120,00 Smith, Ziba 5,410. 5,410. 5,410. 259.68 Smith, Ziba 1,000. 1,000. 48.00 Splaine, Frank J. & Joyce N. 1,000. 1,000. 48.00 Spencer, Walter B. 9 9 Chaflin Circle, Hanover, N. H. House, Garage, Shed & Land - 235 ft. 50 1,000. 1,059.8 Frontage - Little Squam 30,528. 30,528. 1,465.35 Splaine, Edward 5 16,9		3,360.	3,360.	161.28
Smith, George * Trailer & Land - No. Ashland Rd.1,360.360.17.28Smith, Norman Plymouth, N. H. Hangar, Office & Land No. Ashland Rd.2,500.2,500.120.00Smith, Mildreth C. House, Sheds, Barn & Land Winter St.2,5410.5,410.259.68Smith, Ziba5,410.5,410.259.68Trailer and Land - Hillside Ave.3,890.3,890.186.72Sobanik, Frank J. & Joyce N. 170 Pumpkin Ground Rd., Stratford, Ct. Land - Thompson St.1,000.1,000.48.00Spencer, Walter B. 9 Chaflin Circle, Hanover, N. H. House, Garage, Shed & Land - 235 ft. Frontage - Little Squam30,528.30,528.1,465.35Splaine, Edward 5 Topsfield Rd., Wenham, Mass. House, Cabin, Garage & Land - Rte. 316,980.16,980.815.04Squam Motors % Willard Hiltz Office2,500.2,500.120.00				
Trailer & Land - No. Ashland Rd.1,360.360.17.28Smith, Norman Plymouth, N. H. Hangar, Office & Land No. Ashland Rd.2,500.2,500.120.00Smith, Mildreth C. House, Sheds, Barn & Land Winter St.5,410.5,410.259.68Smith, Ziba5,410.5,410.259.68Trailer and Land - Hillside Ave.3,890.3,890.186.72Sobanik, Frank J. & Joyce N. 170 Pumpkin Ground Rd., Stratford, Ct. Land - Thompson St.1,000.1,000.48.00Spencer, Walter B. 9 Chaflin Circle, Hanover, N. H. House, Garage, Shed & Land - 235 ft. Frontage - Little Squam30,528.30,528.1,465.35Splaine, Edward 5 Topsfield Rd., Wenham, Mass. House, Cabin, Garage & Land - Rte. 316,980.16,980.815.04Squam Motors % Willard Hiltz Office2,500.2,500.120.00		8,760.	7,760.	372.48
Smith, Norman Plymouth, N. H. Hangar, Office & Land No. Ashland Rd. 2,500. 2,500. 120,00 Smith, Mildreth C. House, Sheds, Barn & Land Winter St. 5,410. 5,410. 259,68 Smith, Ziba Trailer and Land - Hillside Ave. 3,890. 3,890. 186.72 Sobanik, Frank J. & Joyce N. 170 Pumpkin Ground Rd., Stratford, Ct. Land - Thompson St. 1,000. 1,000. 48.00 Spencer, Walter B. 9 Chaflin Circle, Hanover, N. H. House, Garage, Shed & Land - 235 ft. Frontage - Little Squam 30,528. 30,528. 1,465.35 Splaine, Edward 5 Topsfield Rd., Wenham, Mass. House, Cabin, Garage & Land - Rte. 3 16,980. 16,980. 815.04 Squam Motors % Willard Hiltz Office 2,500. 2,500. 120.00		1 0 0 0	2.40	15.00
Plymouth, N. H. Hangar, Office & Land No. Ashland Rd.2,500.2,500.120.00Smith, Mildreth C. House, Sheds, Barn & Land Winter St.5,410.5,410.259.68Smith, Ziba5,410.5,410.259.68Smith, Ziba5,410.5,410.259.68Trailer and Land - Hillside Ave.3,890.3,890.186.72Sobanik, Frank J. & Joyce N. 170 Pumpkin Ground Rd., Stratford, Ct. Land - Thompson St.1,000.1,000.48.00Spencer, Walter B. 9 Chaflin Circle, Hanover, N. H. House, Garage, Shed & Land - 235 ft. Frontage - Little Squam30,528.30,528.1,465.35Splaine, Edward 5 Topsfield Rd., Wenham, Mass. House, Cabin, Garage & Land - Rte. 316,980.16,980.815.04Squam Motors % Willard Hiltz Office2,500.2,500.120.00		1,360.	360.	17.28
Hangar, Office & Land No. Ashland Rd.2,500.2,500.120,00Smith, Mildreth C. House, Sheds, Barn & Land Winter St.5,410.5,410.259,68Smith, Ziba5,410.5,410.259,68Trailer and Land - Hillside Ave.3,890.3,890.186,72Sobanik, Frank J. & Joyce N. 170 Pumpkin Ground Rd., Stratford, Ct. Land - Thompson St.1,000.1,000.48,00Spencer, Walter B. 9 Chaflin Circle, Hanover, N. H. House, Garage, Shed & Land - 235 ft. Frontage - Little Squam30,528.30,528.1,465,35Splaine, Edward 5 Topsfield Rd., Wenham, Mass. House, Cabin, Garage & Land - Rte. 316,980.16,980.815.04Squam Motors % Willard Hiltz Office2,500.2,500.120,00				
No. Ashland Rd.2,500.2,500.120.00Smith, Mildreth C.House, Sheds, Barn & LandWinter St.5,410.5,410.259.68Smith, ZibaTrailer and Land - Hillside Ave.3,890.3,890.186.72Sobanik, Frank J. & Joyce N.170 Pumpkin Ground Rd., Stratford, Ct.Land - Thompson St.1,000.1,000.48.00Spencer, Walter B.9 Chaflin Circle, Hanover, N. H.House, Garage, Shed & Land - 235 ft.Frontage - Little Squam30,528.30,528.1,465.35Splaine, Edward5 Topsfield Rd., Wenham, Mass.House, Cabin, Garage & Land - Rte. 316,980.16,980.815.04Squam Motors% Willard HiltzOfflice2,500.2,500.120.00				
Smith, Mildreth C. House, Sheds, Barn & Land Winter St.5,410.5,410.259.68Smith, Ziba5,410.5,410.259.68Smith, ZibaTrailer and Land - Hillside Ave.3,890.3,890.186.72Sobanik, Frank J. & Joyce N. 170 Pumpkin Ground Rd., Stratford, Ct. Land - Thompson St.1,000.1,000.48.00Spencer, Walter B. 9 Chaflin Circle, Hanover, N. H. House, Garage, Shed & Land - 235 ft. Frontage - Little Squam30,528.30,528.1,465.35Splaine, Edward 5 Topsfield Rd., Wenham, Mass. House, Cabin, Garage & Land - Rte. 316,980.16,980.815.04Squam Motors % Willard Hiltz Offlice2,500.2,500.120.00		9 500	9 500	190.00
House, Sheds, Barn & Land Winter St.5,410.5,410.259.68Smith, ZibaTrailer and Land - Hillside Ave.3,890.3,890.186.72Sobanik, Frank J. & Joyce N. 170 Pumpkin Ground Rd., Stratford, Ct. Land - Thompson St.1,000.1,000.48.00Spencer, Walter B. 9 Chaflin Circle, Hanover, N. H. House, Garage, Shed & Land - 235 ft. Frontage - Little Squam30,528.30,528.1,465.35Splaine, Edward 5 Topsfield Rd., Wenham, Mass. House, Cabin, Garage & Land - Rte. 316,980.16,980.815.04Squam Motors % Willard Hiltz Offlice2,500.2,500.120.00		2,000.	2,000.	120.00
Winter St.5,410.5,410.259.68Smith, ZibaTrailer and Land - Hillside Ave.3,890.3,890.186.72Sobanik, Frank J. & Joyce N.170 Pumpkin Ground Rd., Stratford, Ct.1,000.1,000.48.00Spencer, Walter B.9 Chaflin Circle, Hanover, N. H.48.001,000.48.00Spencer, Walter B.9 Chaflin Circle, Hanover, N. H.48.001,000.1,000.48.00Spencer, Walter B.9 Chaflin Circle, Hanover, N. H.48.001,000.1,000.48.00Spencer, Walter B.9 Chaflin Circle, Hanover, N. H.48.001,000.1,000.48.00Spencer, Carage, Shed & Land - 235 ft.5 Toptale A., Wenham, Mass.40.528.30,528.1,465.35Splaine, Edward5 Topsfield Rd., Wenham, Mass.16,980.16,980.815.04Squam Motors% Willard Hiltz0ffice2,500.2,500.120.00				
Smith, ZibaSplitSplitSplitTrailer and Land - Hillside Ave.3,890.3,890.186.72Sobanik, Frank J. & Joyce N.170 Pumpkin Ground Rd., Stratford, Ct.1,000.1,000.48.00Spencer, Walter B.9 Chaflin Circle, Hanover, N. H.1,000.1,000.48.00Spencer, Walter B.9 Chaflin Circle, Hanover, N. H.30,528.30,528.1,465.35Splaine, Edward5 Topsfield Rd., Wenham, Mass.16,980.16,980.815.04Squam Motors% Willard Hiltz0ffice2,500.2,500.120.00		5 410	5 4 1 0	259 68
Trailer and Land - Hillside Ave.3,890.3,890.186.72Sobanik, Frank J. & Joyce N.170 Pumpkin Ground Rd., Stratford, Ct.1,000.1,000.48.00In Thompson St.1,000.1,000.48.00Spencer, Walter B.9 Chaflin Circle, Hanover, N. H.1,000.1,000.48.00Porntage - Little Squam30,528.30,528.1,465.35Splaine, Edward30,528.30,528.1,465.35S Topsfield Rd., Wenham, Mass.16,980.16,980.815.04Squam Motors% Willard Hiltz2,500.2,500.120.00		0,110.	0,410.	200.00
Sobanik, Frank J. & Joyce N.170 Pumpkin Ground Rd., Stratford, Ct.Land - Thompson St.1,000.1,000.1,000.Spencer, Walter B.9 Chaflin Circle, Hanover, N. H.House, Garage, Shed & Land - 235 ft.Frontage - Little Squam30,528.30,528.30,528.1,465.35Splaine, Edward5 Topsfield Rd., Wenham, Mass.House, Cabin, Garage & Land - Rte. 316,980.16,980.815.04Squam Motors% Willard HiltzOffice2,500.2,500.120.00		3,890	3 890	186 72
170 Pumpkin Ground Rd., Stratford, Ct. Land - Thompson St. 1,000. 1,000. 48.00 Spencer, Walter B. 9 Chaflin Circle, Hanover, N. H. House, Garage, Shed & Land - 235 ft. Frontage - Little Squam 30,528. 30,528. 1,465.35 Splaine, Edward 5 Topsfield Rd., Wenham, Mass. House, Cabin, Garage & Land - Rte. 3 16,980. 16,980. 815.04 Squam Motors % Willard Hiltz Offlice 2,500. 2,500. 120.00		0,000.	0,000.	100.12
Land - Thompson St. 1,000. 1,000. 48.00 Spencer, Walter B. 9 Chaflin Circle, Hanover, N. H. House, Garage, Shed & Land - 235 ft. Frontage - Little Squam 30,528. 30,528. 1,465.35 Splaine, Edward 5 Topsfield Rd., Wenham, Mass. House, Cabin, Garage & Land - Rte. 3 16,980. 16,980. 815.04 Squam Motors % Willard Hiltz Offlice 2,500. 2,500. 120.00				
Spencer, Walter B.9 Chaflin Circle, Hanover, N. H.House, Garage, Shed & Land - 235 ft.Frontage - Little Squam30,528.30,528.30,528.1,465.35Splaine, Edward5 Topsfield Rd., Wenham, Mass.House, Cabin, Garage & Land - Rte. 316,980.16,980.16,980.Squam Motors% Willard HiltzOfflice2,500.2,500.120,00			1.000.	48.00
House, Garage, Shed & Land - 235 ft. Frontage - Little Squam 30,528. 30,528. 1,465.35 Splaine, Edward 5 Topsfield Rd., Wenham, Mass. House, Cabin, Garage & Land - Rte. 3 16,980. 16,980. 815.04 Squam Motors % Willard Hiltz Offlice 2,500. 2,500. 120.00	Spencer, Walter B.	,	_,	
House, Garage, Shed & Land - 235 ft. Frontage - Little Squam 30,528. 30,528. 1,465.35 Splaine, Edward 5 Topsfield Rd., Wenham, Mass. House, Cabin, Garage & Land - Rte. 3 16,980. 16,980. 815.04 Squam Motors % Willard Hiltz Offlice 2,500. 2,500. 120.00	9 Chaflin Circle, Hanover, N. H.			
Frontage - Little Squam30,528.30,528.1,465.35Splaine, Edward5Topsfield Rd., Wenham, Mass.16,980.16,980.16,980.House, Cabin, Garage & Land - Rte. 316,980.16,980.815.04Squam Motors%Willard Hiltz0fflice2,500.2,500.120.00				
5 Topsfield Rd., Wenham, Mass. House, Cabin, Garage & Land - Rte. 3 16,980. 16,980. 815.04 Squam Motors % Willard Hiltz Office 2,500. 2,500. 120.00	Frontage - Little Squam	30,528.	30,528.	1,465.35
House, Cabin, Garage & Land - Rte. 3 16,980. 16,980. 815.04 Squam Motors % Willard Hiltz 0 Office 2,500. 2,500. 120.00				
Squam Motors % Willard Hiltz Office 2,500. 2,500. 120.00				
% Willard Hiltz Office 2,500. 2,500. 120.00		16,980.	16,980.	815.04
Office 2,500. 2,500. 120.00				
2,000. 1,000. 120.00				
Stock-in-trade 1,000. 1,000. 48.00				
	Stock-In-trade	1,000.	1,000.	48.00

Owner and Description	Total Valuation	Net Assessible	Amount Tax
Stafford, George C. & Sons			
Lakeport, N. H.			
Filling Station & Land - No. Main St.	12,230.	12,230.	587.04
Gas Pumps	300.	300.	14.40
Staples, Winston W. & Shirley C. *			
Rte. 175, No. Ashland			
House, Garage & Land	7,600.	6,600.	316.80
Stevens, Philip E. & Marion B.	,	í.	
61 Berkeley St., Nashua, N. H.			
House, Sheds & Land - Leavitt Hill Rd.	37,630.	37,630.	1,806.24
Stewart, Edmond & Francis			
Trailer & Land - Washington St.	1,580.	1,580.	75.84
Stewart, Harvey, Sr. & Lucy A.			
House & Land - So. Main St.	5,990.	5,990.	287.52
Stewart, Leo			
House, Shed & Land - Cottage Place	3,000.	3,000.	144.00
Stockbridge, Mrs. John			
Lakeview Rd., E. Weymouth, Mass.			
Land - No. Ashland Rd.	410.	410.	19.68
Apt., Garage & Land - River St.	1,080.	1,080.	51. 84
Straw, John C. & Nancy *			
House, Garage & Land - Thompson St.	9,225.	8,225.	394.80
Straw, Richard & Lumina *			
House, Sheds, Barn & Land - River St.	6,260.	5,260.	252.48
Suffill, Thomas			
House, Shed & Land - So. Main St.	4,900.	4,900.	235.20
Sylvernale, Mary E.			
73 Myrtle St., Hartford, Conn.			
Cottage, Lean-to & Land Leavitt Hill	3,500.	3,500.	168.00
Tanguay, Joseph A.			
House and Land - Glove St.	1,280.	1,280.	61.44
Thompson, George			
RFD #3, Plymouth			
Camp & 282 ft. Frontage - Little Squan	n 8,640.	8,640.	414.72
Thompson, Robert M.		140	0.50
Woodlot - off Sanborn Rd.	140.	140.	6.72
Titus, Clifford			
Plymouth	150	150	7 .00
Gas Pump	150.	150.	7.20
Tokanel, John & Maria			
Lowell Rd., Windham, N. H.	2 900	2 900	159.60
House and 185 Acres - Sanborn Rd.	3,200.	3,200.	153.60
Tobey, Christine %Delia Baker			
House and Land - Thompson St.	3,040.	3.040	145.92
Towne, Donald M. & Barbara Ann	5,040.	3,040.	140.04
	3,700.	3,700.	177.60
Commercial Bldg. & Garage - Main St.	5,100.	5,100.	111.00

Owner and Description		Net Assessible	
Turmelle, Lucille & Packard, Pauline			
2 Cottages, Garage and 20 Acres			
Highland	7,980.	7,980.	383.04
Turmelle, Lester & Lucille			
Farm and 105 Acres - Thompson	20,500.	20,500.	984.00
Uhlman, Stephen D. & Gloria			
House and Land - Mill St.	5,780.	5,780.	277.44
Vachon, Anthony M. & Sandra RFD, Plymouth			
House, Shop-garage and 40 Acres			
Owl Brk. Rd.	5,960.	5,960.	286.08
Vachon, Anthony M., Sr. *	,	(
House, Garage and Land - Carr Ave.	6,010.	5,010.	240.48
Vail Realty, Inc.			
Nursinghome and Land - Main St.	16,000.	16,000.	768.00
Vaillant, Albane	4.000	4.0.00	000.00
House, Garage and Land - River St. Vaillant, Alphonse	4,960.	4,960.	238.08
RFD, Ashland			
Land - Carr Ave.	360.	360.	17.28
House, Shed, Garage and 2 1/2 Acres			
Rte. 3	3,950.	3,950.	189.60
Valliere, Margaret *			
House. Garage and Land - Depot St.	3,180.	2,180.	104.64
Veteran's Administration			
Manchester, N. H. Building, Garage, Shed & Land			
Main St.	8,740.	8,740.	419.52
Wadleigh, Arthur E. & Marion	0,140.	0,140.	110.04
New House - Rte. 175	11,000.	11,000.	528.00
Cottage and Land - River St.	4,500.	4,500.	216.00
Wallace, Harry A., Distributor			
House, Barn, Shed, Garage and Land			
Winter	2,000.	2,000.	96.00
Stock-in-trade	17,760.	17,760.	852.48
Filling Station - No. Main Computing Pump (1)	38,000.	38,000.	1 994 00
Warner, Lydia	30,000.	38,000.	1,824.00
House and Land - School St.	9,080.	9,080.	435.84
Warren, Beatrice Heirs	-,	-,	
%Harry Warren, Fairview Ave.,			
Gill, Mass.			
House and Land - Main St.	7,520.	7,520.	360.96
Washburn, Francis Estate of			
%J. Ramsey, Meredith, N. H. Building and Land - Rte 3 So.	2 000	9.000	120.00
Weden, Norman C. & Elizabeth *	2,900.	2,900.	139.20
House, Garage and Land - Winter St.	6,640.	5,640.	270.72
	0,010.	0,010.	D10.12

Owner and Description		Net Assessible	
Weisberg, Max			
House, Shed, Barn and Land			
River St.	7,450.	7,450.	357.60
Wherland, Doris			
Plymouth, N. H.			
Cottage, Garage, Shed & 60 ft.			
Frontage - Little Squam	8,160.	8,160.	391.68
White Mountain Power Co.			
Plymouth			
Electric Utility Plant	10,514.	10,514.	504.67
Wilder, Royce M. & Adine			
House and Land - Thompson St.	10,425.	10,425.	500.40
Willette, Albert H. & Gloria M.			
Mobilehome and Land - River St.	3,450.	3,450.	165.60
Willoughby, E. Pearl			
RFD #3, Plymouth			
House, Sheds, Garage and 95 Acres			
N. Ashland	7,952.	7,952.	381.70
Willoughby, Earl, Jr.			
Lot #9 - Dean Field - Hillside Ave.	460.	460.	22.08
Willey, Irvin			
N. Woodstock, N. H.			
Cottage and Land - River St.	4,500.	4,500.	216.00
Winn, Thomas D. & Ann F.			
House, Sheds, Garage and Land			F 40.00
S. Main	11,850.	11,850.	568.80
Woodland Motor Sales		0.000	00.00
Stock-in-trade	2,000.	2,000.	96.00
Worthen, Charles & Caroline			
Pratt's Store, Rte. 10, Gen. Del.,			
Croyden, N. H.		4 150	199.20
House, Garage Shed and Land - Coll	ins 4,150.	4,150.	199.20
Wright, Hermon House and Land - N. H. Rd.	1 590	1 590	75.84
	1,580.	1,580.	10.04
Yeaton, Russell J. & Mary R. *	St. 7,520.	6,520.	312.96
House, Barn, Sheds and Land - Mill Store Building and Land - Main St.	6,970.		334.56
Stock-in-trade	5,117.		245.62
Young, Emmet & Elizabeth E.	0,111.	0,111.	240.02
RFD #3, Plymouth			
House, Garage and 2 Acres - Rte. 17	5 9,930.	9,930.	476.64
Young, Homer N. and Marie D. *	0,000	0,000	
House, Shed and Land - Thompson S	St. 2,690.	2,690.	129.12
Building and Land - Main St.	8,630.	7,630.	366.24
Stock-in-trade	500.	500.	24.00
Young, Homer N. & Flanders, George			
House and Land - River St.	3,950.	2,950.	141.60

	Total	Net	Amount
Owner and Description	Valuation	Assessible	Tax
Young, Lillian M.	0.000	0.000	1/7.04
House and Land - Winter St.	3,080.	3,080.	147.84
House and Land - Main St	2,900.	2,900.	139.20
House and Land - Highland St	5,250.	5,250.	252.00
Young, Robert E. & Elizabeth	1 200	1 200	69.40
House and Land - Carr Ave.	1,300.	1,300.	62.40
Young, Robert F. & Catherine House, Garage and Land			
Winter/Main	7,290.	7,290.	349.92
Young, Gerald & Pamela	1,200.	1,200.	040.04
House and Land - Winter St.	4,500.	4,500.	216.00
House and Land 3 Acres - Winter St.	4,500. 6,96 0 .	6,960.	334.08
Zapora, Robert	0,000.	0,000.	001.00
22 Auburn Rd., Manchester, N. H.			
Cottage and 60 ft. Frontage			
Little Squam	5,980.	5,980.	287.04
Zepiela, John	0,000.	0,000.	201.01
House, Garage and Land - River St.	3,700.	3,700.	177.60
arouse, duringe and hand inver of.	5,100.	0,100.	111.00
BOATS	5		
Andrejkovics, Stephen J.			
397 Upland St., Westbury, N.Y.			
1963 MFG Runabout 15 ft.	275.	275.	13.20
Baas, John C.			
23 Rollingwood Dr., Pittsford, N. Y.,			
14534			
1962 Telcraft Runabout 16 ft.	150.	150.	7.20
Bartlett, Donald E.			
641 Main St., Laconia, N. H.			
1963 Starcraft Runabout 14 ft.	275.	275.	13.20
Bartlett, John			
P. O. Box 6, Plymouth, N. H.			
1960 Chriscraft 20 ft.	775.	775.	37.20
Bartlett, Kenneth			
Plymouth, N. H.			
1962 Century 17 ft. 5 in.	850.	850.	40.80
Batchelder, Ralph			
RFD #1, Plymouth, N.H.			
1958 Lonestar Runabout 15 ft.	150.	150.	7.20
Batchelder, William			
66 Main, Plymouth, N. H.			
1963 PennYann 19 ft.	625.	625.	30.00
Behre, Henry A.			
80 Old Farm Rd., Hamden, Ct., 06517			
1965 Starcraft Skiff 14 ft.	125.	125.	6.00

Owner and Description		Net Assessible	Amount Tax
Bilodeau, Alfred			
1960 Starcraft Runabout 14 ft.	325.	325.	15.60
Buckley, Frances M.			20100
14 Puritan Rd., N. Beverly, Mass., 019	15		
1958 Correct Craft 17 ft.	900.	900.	43.20
Buell, William E., Jr.			
14 ft. Thompson Runabout	250.	250.	12.00
Bussiere, Louis			
Brook Rd., West Boxford, Mass., 01885	5		
1957 Higgins Inboard	300.	300.	14.40
Calley, Richard			
31 Alice Ave., Manchester, N. H.			
1959 PennYann 17 ft.	175.	175.	8.40
Calley, Roger			
Rowboat	125.	125.	6.00
Chalbeck, Reynold P.			
RFD #1, Box 271a, Manchester, N. H.			
1957 Barbour 16 ft.	190.	190.	9.12
Chambers, Henry			
252 Starks Bldg., Louisville, Ky.	100	100	
15 ft. MFG Outboard	180.	180.	8.64
Cross, Russell	200		11.0/
1958 Duratech Runabout	230.	230.	11.04
Cummings, L. T.	-		
900 W. 8th St., Connersville, Ind., 4733 1963 Carver Runabout 16 ft.		950	19.00
Cutler, Eric	250.	250.	12.00
439 Gay St., Westward, Mass.			
14 ft. Starcraft	200.	200.	9.60
Dion, Lorenzo	200.	200.	0.00
1956 Pembo 17 ft.	175.	175.	8.40
Doggett, Edward N.	110.	210.	0.10
16 ft. Diston	250.	250.	12.00
Ecker, J. Leonard	2001		
1963 Starcraft Runabout 14 ft.			
(Miner's)	200.	200.	9.60
Evans, Albert			
11 Duncklee St., Newton Highlands, Ma	ass.		
17 ft. Carver	180.	180.	8.64
Farnum, Edgar A.			
Old Farm Rd., Dover, Mass.			
17 ft. Carver	200.	200.	9.60
Field, Logan S.			
6 Martin Rd., Weston, Mass.			
17 ft. Higgins	350.	350.	16.80
Folch pi, Jorshi	070	070	10.00
17 ft. Thompson (Miner's)	250.	250.	12.00

Owner and Description		Net Assessible	Amount Tax
Foley, Maurice P. 763 Union St., Manchester, N. H. 1962 PennYann Runabout 16 ft. Garon, Alan	250.	250.	12.00
18 Deerfield Rd., Wellesley Hills, Mass 1960 Lyman 17 ft. Garrick, G. K.	s. 300.	300.	14.40
Heather Lane, Wilton, Ct. 14 ft. MFG Outboard Ham, Thomas Hale	270.	270.	12.96
2961 Broxton Rd., Shaker Heights Ohio, 44120 1961 Milcoe Bogt Co 16 ft.	175.	175.	8.40
Harriman, James L. 69 Thorndike St., Concord, N. H. 1962 Lonestar Runabout	150.	150.	7.20
Heath, Huy H. 12 ft. 8 in. Telcraft Hiam, Peter	150.	150.	7.20
112 Upland St., Cambridge, Mass., 0214 1965 Boston Whaler 13 ft. Herbert, Maurice S.	10 500.	500.	24.00
53 Union St., Franklin, Mass. 14 ft. Glaston Runabout Hill, Walter W.	540.	540.	25.92
Plymouth, N. H. 1960 Carver 16 ft. Hogan, James W.	200.	200.	9.60
567 Brockton Ave., Abington, Mass. Boat Hurme, Eugenia Kirk	270.	270.	12.96
Thurlow St., Plymouth, N. H. 1962 Carver Captain Outboard 17 ft. Jarzinski, John M., Sr.	150.	150.	7.20
42 West St., Paxton, Mass., 01612 Grady White Runabout Johnson, George Blake	500.	500.	24.00
23 Indian Head Rd., Framingham, Mass., 01701 1962 Carver Runabout	200.	200.	9.60
1965 Sailboat O'Day Jordan, Clarence C. 1956 Wolverine Runabout 14 ft.	500. 325.	500. 325.	24.00 15.60
Kelly, William Thomas 1957 Crestline Runabout 14 ft. Kimball, Daniel L.	150.	150.	7.20
1950 Wolverine 16 ft.	200.	200.	9.60

Owner and Description		Net Assessible	Amount Tax
Kloss, John S.			
266 Troy del Way, Williamsville,			
N. Y., 14221	100	100	4.90
1954 PennYann Runabout Lambert, Benjamin deF.	100.	100.	4.80
120 Lowell Rd., Westford, Mass., 018	286		
1964 Starcraft Runabout 18 ft.	1,000.	1,000.	48.00
MacIntosh, James	1,000.	1,000.	40.00
Litchfield, N. H.			
14 ft. Whitehouse	100.	100.	4.80
Marzynski, Julian	100.	100.	1,00
35 Greycliff Rd., Brighton, Mass.			
1958 Yellow Jacket 15 ft.	100.	100.	4.80
Medico-Legal Research Service, Inc.			
1965 Starcraft 18 ft.	900.	900.	43.20
Minoie, Joseph			
11 Cherry St., Westward, Mass.			
1963 Carver Runabout 17 ft.	500.	500.	24.00
Monti, Dr. Victor			
50 Carrington Ave., Woonsocket, R.	I.		
18 ft. Correct craft	200.	200.	9.60
Nikander, John A.			
33 Burnside Ave., E. Hartford, Ct., ()6108		
1957 Higgins Runabout	100.	100.	4.80
Petta, Gerard M.			
RFD #1, Ashland			
1964 Starcraft Runabout 14 ft.	350.	350.	16.80
Preston, Jerome			
Preston, Moss & Co., 24 Federal St.,			
Boston 10, Mass.			
1966 Boston Whaler	1,000.	1,000.	48.00
Reichard, M. Dirk			
40 Rampart Rd., S. Norwalk, Ct.	~~~		22.10
16 ft. Carver	550.	550.	26.40
Russell, John S., Jr.			
Peter Bont Rd., Irvington, N.Y.	900	900	0.00
1966 Alcort Sailfish 14 ft.	200.	200.	9.60
Sanborn, Robert E. 8 Black Horse Terr., Winchester, Ma			
1965 Starcraft Runabout 14 ft.	.88. 275.	275.	13,20
Schreiber, James L.	410.	LIU.	10.20
220 Lowell Rd., Wellesley, Mass., 021	81		
1966 Starcraft 18 ft. 4 in.	1,000.	1,000.	48.00
1966 Starcraft 12 ft.	300.	300.	14.40
Schulz, William S.			
Box 282, Concord, N. H.			
16 ft. Bueler Runabout	250.	250.	12.00

Owner and Description		Net Assessible	
Schwartz, James			
70 Franklin Ave., Chelsea, Mass., 02152	2		
1961 Carver 16 ft.	200.	200.	9.60
Seeler, Albert O.			
170 Nehoiden Rd., Waban, Mass., 02168			
1960 Alcort sailfish 12 ft.	100.	100.	4.80
Slocum, H. B. Adm.			
3133 Conn. Ave., Washington, D.C., 2000)8		
16 ft. Carver	250.	250.	12.00
Spencer, Walter B.			
9 Claflin Circle, Hanover, N.H.			
1965 Starcraft Holiday Runabout 19 ft.	425.	425.	20.40
1965 Chestnut Hill Dingy 9 ft.	300.	300.	14.40
Stevens, Philip			
1 Berkeley St., Nashua, N. H.			
1966 PennYann Runabout 18 ft. 8 in.	1,900.	1,900.	91.20
Ullman, Joseph B.			
195 Fox Meadow Rd., Scarsdale, N.Y.			
1958 MFG Runabout 15 ft. 5 in.	100.	100.	4.80
Valliere, Lawrence A.			
6 Green St., Plymouth, N. H.			
1960 Glosspan Runabout	100.	100.	4.80
Wadleigh, Arthur E.			
RFD, Ashland			
22 ft. Homemade Cruiser	100.	100.	4.80
Walsh, William E.			
95 Union St., Everett, Mass., 02149			
17 ft. PennYann	150.	150.	7.20
Wherland, Robert E.			
3 High, Plymouth			
1965 Starcraft Runabout 18 ft.	500.	500.	24.00
White, Erskine N.			
146 Pleasant St., Arlington, Mass. 17 ft. Carver			
Whitworth, Foster P., Jr.	200.	200.	9.60
115 Cedar Hill Rd., Easton, Ct., 06612			
1966 Old Town Runabout 16 ft.	1.000	1 000	10.00
Williams, James B.	1,000.	1,000.	48.00
P. O. Box 123, Holderness			
1963 Glaston Runabout 13 ft.	500	500	04.00
Zapora, Robert F.	500.	500.	24.00
22 Auburn Rd., Manchester, N. H.			
21 ft. PennYann	200	200	0.60
	200.	200.	9.60

VITAL STATISTICS

1968	MAIDEN NAME OF MOTHER		Mary Ellen Coffin			Thelma Mary Ferrin Anita Simoneau		Margaret Jean Bilodeau Nancy Helena Dearborn		Lorita Agnes Downing Ann Marie Coutermarsh Barbara Jessie Cote Laura Jean Greone		Emily Marion Green Elizabeth Ann Soukup		Sharon Ann Prewitt Carolyn Mae Emerson
Jan. 1, 1967 to Jan. 1, 1968	NAME OF FATHER		Bernard Leo Morse			Norman Earle Lyford Cyrus Clinton Gray		Danny James Austin Richard Earl Blake		Ronald Eugene Goodwin Carlos Raymond Spaulding Villiam Matthew Brunt Raymond James Fields		Wayne Dana Verrill Milan John Smith, Jr.		Carroll James Cote Robert Herman Huckins
	NAME OF CHILD	9	Bernard Leo Morse, Jr. (Sittlborn)	37		Sara Jane Lyford Linda Jean Gray		Elizabeth Mary Austin Theresa Marie Blake		Tina Marie Goodwin Tracy Donald-Carr Spaulding Robin Odile Brunt Constance Marie Fields		Samuel Mark Verrill Milan John Smith, Jr.		Cheryl Lee Cote Jessica Ruth Huckins
	DATE	9961		1961	JAN.	13	FEB.	20 26	MAR.	1 21 31	APRIL	24 25	MAY	6 21

Births

JUNE

- Shane Wesley Page Michael Anthony Weisberg
 - James Alan Gilbert
- James Michael Greene ~ <u>~ 2 2 4</u>
 - Audrey Jean Ricker

JULY

- David Scott McCormack Pamela Jean Hatley 3 5 19 19 27 29
- Jennifer Marie Radcliffe Michael James Merrill
- Jeffrey Scott Burrows Michelle Marie Bilodeau

AUG.

Nicole Marie Guyotte Teresa Marie White 18 29

SEPT.

Brian Arthur Landroche Thomas Michael Lyford 20

OCT.

Virginia Lee Miller Donald Henry Noyes 25 23

NOV.

- Kristina Gail Shaw
- Bernard Leon Morse Brad Owen Young 21 11 22

DEC.

Sarah Jane Heath Chad Douglas Ewens 30

-

Richard William Greene Harvey Eugene Ricker Russell Albert Page Anthony Paul Weisberg Thomas Arthur Gilbert

Reginald Duncan Hatley Gordon Franklin McCormack George Ernest Radcliffe Allen Richard Merrill Steven Newell Burrows Paul Edward Bilodeau

Howard Joseph Guyotte Edmond Joseph White, Jr.

Harold Octave Landroche Ralph Henry Lyford

David Karl Miller Doanld H. Noyes

Bernard Leo Morse Gerald Roland Young Malcolm Larry Shaw

Stanley William Heath, Sr. Eric Cyril Ewens, Jr.

Sheila Marie Cunningham Donna Louise Kenneson Janice Kay Pulley Annabelle Lily Roberts Constance Jean Cyr

Elaine Gwen Newton Joanne Elaine Hickey Doris Catherine McNamara Sandra Clarice Inkeli Jean Marie Proulx Thelma Louise Lyford

Louise Ann Provost Terry JoAnn Brunt

Eleanor Theresa Tomacelli Rhoda Goud

Ruth Elizabeth Boynton Sharon Lee MacDonald

Barbara Joan McCallister Pamula Ann Naylor Mary Ellen Coffin

Lillian Marie Comeau Winnifred MacDonald

Deaths Jan. 1, 1967 to Jan. 1, 1968

ER											
NAME OF MOTHER			rouet		sgaard		y sr y		rbank tmache ard		tehell rkins
E OF			Mary Davis Ernestine Brouet		Judith Lundsgaard		Alma Evans Louisa Denny Lizzie Stevens Carline Daily		Caroline Burbank Agnes J. Gamache Nellie Maynard		Ellen King Harriett Mitchell Laura E. Perkins Mary Smith
NAM			Mary Ernes		Judith		Alma Louis: Lizzie Carlir		Caroli Agnes Nellie		Ellen Harri Laura Mary
ER							÷				9 U U
NAME OF FATHER			th aert		binson		Charles A. Sargent Curtis Howe Frank Russell John Hickey		aker Gault , Dow		Frederick LaPointe Spaulding Morrison Charles A. Eastman Asa Robinson
AE OF			Harry Smith Joseph Gilbert		Paul J. Robinson		Charles A. Sa Curtis Howe Frank Russell John Hickey		Matthew Baker Ashley C. Gault Jeremiah F. Dow		Frederick Lal Spaulding Mc Charles A. E Asa Robinson
NAI			Har Jose		Pau		Cha Curi Frai Johr		Mat Ash Jere		Frei Spa Cha Asa
ΤH			°S°		÷		ŦŦ		н́н́		±.
F BIR			n, Ma: P. Q.		ss, N.		ss, N. ss, N. N. H. Me.		^{ss,} N. N. H. d, N.		Maine ter, N. ss, N. H. N. H.
PLACE OF BIRTH			Watertown, Mass. Wolton, P. Q.		Holderness, N. H.		Holderness, N.H. Holderness, N.H. Enfield, N.H. Holton, Me.		Holderness, N. H. Laconia, N. H. Northfield, N. H.		Medway, Maine Bridgewater, N. H. Holderness, N. H. Ashland, N. H.
					Ξ						
AGE			89 81				73 60 82 71		68 29 83		81 89 79 73
							÷				nan
NAME			nith otte		inson		Sargen ve orrell ssey		l Baker Gault leffers		ite ster d Eastr inson
			Forrest G. Smith Edith G. Guyotte		oy Rob		Leslie Brown Sargen Willis C. Howe Jennie Mae Sorrell Annie H. Hussey		Matthew Basil Baker Ronald Joseph Gault Myrtie May Jeffers		George LaPointe Edna A. Webster Charles Harold Eastman Helen M. Robinson
	~		Forrest G. Smith Edith G. Guyotte		Baby Boy Robinson		Leslie Willis Jennie Annie		Matthew Basil Baker Ronald Joseph Gault Myrtie May Jeffers		George Edna A Charles Helen I
DATE	1967	JAN.	22 29	FEB.	6 E	MAR.	9 28 31	APRIL	15 26 30	МΑΥ	10 25 30 30

Jessie Kidman Not Known Katherine Powell Not Known Anns Miller Millie Gould	Matilda Stairs Emma Sargent	Mary E. Trevithie Uktown Sarah Marse Elizabeth Johnston	Alphonsene Binnette	Abbie Elliott Not Known Hattie Leathe Minnie County
William Loupes Not Known Patrick Mitchell Not Known Homer Young William Shortt	Issiah Hickey Asahel Jewell	Hannebal Pryor Wyman Allen John G. Fletcher George A. Baxter	Ezra Ruel	Frank Avery Not Known Charles Clark Frank Moore
Charlestown Vt. Brooklyn, N. Y. Roxbury, Mass. Sayveslift, Canada Erie, Penn. Warren, N. H.	5 N. B., Canada 8 Ashland, N. H.	Helsoon, England Greensboro, Vt. Plymouth, N. H. Chatham, Ont.	t Bethlehem, N. H.	Rumney, N. H. Borgonovo, Italy Waburn, Mass. Ashland, N. H.
Mable Ordway 69 Max Weisberg 82 Josephine E. Delory 76 Irving M. Libby 85 Lewis W. Shortt 54	1ssiah Hickey Carrie J. Mills 68	Thomas Pryor Burton S. Allen Fred Elbridge Fletcher Thomas Alexander Baxter 77	Mary L. Guyotte 74	Harry Avery 83 Rachel Morris 87 Dora Eva Thompson 78 Maude M. Bryant 74
24 - 2 2 - 5 2 - 1 2 - 2 2 - 2 2 2 - 2 2 2 - 2 2 2 - 2 2 2 - 2 2 2 2 - 2 2 2 2	AUG. 2 1 3 0		10 1 NOV.	29 I 24 I 29 I

JUNE

141

Marriages

Jan. 1, 1967 to Jan. 1, 1968

DATE	PLACE	NAME OF Bride and groom	AGE	Name of Person Performing Ceremony
1967	7	· · · · · · · · · · · · · · · · · · ·		
JAN.				
28	Ashland	Paul Edward Bilodeau Sandra Clarice Inkell	26 20	Rev. Thomas Savage Plymouth, N. H.
FEB.		Salura Glarice filken	20	r lymouch, N. H.
9	Ashland	Richard Cooley Croft	54 34	Rev. William Buell, Jr.
MAR.		Lorraine Ann Godville	34	Ashland, N. H.
3	Ashland	Wayne George King	30	Thomas Pryor
4	Ashland	Gladys Lucetta Sears Peter John Lacombe Joyce Lee Towle John Raymond Derosia Patricia Maye Langmaid	35 22	Ashland, N. H. Thomas Pryor
16	Moultonboro	Joyce Lee Towle John Raymond Derosia	21 22	Ashland, N. H. Kenneth C. Smith
31	Ashland	Patricia Maye Langmaid Stoven N. Burrows	21 19	Moultonboro ,N.H. Thomas Pryor
		Steven N. Burrows Doris C. McNamara	18	Ashland, N. H.
APRIL 7	Meredith	Edward 1 White In	18	Classes E. Buker Sr
	Mercurin	Edmund J. White, Jr. Terry J. Brunt	19	Clarence E. Buker, Sr. Meredith, N. H.
MAR.	be musich		10	
18	Meredith	Carroll Ingalls Ober III Gayle Cleo Henderson	18 24	Charlette H. Straw Meredith, N. H.
PRIL				
	Ashland	Glenn Lewis Thomas Carolyn Ober	22 19	Rev. William Buell, Jr. Ashland, N. H.
YAN				
27	Lincoln	Gary Charles Little Joan Doris Hair	19 19	Harry R. Flad Woodstock, N. H.
27	Ashland	John Charles Trembley Donna Lee Guyotte	23 20	Rev. Joseph Rheaume Ashland, N. H.
UNE		Donna Lee Guyorte	20	Asmanu, N. H.
24	Ashland	Thomas M. McNamara, Jr. Katherine J. Flanders	25	Rev. Joseph Rheaume
ULY		Katherine J. Flanders	21	Ashland, N. H.
3	Lincoln	David Alphonse Barney	21	Rev. William J. Shanahan
21	Dorchester	Susan Mary Rannacher Richard Melvin Young	19 20	Lincoln, N. H. Everett A. Gassett Hebron, N. H.
ΑUG.		Pearl Dorothy Comeau	18	Hebron, N. H.
12	Ashland	John Cutting Hughes	27	Rev. Joseph Rheaume
ULY		Althea Elaine Avery	25	Ashland, N. H.
1	Ashland	John Edward Genest	28	Thomas Pryor
EPT.		Shirley Anita Smith	20	Ashland, N. H.
	Ashland	Robert Ernest Tucker	23	Rev. Joseph Rheaume
2	Plymouth	Patricia Eileen Calley Ralph Harold Ingemundsen	17	Ashland, N. H. Rev. Thomas Savage
	Pittsfield	Anne Elizabeth Wadleigh	23	Plymouth, N. H. Rev. Odore J. Gendron
9	Pittsriela	Richard Douglas Baker Sylvia Ann Danis	20 21	Rev. Odore J. Gendron Pittsfield, N. H.
CT.				
28	Plymouth	Chester Julius Burrows, Jr. Patricia Ann Randlett	23 22	Frank H. Gross Plymouth, N. H.
NOV.				
3	Bristol	Edwin Harold Bonyea Sarah Jane Newton	40 33	Rev. Ethel Lee Matthews Bristol, N. H.
DEC.			00	
12	Ashland	David Alan Currier Donna Rae Gero	25 18	David A. Stoddart III
ост.		Sound had Gold	18	Ashland, N. H.
14	Plymouth	James R. Carder Betty Ann Downing	21 21	Kenneth R. Boyden Plymouth, N. H.

ASHLAND School Report 1967

Officers of Ashland School District 1967 - 1968

School Board	Term Expires
Mrs. Patricia W. Heinz,	Chairman 1969
Mr. J. Carlton Beard	1969
Mrs. Jean K. Ober	1970
Mr. James H. Rollins	1970
Mrs. Mary W. Ruell	1968
Treasurer	Thomas W. Heinz
Moderator	Helen P. Knowlton
Clerk	Joyce M. Bavis
Attendance Officer	Deane C. Bavis
Census	Mary Jordan
Bookkeeper	Clarice Holland
Principal	Jesse L. Bartlett
Principal's Secretary	Clarice Holland
Superintendent	Martin E. Heffernan
	and the Manualith N II

Office: Bixby House, Lang St., Meredith, N.H. Telephone: Meredith 279-6181 Mrs. Gertrude M. Sturviis, Secretary

Annual School District Meeting Minutes of March 15, 1967

In accordance with the School District Warrant, legally signed by the Ashland School Board and posted February 23, 1967, by Mary W. Ruell, the meeting was called to order by the Moderator, Thomas Pryor, at 2:00 p. m., on March 15, 1967, at the Ashland School Auditorium-Gymnasium, and the warrant was read. The polls were declared open.

Upon motion, duly seconded, it was voted that the polls remain open for voting on Article 1 until 8:00 p. m., and at that time, the remaining articles be acted upon.

Joyce M. Bavis was sworn in as clerk by the Moderator, and Patricia Heinz was sworn in as ballot clerk, with J. Carlton Beard being sworn in at 5:00 p. m. as ballot clerk.

The polls were declared closed at 8:00 p. m. by the Moderator, and the articles of the Warrant were taken up with the following results:

ARTICLE 2. To hear the reports of Agents, Auditors, Committees, or Officers chosen and pass any vote relating thereto.

On motion and seconded, it was voted to accept the reports of the audit of the General Fund, Treasurer, School Lunch Program and the Activities Accounts of Ashland High School that was made by the Division of Municipal Accounting of the State Tax Commission and the reports of the Agents of the District as printed in the Annual Report.

ARTICLE 3. To see if the District will vote to instruct the School Board:- to introduce sex education courses suitable for each age level, into the curriculum of the schools, - the material to be presented to be that prepared for the Joint Committee on Health Problems in Education of the National Education Association and the American Medical Association for use in such programs; to provide parents with the opportunity to attend orientation classes concerning the subject material prior to its being taught to their children; and, to permit those children whose parents object to their children attending the course to be excused from attending upon written request from the parents. (By Petition.) A discussion period was led by Dr. Bricker with interested parties voicing their opinions. The motion was made and duly seconded to vote on Article 3. A motion was made and seconded to vote on Article 3 by ballot. The Moderator appointed George Ober, Philip Guyotte, and Leonard Duguay as tellers.

Results - Ballots Cast	168
Yes - 86;	No - 82

ARTICLE 4. To see what sum of money the District will vote to raise and appropriate for the support of schools, for the payment of salaries for school district officials and agents and for the payment of the statutory obligations of the District.

Upon motion made and duly seconded, it was voted that the School Budget be taken up item by item and the results were as follows:

 18. 19. 20. 21. 22. 23. 	Insurance School Lunch Student Body Activities Sites	$\begin{array}{c} \$ 1,060.00\\ 1,125.00\\ 635.00\\ 138,840.00\\ 2,893.99\\ 2,058.59\\ 4,385.70\\ 355.00\\ 2,101.00\\ 60.00\\ 3,290.00\\ 4,650.00\\ 7,100.00\\ 1,448.00\\ 115.00\\ 5,868.00\\ 2,580.00\\ 5,718.29\\ 11,092.78\\ 973.03\\ 2,500.00\\ 4,622.50\\ 535.00\\ 5,578.00\\ 5,535.00\\ 5,578.00\\ 5,500.0$	0 0 9 9 9 6 0 0 0 0 0 0 0 0 0 0 0 0 0 0
22.	Student Body Activities	4,622.50)*)
25.	Equipment	2,468.50)*
26.	Principal of Debt	5,000.00	
27.	Interest on Debt	1,806.00	
28.	Tuition	901.00)†
29.	Union Expenses	3,579.09)†
		@010 991 40	-

\$218,331.49

*Item 4. On motion made and duly seconded, a vote was taken on salaries, instruction, for an increase of \$6,-600.00 over the proposed budget. Voice vote in doubt and a division of the floor was requested with 23 yeas and 46 no. This motion was lost. On motion, duly seconded, a vote was taken to increase the proposed budget's figure \$2,200.00 for salaries, instruction. Voice vote in doubt and a floor division requested. Results Yes 33 - No 38. The motion was voted down. Motion was made, duly seconded and so voted that the proposed budget figure of \$138,840.00 be accepted.

*Item 5. Motion was made, seconded, and so voted to increase Textbooks by \$60.20.

*Item 6. Motion was made, duly seconded, and so voted that Lib. & Audio Material be increased by \$300.00 over the proposed budget.

*Item 9. Motion made, duly seconded, and so voted to increase Other Expenses, Instruction, by \$5.00.

*Item 12. On motion, duly seconded, it was voted that Pupil Transportation be increased by \$200.00, to be used expressly for Mr. C. Jordan's bus service.

*Item 18. A motion was made, duly seconded, and so voted to increase the proposed budget of Maintenance of Plant by \$500.00.

*Item 21. Inasmuch as the Budget Committee felt the School Lunch should be discussed at the Meeting, no recommended figure was given; however, the figure recommended by the School Board was \$2,500.00. After discussion, a motion was made, seconded, and so voted to raise \$2,500.00 for the School Lunch.

*Item 22. A motion was made, seconded, and so voted that Student-Body Activities be increased \$600.00 for glass backboards.

Item 25. On motion, duly seconded, and so voted to increase Equipment by \$264.50 over the proposed budget.

[†]On motion, duly seconded, and so voted, Items 26, 27, 28, and 29 were accepted together.

Questions from the floor about charges for tuition students and answered by the School Board.

ARTICLE 5. A motion was made, duly seconded and so voted that the District authorize the School Board to make application for and to accept, on the behalf of the District, any or all grants of offers for education purposes which may now or hereafter be forthcoming from the State of New Hampshire and/or United States. ARTICLE 6. The motion was made, duly seconded and so voted that the district, pursuant to N. H. RSA 195-A:3, create an authorized regional enrollment area school planning committee consisting of three qualified voters of whom at least one shall be a member of the School Board. A motion was made, duly seconded that the schoolboard appoint one board member and submit names of interested people to the Moderator for a choice of two. The vote was unanimous.

ARTICLE 7. To transact any other business that legally may come before the meeting.

Mrs. Helen Knowlton submitted a report of the committee on the informal study of feasibility of a Coop consisting of the towns of Ashland, Holderness, and Campton. On motion, duly seconded, it was voted that her report be accepted.

Dr. G. Bricker recommended a show of appreciation to Mr. Thomas Pryor for his many years service as Moderator. Members of the School District stood, with applause, in appreciation.

Mrs. Mary Ruell led a rising vote of thanks for the Chairman of the School Board, Mr. Harold Emerson, for his three years of service.

The Moderator declared the meeting adjourned at 11:52 p. m.

ARTICLE 1. Results of balloting for candidates. Total ballots counted and approved for this meeting **337**. Total ballots cast 185.

Moderator	-	Helen Knowlton	173 votes
Clerk	-	Joyce Bavis	167 votes
Treasurer	-	Thomas Heinz	152 votes

Two School Board Members for Three Years.

Ernest B. Holt 8; John C. Hughes 25; Jean K. Ober 85; James H. Rollins 126; Nancy B. Straw 16; Ann L. Winn 50. Jean K. Ober and James H. Rollins having plurality were declared elected.

The ballots were sealed and signed by School Board Members, Clerk, and by the Moderator, as required by law.

Respectfully submitted,

Joyce M. Bavis,

Clerk

April 10, 1967

Grafton, SS

School District of Ashland

To the Inhabitants of the Ashland School District in the said Town of Ashland, in the County of Grafton, in said State, qualified to vote in District affairs:

You are hereby notified to meet at the Ashland School Auditorium-Gymnasium in said District on the 13th day of March 1968, at 2:00 p. m. in the afternoon, to act on Article 1 hereof, and you are further notified to meet at the same place on the same day at 8:00 p. m. to act on the remaining articles in this warrant:

Article I of this warrant covering the election of Moderator, Clerk, Treasurer and one member of the School Board will be acted upon at 2:00 p. m., and voting will be by official ballot and check list. The polls will remain open for this purpose from 2:00 p. m. until 8:00 p. m., if the meeting so determines.

- Article 1. To choose by ballot a Moderator, a Clerk, and a Treasurer to serve one year, and one member of the School Board to serve a term of three years.
- Article 2. To hear the reports of Agents, Auditors, Committees or Officers chosen, and pass any vote relating thereto.
- Article 3. To see what sum of money the District will vote to raise and appropriate for the support of schools, for the payment of salaries for school district officials and agents and for the payment of the statutory obligations of the District.
- Article 4. To see if the District will vote to authorize the School Board to make application for and to accept, on the behalf of the District, any or all grants of offers for educational purposes which may now or hereafter be forthcoming from the State of New Hampshire and/or United States.
- Article 5. To see if the District will vote to accept the provision of Public Law 89-10, designed to improve educational opportunities, with particular reference to children of low income families, and to

appropriate such funds as may be made available to the District under said Federal Act for such particular projects, as may be determined by the School Board. Further to authorize the School Board to make application for such funds and to expend the same for such projects as it may determine.

- Article 6. To see if the District will authorize the appointment of a School Study Committee consisting of at least three members to work with the School Board in making a study of the present school facilities, and to make recommendations for improvements and construction of new facilities at a Special School District Meeting.
- Article 7. To transact any other business that may legally come before the meeting.

Given under our hands at said Ashland this 21st day of February 1968.

PATRICIA W. HEINZ, Chairman J. CARLTON BEARD JEAN K. OBER JAMES H. ROLLINS MARY W. RUELL

Ashland School Board

A true copy of Warrant — Attest:

PATRICIA W. HEINZ, Chairman J. CARLTON BEARD JEAN K. OBER JAMES H. ROLLINS MARY W. RUELL

Ashland School Board

Ashland School Budget

1968 - 1969

Administration		Approved Budget 1967-68	School Board Budget 1968-69	Budget Committee Budget 1968-69
Salaries Contracted Services Other Expenses	\$	1,060.00 1,125.00 635.00	\$ 1,090.00 1,125.00 635.00	\$ 1,090.00 1,125.00 635.00
Instruction				
Salaries Textbooks Library & Audiovisual	1	.38,840.00 2,893.99	161,000.00 2,530.00	156,280.00 2,530.00
Material		2,058.59	2,081.00	2,081.00
Teaching Supplies		4,385.76	5,194.00	5,194.00
Contracted Services		355.00	355.00	355.00
Other Expenses		2,101.00	1,703.00	1,703.00
Attendance Services		60.00	60.00	60.00
Health Services		3,290.00	3,400.00	3,400.00
Pupil Transportation		4,650.00	4,800.00	4,800.00
Operation of Plant				
Salaries		7,100.00	7,460.00	7,210.00
Supplies		1,448.00	1,755.00	1,755.00
Contracted Services		115.00	495.00	495.00
Heat		5,868.00	6,041.50	6,041.50
Utilities		2,580.00	2,800.00	2,800.00
Maintenance of Plant		5,718.25	3,722.75	3,455.75
Fixed Charges				
Retirement & FICA Insurance		11,092.78 973.03	12,815.00 1,813.00	12,517.03 1,813.00
School Lunch Program		2,500.00	2,500.00	2,500.00
Student-Body Activities		4,622.50	4,275.75	4,003.75

Capital Outlay			
Sites Buildings Equipment	$535.00 \\ 570.00 \\ 2,468.50$	0.00 1,200.00 3,640.00	0.00 * 200.00 2,100.34
Debt Service			
Principal of Debt Interest on Debt	5,000.00 1,806.00	5,000.00 1,591.00	5,000.00 1,591.00
Outgoing Transfer Accounts			
Tuition Supervisory Union Expenses	901.00 3,579.09	440.00 3,730.46	440.00 3,730.46
	\$218,331.49	\$243,252.46	\$234,905.83
Emergency Appropriation	0.00	854.50	854.50
Total Appropriations	\$218,331.49	\$244,106.96	\$235,760.33
* \$1,000.00 Without Recomme	ndation (Bac	k Board Sup	oports)
Receipt Items			
Balance July 1, 1967 (Actual or Estimated)	\$ 4,543.24‡	\$ 504.76§	\$ 504.76
Revenue State Sources			
Sweepstakes Foundation Aid Building Aid	2,984.76 24,407.97 1,546.02	2,500.00 41,087.03 1,546.02	2,500.00 41,087.03 1,546.02
Revenue Federal Sources			
NDEA, Title III	900.00	317.86	317.86
Revenue Local Sources			
Tuition	5,300.00	2,548.00	2,548.00
Total Receipts other than Property Taxes	\$ 39,681.99	\$ 48,503.67	\$ 48,503.67
District Assessment Raised or to be Raised by Taxes	178,649.50	195,603.29	187,256.66
Total Appropriation Voted or to be Voted	\$218,331.49	\$244,106.96	\$235,760.33
	152		

‡ Unencumbered Balance July 1, 1967 as determined by Tax Commission Audit.

§ Estimated Balance July 1, 1968

Additional Revenues:

 Sweepstakes
 \$ 164.76

 Driver Education
 \$ 340.00

 Anticipated Tuition 1968-69
 \$ 1,911.00

 Holderness 3 @ \$637.
 \$ 1,911.00

 New Hampton 1 @ \$637.00
 \$ 2,548.00

NOTE: Emergency Appropriation approved by Budget Committee & State Board of Education for replacement of burner and relining fire box of the furnace in the central heating plant \$854.50.

> JOHN C. HUGHES RUTH MORRISON WILLARD G. HILTZ DONALD R. KNOWLTON JAMES E. SARGENT RAYMOND E. GREENE MARGARET P. WHITCOMB PATRICIA W. HEINZ NORMAN C. WEDEN THOMAS W. HEINZ RAYMOND L. KNOWLTON DANIEL P. PREECE KENNETH FORBES GEORGE A. OBER, Jr.

Division of Municipal Accounting

State Tax Commission

Concord, New Hampshire

SUMMARY OF FINDINGS AND RECOMMENDATIONS

July 26, 1967

The School Board Ashland School District Ashland, New Hampshire

Gentlemen:

Submitted herewith is the report of the annual examination and audit of the accounts of the Ashland School District for the fiscal year ended June 30, 1967, which was made by this Division in accordance with the vote of the District. Exhibits as hereafter listed are included as part of the report.

SCOPE OF AUDIT

Included in the examination and audit were the accounts and records of the School Board and the School District Treasurer.

FINANCIAL STATEMENT

Comparative Balance Sheets: (Exhibit A)

Comparative Balance Sheets as of June 30, 1966 and June 30, 1967, are presented in Exhibit A. As indicated therein the Net Debt decreased by \$2,639.32 during the fiscal year ended June 30, 1967.

Analysis of Change in Financial Conditions: (Exhibit B)

An analysis of the change in financial condition of the School District during the fiscal year is made in Exhibit B with the factors which caused the change indicated therein.

Comparative Statements of Appropriations and Expenditures - Estimated and Actual Revenues: (Exhibit C & D)

Comparative statements of appropriations and expenditures, estimated and actual revenues for the fiscal year ended June 30, 1967, are presented in Exhibits C and D. As indicated by the Budget Summary (Exhibit D), a net unexpended balance of appropriations of \$967.33, plus a revenue surplus of \$3,575.91, resulted in a net budget surplus of \$4,543.24.

Summary Statement of Receipts and Expenditures: (Exhibit E)

A summary statement of receipts and expenditures for the fiscal year ended June 30, 1967, made up in accordance with the uniform classification of accounts, is included in Exhibit E. Proof of the Treasurer's balance as of June 30, 1967, is indicated in Exhibit F.

Statement of Student Activity Accounts: (Exhibit H)

A statement of the Student Activity accounts is included in Exhibit H.

Statement of School Tax Account: (Exhibit I)

A statement of the School Tax account with the Town of Ashland is presented in Exhibit I. As indicated therein, as of June 30, 1967, the School District had received from the Town the total of the 1966-67 School Tax in the amount of \$156,690.55.

Statement of Bonded Debt: (Exhibit J)

A statement of the outstanding bonded indebtedness of the School District as of June 30, 1967, showing annual debt service requirements, is contained in Exhibit J.

GENERAL COMMENTS

Current Surplus:

The current surplus (excess of total assets over current liabilities) decreased by \$2,360.68, from \$6,903.92 to \$4,543.24, during the fiscal year ended June 30, 1967, as shown herewith:

	June 30, 1966	June 30, 1967
Total Assets	\$7,429.72	\$5,212.74
Current Liabilities	525.80	669.50
Current Surplus	\$6,903.92	\$4,543.24

Manifests:

Manifests should be approved and signed by the School Board before payment is made by the School District Treasurer.

Note, Bond & Coupon Register:

The Treasurer should adopt the use of the standard form of Note, Bond and Coupon Register, in accordance with the provisions of R.S.A. 33:12.

Conclusion:

The provisions of Chapter 184 of the Laws of 1955, require that summary of findings and recommendations (letter of transmittal) of this report be published in the next annual report of the School District.

We extend our thanks to the officials of the Ashland School District for their assistance during the course of the audit.

Yours very truly,

Harold G. Fowler

Director

Division of Municipal Accounting State Tax Commission

HGF:bjm

Frederick E. Laplante, Auditor

Aaron M. Parker, Accountant

Division of Municipal Accounting

State Tax Commission

Concord, New Hampshire

July 26, 1967

Certificate of Audit

This is to certify that we have examined and audited the accounts and records of the Ashland School District for the fiscal year ended June 30, 1967. In our opinion, the Exhibits included herewith reflect the true financial condition of the School District on June 30, 1967, together with the results of operations for the fiscal year ended on that date.

Respectfully submitted,

Harold G. Fowler Director Division of Municipal Accounting State Tax Commission

Frederick E. Laplante, Auditor Aaron M. Parker, Accountant

Exhibit A

ASHLAND SCHOOL DISTRICT

Comparative Balance Sheets

As of June 30, 1966 and June 30, 1967

ASSETS	June 30,	1966	June 3	ne 30, 1967				
Cash:								
General Fund	\$7,086.35		\$5,154.00					
School Lunch Fund (Co	ntra) 251.37		58.74					
	\$	7,337.72		\$ 5,212.74				
Payroll Deductions Due (Blue Cross)	92.00						
Total Assets	\$	7,429.72		\$ 5,212.74				
Net Debt	4	0,096.08		37,456.76				
Total Assets & Net	Debt \$4	7,525.80		\$42,669.50				
LIABILITIES								
Unexpended Balances of A	Appropriations:							
(Exhibit C)	\$	274.43		\$ 610.76				
School Lunch Fund (Cont	ra)	251.37		58.74				
Bonds Outstanding	4	7,000.00		42,000.00				
Total Liabilities	 \$4	7,525.80		\$42,669.50				

158

Exhibit B

ASHLAND SCHOOL DISTRICT

Analysis of Change in Financial Condition Fiscal Year Ended June 30, 1967

Net Debt - June 30, 1966

Net Debt - June 30, 1967

Decrease in Net Debt

ANALYSIS OF CHANGE

Decreases in Net Debt:	
Net Budget Surplus	\$4,543.24
Bonds Paid	5,000.00
	\$ 9,543.24
Increase in Net Debt:	
Surplus Used to Reduce Tax	6,903.92
Net Decrease	\$2,639.32

\$40,096.08

37,456.76

\$2,639.32

	DISTRICT
Exhibit C	SCH00L
	ASHLAND

Comparative Statement of Appropriations and Expenditures Fiscal Year Ended June 30, 1967

Liabilities Forwarded To 1967-68	\$ 10.00		24.60	
Balances Unex- Over- vended drafts	so			193.42
Balaı Unex- pended	\$ 130.00 108.21 56.03	231.69 263.74	$\begin{array}{c} 182.59\\ 36.61\\ 234.50\\ 965.10\end{array}$	
Expendi- tures 1966-67	\$ 780.00 906.79 538.97	127,664.75 3,136.48	2,129.85 5,094.20 150.50 1,236.55	50.00 3,243.42 4,037.50
Total Amount Available	\$ 910.00 \$ 1,015.00 605.00	127,896.44 $3,400.22$	2,312.44 5,130.81 385.00 2,226.25	50.00 3,050.00 4,040.00
Reccipts & Reim- bursements	60 -	11.44	10.35 55.80	
Appro- priations 1966-67	\$ 910.00 \$ 1,015.00 605.00	127,885.00 3,188.04	$\begin{array}{c} 2,302.09\\ 5,075.01\\ 385.00\\ 2,164.00\end{array}$	50.00 3,050.00 4,040.00
Liabilities Appro- Receipts Total Forwarded priations & Reim- Amount From 1965-66 1966-67 bursements Available	÷	212.18	62.25	
E4	Administration: Salaries Contracted Services Other Expenses	Instruction: Salaries Textbooks Library & Audiovisual	Materials Teaching Supplies Contracted Services Other Expenses	Attendance Services Health Services Pupil Transportation

		233.00					8.16										335.00							\$610.76
		28.18		106.20		277.06	1,001.70						300.00					102.79						\$2,009.35
2.50			13.16		216.87					36.00	39.83			360.59		75.00	24.26							\$2,976.68
	6,795.18	1,736.84	216.20	5,651.13	2,857.06	3,071.54			10,090.32	815.20		4,514.49	3,103.41		100.00	824.74	1,723.12		5,000.00	2,021.00		352.00	3,412.03	\$201,253.27
	7,000.00	1,750.00	110.00	5,868.00	2,580.00	2,078.00			10, 126.32	855.03		4,214.49	3,464.00		175.00	1,184.00	1,620.33		5,000.00	2,021.00		352.00	3,412.03	\$202,831.36
												2,014.49					19.85							\$2,111.93
	7,000.00	1,750.00	110.00	5,868.00	2,580.00	2,078.00			10,126.32	855.03		2,200.00	3,464.00		175.00	1,184.00	1,600.48		5,000.00	2,021.00		352.00	3,412.03	\$200,445.00
Operation of Plant:	Salaries	Supplies	Contracted Services	Heat	Utilities	Maintenance of Plant	Fixed Charges:	Employee Retirement &	F.I.C.A.	Insurance	School Lunch & Special	Milk Program	Student-Body Activities	Capital Outlay:	Sites	Buildings	Equipment	Debt Service:	Principal of Debt	Interest on Debt	Outgoing Transfer Accounts In-State:	Tuition	Supervisory Union Expenses	\$274.43

Exhibit D

ASHLAND SCHOOL DISTRICT Comparative Statement of Estimated and Actual Revenues and Budget Summary Fiscal Year Ended June 30, 1967

	Revenues			
	Estimated	Actual	Excess	Deficit
Surplus Used To Reduce School Tax	\$ 6,903.92	\$ 6,903.92	\$	
Federal Aid:				
Smith-Hughes & George-Barden Act N. D. E. A Title III N. D. E. A Title V	194.00	258.64 550.76 275.00	258.64 356.76 275.00	
State Aid:				
Foundation Aid Building Aid Driver Education Sweepstakes	26,049.21 1,173.34 5,265.98	26,049.21 1,546.02 280.00 5,701.56	372.68 280.00 435.58	
Other Sources:				
Tuition Filing Fees	4,168.00	5,755.25 10.00	1,587.25 10.00	
	\$43,754.45	\$47,330.36	\$3,575.91	
В	UDGET SU	MMARY		
Unexpended Balances of Appropriations Overdrafts of Appropria	tions	\$ 2,976.68 2,009.35		
Net Unexpended Bal of Appropriations Actual Revenues Estimated Revenues	ance	\$47,330.36 43,754.45	\$ 967.33	
Net Revenue Surplus			3,575.91	
Net Budget S	urplus			\$4,543.24

162

Exhibit E ASHLAND SCHOOL DISTRICT Classified Statement of Receipts and Expenditures Fiscal Year Ended June 30, 1967

RECEIPTS

Federal Aid:

\$	550.76 275.00		
	258.64		
am	2,014.49		
		\$ 3,098.89)
\$	26,049.21		
	1,546.02		
	280.00		
	5,701.56		
		33,576.79)
		156,690.55	;
\$	5,755.25		
	10.00		
	10.35		
	55.80		
	19.85		
	24.00		
	11.44		
		5,886.69	i
Sou	irces		\$199,252.92 7,086.35
			\$206,339.27
	*t am\$ \$	$\begin{array}{c} 275.00\\ 258.64\\ am 2,014.49\\ \hline \\ \\ \$ 26,049.21\\ 1,546.02\\ 280.00\\ 5,701.56\\ \hline \\ \\ \$ 5,755.25\\ 10.00\\ \hline \\ \\ \$ 5,755.25\\ 10.00\\ 10.35\\ 55.80\\ 19.85\\ 24.00\\ \end{array}$	$\begin{array}{cccccccccccccccccccccccccccccccccccc$

Exhibit E (Continued) ASHLAND SCHOOL DISTRICT

Classified Statement of Receipts and Expenditures Fiscal Year Ended June 30, 1967

EXPENDITURES

Administration:		
Salaries Contracted Services Other Expenses	\$ 780.00 906.79 538.97	
Instruction:		\$ 2,225.76
Salaries Textbooks Library & Audiovisual Materials Teaching Supplies Contracted Services Other Expenses	\$127,664.75 3,136.48 2,129.85 5,094.20 150.50 1,236.55	
Attendance Services Health Services Pupil Transportation		$139,412.33 \\ 50.00 \\ 3,243.42 \\ 4,037.50$
Operation of Plant:		
Salaries Supplies Contracted Services Heat Utilities	\$ 6,795.18 1,736.84 216.20 5,651.13 2,857.06	
Maintenance of Plant		17,256.41 3,071.54
Fixed Charges:		
Employee Retirement & F.I.C.A. Insurance	\$10,090.32 815.20	
School Lunch & Special Milk Program Student-Body Activities		10,905.52 4,514.49 3,103.41

Exhibit E (Continued) ASHLAND SCHOOL DISTRICT

-

Classified Statement of Receipts and Expenditures Fiscal Year Ended June 30, 1967

-			
Capital Outlay:			
Sites	\$	100.00	
Buildings		824.74	
Equipment		1,723.12	
		\$	2,647.86
Debt Services:			
Principal of Debt	\$	5,000.00	
Interest on Debt		2,021.00	
			7,021.00
Outgoing Transfer Accounts I	n-State:		
Supervisory Union Expenses	s \$	3,412.03	
Tuition		352.00	
	_		3,764.03
Gross Expenditures For	All Purpos	ses —	\$201,253.27
Less: Payroll Deductions a/c	1965-66 Ox	verpayment	s 68.00
Net Expenditures For All	l Purposes		\$201,185.27
Balance - June 30, 1967			5,154.00
Grand Total			\$206,339.27

Exhibit F

ASHLAND SCHOOL DISTRICT

Summary of Receipts, Expenditures and Proof of Balance Fiscal Year Ended June 30, 1967

Balance - July 1, 1966

Receipts During Year

Expenditures During Year

Balance - June 30, 1967

PROOF OF BALANCE

Balance in the Meredith Trust Company -Per Statement June 30, 1967 \$ 16,967.41 Less: Outstanding Checks 11,813.41 Reconciled Balance - June 30, 1967 \$5,154.00

\$206,339.27 201,185.27

\$ 7,086.35

199,252.92

\$5,154.00

Exhibit G ASHLAND SCHOOL DISTRICT

Statement of School Lunch Account and Proof of Balance Fiscal Year Ended June 30, 1967

Balance - July 1, 1966	\$	251.37
Receipts:		
Lunch Sales - Children - Adults Food Reimbursements Milk Sales District Appropriation Miscellaneous	—	,131.88
Expenditures:	\$11	,383.25
Food Labor - Adults Blue Cross Supplies, Services, Etc. Social Security Miscellaneous	\$7,073.47 3,688.10 112.00 204.90 226.21 19.83 	,324.51
Balance - June 30, 1967		\$58.74
PROOF OF BAL	ANCE	
Balance in the Meredith Trust Company Per Statement June 30, 1967	- \$	166.24
Less: Outstanding Checks		107.50
Reconciled Balance - June 30, 1967		\$58.74
167		

Exhibit H ASHLAND SCHOOL DISTRICT

Summary of Student Activity Accounts and Proof of Balance Fiscal Year Ended June 30, 1967

	Balance July 1, 1966	Receipts During Year	Expendi- tures During Year	Balance June 30, 1967
Class of 1966	\$1,355.95	\$	\$ 1,355.95	\$
Class of 1967	635.55	2,506.38	2,727.16	414.77
Class of 1968	653.20	2,120.22	2,281.87	491.55
Class of 1969	74.43	347.26	185.46	236.23
Class of 1970	84.87	87.09	80.40	91. 56
Class of 1971	55.08	61.22	28.32	87.98
Class of 1972		65.50	16.68	48.82
Athletics	182.01	1,660.91	1,483.72	359.20
Music	11.59	410.66	154.24	268.01
Elementary	(46.70)			(46.70)
Home Ec. & Rentals	(53.89)			(53.89)
School District - Shop	(120.36)			(120.36)
General Fund	14.75	3,465.07	3,439.68	40.14
Library	8.88		8.88	
Future Teachers	82.37	20.35	3.54	99.18
Student Council	535.66	561.45	451.02	646.09
Future Nurses	19.34	50.97	1.50	68.81
Driver Education	4.27		4.27	
	\$3,497.00	\$11,357.08	\$12,222.69	\$2,631.39

PROOF OF BALANCE

Balance in the Meredith Trust Company - Per Statement June 28, 1967	\$ 2,606.60	
Less: Outstanding Checks	787.11	
Balance in the Meredith Village Savings Bank -	\$ 1,819.49	
Book #27238	811.90	
Reconciled Balance - June 30, 1967		\$2,631.39

Exhibit I ASHLAND SCHOOL DISTRICT

Statement of School Tax Account Fiscal Year Ended June 30, 1967

1966-67 School Tax

Received From Town During 1966-67:

August 23, 1966 \$10,000.00 September 21, 1966 5,000.00 October 5, 1966 5,000.00 November 23, 1966 10,000.00 December 21, 1966 10,000.00 January 25, 1967 10,000.00 January 30, 1967 10,000.00 February 8, 1967 10,000.00 February 15, 1967 10,000.00 March 22, 1967 20,000.00 April 19, 1967 20,000.00 June 15, 1967 36,690.55

\$156,690.55

\$156,690.55

Exhibit J ASHLAND SCHOOL DISTRICT

Statement of Bonded Indebtedness, Showing Annual Maturities of Principal and Interest As of June 30, 1967

School Addition Bonds 4.3% \$77,000.00 February 1, 1960 February 1st

August 1st & February 1st Meredith Trust Company

Maturities - Fiscal Year Ending	Principal	Interest
June 30, 1968	\$ 5,000.00	\$1,806.00
June 30, 1969	5,000.00	1,591.00
June 30, 1970	5,000.00	1,376.00
June 30, 1971	5,000.00	1,161.00
June 30, 1972	5,000.00	946.00
June 30, 1973	5,000.00	731.00
June 30, 1974	6,000.00	516.00
June 30, 1975	6,000.00	258.00
	\$42.000.00	\$8.385.00

Amount of Issue

Payable At

Date of Original Issue

Principal Payable Date

Interest Payable Dates

Report of Superintendent of Schools

To the School Board and Citizens of Ashland:

I respectfully submit my thirteenth annual report as Superintendent of the Ashland School District.

Staff

Ashland High School opened in September of 1967 with ten new members out of a staff of 14 teachers. The replacements were as follows:

Raymond W. Becker, a graduate of California State College who taught seventh and eighth grade social studies in Corona, California, replaced Mrs. Shirley Lear as teacher of social studies in grades seven and eight. Mrs. Lear accepted a position at Kingswood Regional High School in Wolfeboro.

Thomas J. Friel, a graduate of St. Francis College in Biddeford, Maine, and who taught at St. Dominic High School in Lewiston, Maine for one year, is teaching the mathematics classes in grades nine through twelve, formerly taught by Mrs. Sylvia LaFrance as she joined her husband in Maryland.

Francis E. Hughes, a former District Sales Manager for Studebaker Automotive Sales Corporation, and who has taken courses at Fairmont State College in West Virginia, in the Vocational Teacher Preparation Program in Massachusetts and Connecticut, and a former instructor at the New London, Connecticut High School, replaced Mr. Henry Miller as Industrial Arts Instructor. Mr. Miller transferred to the staff at Inter-Lakes High School in Meredith.

Mrs. Nettie C. Kipp, a graduate of Plymouth State College and a former Business Education Teacher at Pinkerton Academy, replaced Mrs. Beverly Bailey who accepted a position at Pierce Business College in Concord, N. H.

Mrs. Janice M. Knight, a graduate of MacAlester College in Minnesota, and who has done graduate study at Plymouth State College, is teaching the biology classes that Mr. Ronald Towne taught. Mr. Towne is now a member of the State of N. H. Water Pollution Commission.

Bertram B. MacDonald, a graduate of the University of N. H., and who attended the University of Florida College of Pharmacy, is teaching the seventh grade science classes and the chemistry classes.

Mrs. Katherine K. Deachman was transferred to the English Department replacing Mr. Stanley Hall who is now the Guidance Director at Mascoma Regional High School.

Donald P. Miller, a graduate of Suffolk University and the Theology School at the University of the South Sewanee, Tennessee, is teaching the English classes in the junior high replacing Roger Heath who is now teaching on an Indian Reservation in Arizona.

Warren H. Parker, a graduate of Springfield College, replaced Mr. Leslie Childs as Physical Education Instructor and Coach of the boys' athletic teams. Mr. Childs accepted the position of Director of Athletics and Coach at Belknap College.

Mrs. Jane S. Rogers, a graduate of Plymouth State College and a former teacher at Newfound Regional High School, replaced Mrs. Betty Novak as instructor in English, grades 10 - 12. Mrs. Novak is teaching reading in Wolfeboro.

Mrs. Patricia L. Stoddart, a graduate of William Smith College, was employed to teach classes in the expanded art program as in the previous year it was conducted on an activity basis.

James R. Watson, a graduate of the University of N. H., is teaching the mathematics classes in the Junior high replacing Mr. Alan Mason who accepted a position in Massachusetts.

Mrs. Lumina M. Straw, R. N., assumed full time duties of School Nurse-Teacher as Mrs. Fisher accepted full time employment in the Plymouth Supervisory Union.

Addition and Improvements

Two sewing machines, one gas stove, one electric stove, and a refrigerator were replaced in the Home Economics Department.

The burner unit in the central heating system was replaced with an emergency appropriation.

Costs

The property tax assessment for the school year 1967-68 was \$178,649.50 which was \$21,158.95 over the previous assessment. The District received \$24,407.97 this year from the State Foundation Aid Program and \$41,087.03 is anticipated for the ensuing year. This program is based on the equalized valuation. The share of the Sweepstakes this year netted the district \$3,149.52. Building Aid on the Ober Elementary School was \$1,546.02. The cost per pupil as computed by the State Department of Education excluding transportation and Capital Outlay was as follows for the 1966-67 school year: Grades 1 - 6, \$329.97; Grades 7 - 8, \$537.54; Grades 9 - 12, \$717.44.

The state average was as follows: Elementary \$401.00, Junior High \$518.00 and High School \$589.00.

Salary Schedule

The School Board has increased the starting salary from \$4700 to \$5000 for the school year 1968-69. The annual increment is \$200 and the maximum is \$6800 after nine years.

This schedule is still below the majority of the Districts in the State as it appears the average will be \$5400 for next year.

Area School Study

An Area School Study Committee was authorized at the last Annual School District Meeting. The committee consisting of Dr. Mary Bilheimer, Ronald Abear and J. Carlton Beard was appointed, and this committee met with committees from Campton, Holderness, Plymouth, Rumney, Warren, Wentworth and Thornton to study the question of Secondary Education. The committees from Campton, Holderness and Plymouth voted to have an Area High School with Plymouth as the receiving district. The districts voted in favor and the State Board of Education approved the proposal. Later the School Districts of Rumney and Wentworth decided to join the Area School Program and approval was given by the State Board.

At the present time Ashland High School is classified as an approved high school where the majority in the state are classified as approved comprehensive because of the overall program and facilities.

Ashland School District has a space problem, as at the present time, the stage in the auditorium is being used as a study hall with physical education classes being conducted on the gym floor. The storage area in the basement of the Ober Elementary School was used for a classroom for a while in the fall, but this did not prove to be satisfactory due to heat and ventilation. Space is being used at the Episcopal Parish House for the classes in art.

The School Board has inserted an article in the warrant to see if the voters will appoint a committee to make a study of the facilities and to make a proposal as to the construction of added space.

Conclusion

The School Board is responsible for the continued improvement of education for all children. Good leadership, planning and organization is necessary if we are to meet the new challenges in our schools today, and the Ashland Board is to be congratulated for the way in which they meet their obligation.

I wish to take this opportunity to express my appreciation to the teaching staff for their devotion to their duties, to the Lunch Program workers, the Custodians, Town Officials, Highway, Fire and Police Departments for their cooperation and help.

Also the Public Library staff is to be complimented for their part in helping in the overall education of the children.

MARTIN E. HEFFERNAN

Superintendent of Schools

.

SUPERVISORY UNION #2 BUDGET

The Supervisory Union Budget for the 1968-69 school year is prorated among the three districts on the basis of the 1966-67 average daily membership and the 1966 equalized valuation as follows:

District	Percentage	Salary	& Travel Office Exp.
		Supt's	Sec. Salary
ASHLAND	17.98%	\$ 2,022.75	\$1,707.71
INTER-LAKES	69.22%	7,787.25	6,574.30
HOLDERNESS	12.80%	1,440.00	1,215.71
	100.00%	\$11,250.00	\$9,497.72

The Superintendent's salary for 1967-68 is \$12,750.00. The Supervisory Union's Share is \$10,250.00 and the balance of \$2,500.00 is paid by the State Department of Education.

Apportionment of Supervisory Union No. 2 Budget

1968 - 1969

1966-67 Average	Daily Mem	bership
Ashland	394.3	26.26
Inter-Lakes	957.3	63.74
Holderness	150.1	10.00
Totals	1,501.7	100.00

J	1966	Equalized	Valuation	
Ashland			\$ 7,123,183.00	9.70
Inter-Lakes			54,928,891.00	74.71
Center Harbo	r 7	,559,440.00		
Meredith	36,	,559,554.00		
Sandwich	10	,809,897.00		
Holderness			11,457,410.00	15.59
		Totals	\$73,509,484.00	100.00

	Distric	cts' Shares
Ashland	I-L	Holderness
13.13	31.87	5.00
4.85	37.35	7.80
17.98	69.22	12.80 equal 100.00

Principal's Annual Report

The following is the principal's annual report for the school year 1967-1968. It is hoped that the following information will be informative and helpful.

ELEMENTARY SCHOOL REPORT

No change in the time schedule was made this year as the present schedule has proven very satisfactory.

The new mathematics program is working well, as is the remedial reading program. As in past years our emphasis is on the reading program.

The pupil load is becoming a factor not only in the high school but in the elementary school as well. There will be grades in the elementary school next year that will contain from thirty-eight to forty pupils. One of the things that is needed in the elementary school is a "teachers aid" to help ease the pupil load.

It is with regret that we hear that Mrs. Estella Boyd is terminating her teaching at Ashland with the end of the school year. Mrs. Boyd has done an excellent job in her department and our concern now is, can she be replaced next fall in the face of the present teacher shortage? With fifty unfilled positions in the schools of New Hampshire now open, and with some one hundred fifty position openings in September being declared at this early date, the supply of teachers is critical and no position can be guaranteed to be filled in September 1968.

HIGH SCHOOL REPORT

Ashland High School started the school year with the same basic time schedule as last year. Ten new and five previous teachers made up this year's teaching staff.

A part time art course was added to the present class schedule. This course is offered three or four times a day at the Episcopal Parish House and is taught by Mrs. David Stoddart. It was necessary to schedule the Art course at the Episcopal Parish House as no room was available at the school.

Ashland High School is in dire need of additional space for classroom work if it is to continue to function as a high school of good standing in the state.

The following additions should be made to the present course of studies at the high school. An additional Science course should be added for the "B" track program at both Grade 10 and Grade 11. Another mathematics offering should be added to the "B" track program at the Grade 10 and Grade 11 level. Another social studies should be added to the "B" track at the Grade 11 level. Lack of adequate room makes these additions impossible. At present we are holding eight periods of science in a seven period schedule. One of these classes cannot be held in the science room due to the lack of space.

Study halls are held in the Gym on the stage, three times a day. In some cases physical education classes are going on in the Gym the same time that a study hall is on the stage. This additional noise along with poor lights, seats, and inadequate heat and ventilation all adds up to a poor learning situation for the students.

Ashland must now make a choice of either sending the school out of town or providing necessary space to operate so as to give the children of Ashland an opportunity to obtain the basic education the world requires.

I wish to take this opportunity to thank Mr. Martin E. Heffernan, the School Board, the faculty, the students and their parents for their cooperation through the school year.

Respectfully submitted,

JESSE L. BARTLETT

Principal

Ashland School District 1968-1969 School Calendar

September 3, 1968	Teachers' Meetings
September 4, 1968	Schools Open
October 18, 1968	Teachers' Convention. Schools Closed.
November 11, 1968	Veteran's Day. Schools Closed.
November 27, 1968	Thanksgiving Recess. Schools Close 3 P.M.
December 20, 1968	Christmas Recess. Schools Close 3 P.M.
January 6, 1969	Schools Reopen
February 21, 1969	Winter Recess. Schools Close 3 P.M.
March 3, 1969	Schools Reopen
April 25, 1969	Spring Recess. Schools Close 3 P.M.
May 5, 1969	Schools Reopen
May 30, 1969	Memorial Day. Schools Closed
June 20, 1969	Summer Vacation. Schools Close 3 P.M.

This calendar allows for 183 school days. If more than three days are lost because of bad weather or other emergencies schools will remain open beyond the above date.

School Enrollment — September 1967

Ashland High School

12															•				•	•																			3	1
11																																	,						2	2
10																																							3	3
9																																							3	4
8															•																								3	3
7																																							3	4
	11 10 9 8	11 10 9 8	11 . 10 . 9 . 8 .	11 10 9 8	11 10 9 8	11 10 9 8	11 10 9 8	11 10 9 8	11 10 9 8	11	11	11	11	11	11	11	11	11	11	11	11	11	11	11	11	11	11	11	11	11	11	11	11	11	11	11	11	11	11	$\begin{array}{cccccccccccccccccccccccccccccccccccc$

Ashland Elementary Schools

Grade	6	•		•	•	•		•	•	 		•	•	•	•	•	•	•	•	•	 •					 	3	1
	5		•							 										•						 	2	8
	4						•			 											 						3	3
	3								•	 											 						3	8
	2									 											 					 	3	9
	1																				 						4	2

TUITION PUPILS — FALL TERM 1967

District of Residence:

High School

Bridgewater	1*
Holderness	7
New Hampton	1
* Personal	

Census Report Summaries

	Total	Local In
September	0 - 18	Schools
1967	619	402
1966	608	389
1965	607	402
1964	577	385
1963	580	389
1962	558	363

Ages As of September 1, 1967

Less	than	1	year	36
		1	year	30
		2	years	34
		3	years	31
		4	years	24
		5	years	37
				192

Enrollments

September	Elementary	High
1967	211	187
1966	215	186
1965	219	203
1964	208	190
1963	211	204
1962	214	194

Ashland Teaching Staff - 1967-1968

High School									
NAME AND DEGREE EXP.	1967-68								
YRS.	SALARY ASSIGNMENT								
Jesse L. Bartlett, B. Ed. 21	\$8,100 Principal - Grades 1-12								
Raymond W. Becker, B.A. $1/2$	\$4,900 Social Studies (Civics)								
Mrs. Alida W. Buckland, B.S. 4	\$5,400 Home Economics								
Robert J. Campbell, M.Ed. 15	\$6,300 Foreign Language								
Mrs. Katherine Deachman, B.A. 8	\$5,400 English - Librarian								
Thomas J. Friel, B.A. 1	\$4,900 Mathematics								
Francis E. Hughes $1/2$	\$5,500 Industrial Arts								
Mrs. Nettie C. Kipp, B.Ed. 1/2	\$4,800 Business Education								
Mrs. Janice M. Knight, B.A.	\$4,900 Science								
Mrs. Helen P. Knowlton, B.Ed. 13	\$6,200* Social Studies								
Bertram B. MacDonald, B.A.	\$5,000 Science								
Donald P. Miller, B.A.	\$5,000 English								
Warren H. Parker, B.S.	\$4,700 [†] Boys' Phy. Ed. & Coach								
Mrs. Jane E. Rogers, B.Ed. 1/2	\$4,900 English								
James R. Watson, B.A.	\$5,200§ Mathematics								
Plus Co-Curricula Activit	ies (*525) (†100) (§200)								
	0.1.1								

Elementary Schools

Mrs. Estella H. Boyd, M.Ed.	15	\$5,800	Remedial - Special Help
Mrs. Myrtle B. Craig, *Dip.	32	\$5,600	Grade 5
Mrs. Dorothy C. Guyotte, B.Ed.	13	\$5,900	Grade 3
Mrs. Dorothy H. Morton, *Dip.	35	\$6,000	Grade 1
Mrs. Mary E. Neilsen, Dip.	20	\$5,850	Grades 1-2
Mrs. Phyllis R. Smith, *Dip.	39	\$6,100*	Grade 6, Assist. Principal
Mrs. Thelma W. Spohrer, Dip. 13	31/2	\$5,900	Grade 4
Mrs. Eleanor S. Wolf, B.A.	9	\$5,700	Grade 2
* Life Certificate			

Music Supervisor (Part-Time)

Eugene L. Langdoc, B.M.Ed. 4 \$3,640 Band, Glee Club

School Physician Brian L. Johnson, M.D.

School Nurse-Teacher Lumina M. Straw, R.N.

George H. Brunt	<i>Custodians</i> Bernard F. Sanborn	Ronald Boynton
Edith E. Waltermire	School Lunch Doris A. Duclos	Flora L. Kelly

Transportation Clarence Jordan Mary Jordan

Ashland High School Graduates - June 1967

Beverley Edythe Andrews Lester Walter Boynton Pearl D. Comeau Karen Judy Doggett Lloyd George Green Harriet Marie Jordan Francis D. McNamara Carroll I. Ober, III William Floyd Valliere *Gerald Raymond Bergeron *Patricia Eileen Calley Kevin Floyd Danforth *Timothy Walter Drew *Vera Jane Holman Arlene Jane Knapp Frank H. Merrill Earlene R. St. Arnauld *Patricia Mae Wood

* National Honor Society Members

CLASS MOTTO

"The Door To Happiness Opens Outward"

CLASS COLORS Maroon and White CLASS FLOWER White Rose

CLASS MARSHALS

James Brunt

Dianne Cummings

RED NETWORK

In Case of Fire Dial 968-7711

- 1. Report kind of fire
- 2. Report location of fire
- 3. Give your name and telephone number to the Fire Department Operator who answers your call.

SPEAK SLOWLY AND DISTINCTLY

To Call First Aid Squad

Dial 968-7711

If no answer, Dial 968-4432

When ringing a fire alarm box — be sure to stay at box location to direct Fire Department to fire location.

Signal 12 at one minute intervals blown three times indicates water to be shut off within 30 minutes.

Signal 2 at one minute intervals blown three times indicates water is back on again.

No School Signal — 23 sounded at 7:15 A.M.

School in sessions Afternoon - 32 sounded at 11:30 A.M.

"No School" announcements will be made from radio stations WLNH and WEMJ, Laconia and WPNH, Plymouth between 7:00 & 7:30 A. M.

Fire Chief

968-3962

Assistant Chief

968-7717

